



MEMO TO HISTORIC PRESERVATION COMMISSION

HEARING DATE: JANUARY 20, 2021 Continued from: December 16, 2020

Record No.: Project Address: Zoning:	2020-009614DES 2868 Mission Street (Mission Cultural Center) NCT MISSION STREET NEIGHBORHOOD COMMERCIAL TRANSIT 45-X,80-B Height and Bulk District
Block/Lot:	6516/007
Project Sponsor:	Planning Department
	49 South Van Ness Avenue, Suite 1400
	San Francisco, CA 94103
Property Owner:	City and County of San Francisco - SF Arts Commission
	25 Van Ness Avenue, Suite 400
	San Francisco, CA 94102
Staff Contact:	moses corrette 628-652-7356
	moses.corrette@sfgov.org

Recommendation: Recommend Initiation of Landmark Designation

Background

This item is a request for Recommendation of Initiation of Landmark Designation of the Mission Cultural Center (2868 Mission Street), and was duly noticed for the regularly scheduled Historic Preservation Commission ("HPC") hearing of December 16, 2020. At that hearing, this item was continued until the January 20, 2021 HPC hearing, to address some technical errors in the report.

Current Proposal

Provided in this packet is a revised draft Designating Ordinance, edits including the Character-Defining Features and signed as to form by a representative of the City Attorney's Office.

Required Commission Action

In order for this to proceed, the Commission must recommend Initiation of Landmark Designation.

Basis for Recommendation

The Department recommends that the Historic Preservation Commission initiate the landmark designation process of the **Mission Cultural Center** at 2868 Mission Street as it is individually eligible for association with the social and ethnic history of the Mission District as a predominately Latino enclave, along with the development of Latino arts in San Francisco in association with California's Latino cultural center movement of the 1970s.

ATTACHMENTS

Revised Draft Resolution Initiating Landmark Designation Exhibit A – Staff Report dated December 16, 2020



ORDINANCE NO.

1	[Planning Code	- Landmark Designation - 2868 Mission Street]
2		
3	Ordinance am	ending the Planning Code to designate 2868 Mission Street, Assessor's
4	Block No. 651	6, Lot No. 007 (a.k.a. Mission Cultural Center), as a Landmark under
5	Article 10 of th	e Planning Code; affirming the Planning Department's determination
6	under the California Environmental Quality Act; and making public necessity,	
7	convenience, and welfare findings under Planning Code, Section 302, and findings of	
8	consistency with the General Plan and the eight priority policies of Planning Code,	
9	Section 101.1.	
10	NOTE:	Unchanged Code text and uncodified text are in plain Arial font.
11		Additions to Codes are in <u>single-underline italics Times New Roman font</u> . Deletions to Codes are in <i>strikethrough italics Times New Roman font</i> .
12		Board amendment additions are in <u>double-underlined Arial font</u> . Board amendment deletions are in strikethrough Arial font.
13		Asterisks (* * * *) indicate the omission of unchanged Code subsections or parts of tables.
14		
15	Be it ordained b	by the People of the City and County of San Francisco:
16	Section	1. Findings.
17	(a) CEC	A and Land Use Findings.
18	(1) The Planning Department has determined that the Planning Code
19	amendment pro	posed in this ordinance is subject to a Categorical Exemption from the
20	California Envir	onmental Quality Act (California Public Resources Code Sections 21000 et
21	seq., CEQA) pu	rsuant to Section 15308 of California Code of Regulations, Title 14, Sections
22	15000 et seq., t	he Guidelines for implementation of the statute for actions by regulatory
23	agencies for pro	otection of the environment (in this case, landmark designation). Said
24	determination is	s on file with the Clerk of the Board of Supervisors in File No.
25	and is incorpora	ated herein by reference. The Board of Supervisors affirms this determination.

1	(2) Pursuant to Planning Code Section 302, the Board of Supervisors finds that
2	the proposed landmark designation of 2868 Mission Street, Assessor's Block No. 6516, Lot
3	No. 007 (a.k.a. Mission Cultural Center), will serve the public necessity, convenience, and
4	welfare for the reasons set forth in Historic Preservation Commission Resolution No.
5	, recommending approval of the proposed designation, which is incorporated
6	herein by reference.
7	(3) The Board of Supervisors finds that the proposed landmark designation of
8	2868 Mission Street is consistent with the General Plan and with Planning Code Section
9	101.1(b) for the reasons set forth in Historic Preservation Commission Resolution No.
10	
11	(b) General Findings.
12	(1) Pursuant to Charter Section 4.135, the Historic Preservation Commission
13	has authority "to recommend approval, disapproval, or modification of landmark designations
14	and historic district designations under the Planning Code to the Board of Supervisors."
15	(2) The Landmark Designation Fact Sheet was prepared by Planning
16	Department Preservation staff. All preparers meet the Secretary of the Interior's Professional
17	Qualification Standards for historic preservation program staff, as set forth in Code of Federal
18	Regulations Title 36, Part 61, Appendix A. The report was reviewed for accuracy and
19	conformance with the purposes and standards of Article 10 of the Planning Code.
20	(3) The Historic Preservation Commission, at its regular meeting of,
21	reviewed Planning Department staff's analysis of the historical significance of 2868 Mission
22	Street pursuant to Article 10 as part of the Landmark Designation Fact Sheet dated
23	(4) On, after holding a public hearing on the proposed initiation, the
24	Historic Preservation Commission initiated of the proposed landmark designation of 2868
25	

Mission Street by Resolution No. _____. Said resolution is on file with the Clerk of the
 Board in File No. _____.

3 (5) On _____, after holding a public hearing on the proposed designation and having considered the specialized analyses prepared by Planning Department staff and 4 the Landmark Designation Fact Sheet, the Historic Preservation Commission recommended 5 6 designation of 2868 Mission Street as a landmark under Article 10 of the Planning Code by 7 Resolution No. . Said resolution is on file with the Clerk of the Board in File No. 8 9 (6) The Board of Supervisors hereby finds that 2868 Mission Street has a special character and special historical, architectural, and aesthetic interest and value, and 10 that its designation as a Landmark will further the purposes of and conform to the standards 11 12 set forth in Article 10 of the Planning Code. In doing so, the Board hereby incorporates by 13 reference the findings of the Landmark Designation Fact Sheet. 14 15 Section 2. Designation. Pursuant to Section 1004 of the Planning Code, 2868 Mission Street, Assessor's Block 16 17 No. 6516 Lot No. 007 (a.k.a. Mission Cultural Center) is hereby designated as a San 18 Francisco Landmark under Article 10 of the Planning Code. Appendix A to Article 10 of the Planning Code is hereby amended to include this property. 19 20 21 Section 3. Required Data. (a) The description, location, and boundary of the Landmark site consists of the City 22 23 parcel located at 2868 Mission Street, Assessor's Block No. 6516, Lot No. 007 (a.k.a. Mission 24 Cultural Center) in San Francisco's Mission District. 25

Historic Preservation Commission BOARD OF SUPERVISORS

1 (b) The characteristics of the Landmark that justify its designation are described and 2 shown in the Landmark Designation Fact Sheet and other supporting materials contained in Planning Department Record Case No. _____. In brief, 2868 Mission Street is eligible for 3 local designation as it is associated with events that have made a significant contribution to 4 5 the broad patterns of San Francisco history. Specifically, designation of 2868 Mission Street is 6 proper given its association with Latino history and culture in San Francisco, specifically, as 7 Mission Cultural Center, the foremost art and cultural center for Latinos in San Francisco. The 8 Mission Cultural Center is significant for its association with the social and ethnic history of the 9 Mission District as a predominately Latino enclave, along with the development of Latino arts 10 in San Francisco in association with California's Latino cultural center movement of the 1970s.

(c) The particular features that shall be preserved, or replaced in-kind as determined
necessary, are those generally shown in photographs and described in the Landmark
Designation Fact Sheet, which can be found in Planning Department Record Case
No._____, and which are incorporated in this designation by reference as though fully set
forth. Specifically, the following exterior features shall be preserved or replaced in kind: All
exterior elevations, form, massing, structure, rooflines, architectural ornament, and materials
of 2868 Mission Street identified as:

18 (1) The reinforced concrete shell of the building, however, mechanical
19 equipment and enclosures where not visible from the public right-of-way are excluded from
20 Article 10 permit procedures;

- 21
- 22

(2) Mural on the upper façade on Mission Street "Spirit of the Arts";

(3) Transparent storefront;

(4) Spatial relationships of three major interior spaces, being the Theater
 (first floor, approximately 2,162 square feet), Gallery (second floor, approximately 3,231

1	square feet), and Studio "D" together with Mission Gráfica Printmaking Studio (third floor and
2	partial mezzanine, approximately 2,171 square feet).
3	
4	Section 4. Effective Date.
5	This ordinance shall become effective 30 days after enactment. Enactment occurs
6	when the Mayor signs the ordinance, the Mayor returns the ordinance unsigned or does not
7	sign the ordinance within ten days of receiving it, or the Board of Supervisors overrides the
8	Mayor's veto of the ordinance.
9	
10	APPROVED AS TO FORM:
11	DENNIS J. HERRERA, City Attorney
12	By: /s/
13	ANDREA RUIZ-ESQUIDE Deputy City Attorney
14	n:\legana\as2021\1800206\01505998.docx
15	
16	
17	
18	
19	
20	
21	
22	
23	
24	
25	



49 South Van Ness Avenue, Suite 1400 San Francisco, CA 94103 628.652.7600 www.sfplanning.org

LANDMARK DESIGNATION INITIATION EXECUTIVE SUMMARY

HEARING DATE: DECEMBER 16, 2020

Record No.: Project Address: Zoning:	2020-009614DES 2868 Mission Street (Mission Cultural Center) NCT MISSION STREET NEIGHBORHOOD COMMERCIAL TRANSIT
2011116.	45-X,80-B Height and Bulk District
Block/Lot:	6516/007
Project Sponsor:	Planning Department
	49 South Van Ness Avenue, Suite 1400
	San Francisco, CA 94103
Property Owner:	City and County of San Francisco - SF Arts Commission
	25 Van Ness Avenue, Suite 400
	San Francisco, CA 94102
Staff Contact:	Moses Corrette 628-652-7356
	moses.corrette@sfgov.org
Recommendation:	Recommend Initiation of Landmark Designation

Property Description

The following description of the subject property and surroundings is paraphrased from the draft National Register nomination¹ prepared by Jonathan Lammers and Desiree Aranda on behalf of San Francisco Heritage:

Mission Cultural Center (later Mission Cultural Center for Latino Arts) is located in the Mission District, a large and diverse neighborhood in the east-central portion of San Francisco. The primary façade faces Mission Street, which acts as the spine of a busy commercial, mixed use, and pedestrian corridor. Nearby buildings are one- to three-stories in height, and most were built during the late nineteenth or early twentieth century. Surrounding businesses include restaurants, bakeries, coffee shops, *tienditas* (small shops), and retail stores that cater to a largely, although not exclusively, Latino clientele. The MCC

¹ Jonathan Lammers and Desiree Aranda, on behalf of SF Heritage, *Draft National Register Nomination for Mission Cultural Center (2868 Mission Street), San Francisco, California*, October 2016; Revised January 2017, July 2020, August 2020.

is adjacent to the Calle 24 (*veinticuatro*) Latino Cultural District, a special use zoning district designated by the San Francisco Board of Supervisors in 2017. The district has as its axis the commercial corridor running along lower 24th Street from approximately Mission Street west to Potrero Avenue.

The building was constructed in 1947 as a furniture store and converted into the Mission Cultural Center (MCC) in 1977. The building is a predominately two- and three-story, reinforced concrete building with a partial fourth floor. It is L-shaped in plan and has a flat roof with skylights. The primary façade faces Mission Street while the larger rear (west) façade faces Osage Alley. The building is predominately clad with concrete and stucco. The upper portion of the primary and east façades features a large and significant mural depicting Latino cultural themes.

The primary (Mission Street) façade is clad with smooth stucco at the base and a grid of scored stucco above. The Mission Street façade features three structural bays at the ground floor. The building's fenestration of fixed, plate glass aluminum-sash windows in a grid pattern is concentrated at the center of the ground floor, crowned with a neon marquee reading "Mission Cultural Center." The window system is fronted by metal seismic bracing in an M-shape and flanked by the two primary entrances to the building. These entrances consist of fully glazed aluminum double doors with transoms located in angled vestibules. Each of these entrances is flanked by another set of flush metal double doors featuring an image of a young Aztec jaguar. This logo was designed by Alfonso Maciel, the first director of the center's Mission Street sidewalk features bands of purple and pink tile accents that continue for blocks in either direction.

The ground floor is crowned with a marquee consisting of metal framework supporting red-painted aluminum letters with neon lighting which spell "Mission Cultural Center." The top of the marquee includes spotlights to illuminate the mural above. The mural, *Spirit of the Arts*, is the building's most significant exterior character-defining feature. Painted in 1982 by Carlos Loarca, Manuel Villamor and Betsie Miller-Kusz, the mural covers the entire upper Mission Street façade and partially wraps the secondary (east) façade. It features Central American motifs blended with allegorical images of activities that are typical within the MCC, such as dancing and playing drums. The dancers also include skeletons in homage to Día de los Muertos (Day of the Dead).

The rear wing of the building fronts Osage Alley. On the south façade the rear wing is clad with board-formed concrete painted with a large mural by an artist, or artists, unknown. This façade is unfenestrated. The west façade of the rear wing is clad with smooth stucco. It includes three multilight industrial steel sash windows at the south end, with two smaller window openings below screened by security bars. At the north end is a freight entrance fronted by a roll-up metal door. Above are four window openings, including multi-light steel sash windows, and sliding aluminum windows. The north façade of the rear wing in unfenestrated and clad with board-formed concrete.

The interior of the building contains four floors. The first floor contains a theater, lobby with small space for box office, office of building manager, storage areas, and freight elevator. A mural covers part of the walls adjacent to and above the box office. The main entrance to the theater, which is also surround by a mural, is located at the south end of the lobby. The 150-person theater features stadium seating with portable chairs, and concrete flooring. The stage has masonite surfacing, and various lighting and



audio-visual equipment are suspended from the ceiling. Two dressing rooms and one restroom with a shower are located backstage. Performances, workshops, and events are held in the theater and in the lobby on the first floor.

The second floor houses the center's administrative offices, two art galleries, a reception area, and a café. The Galería Museo is located at the center of the second floor and is accessed by metal stairs from the lobby. Adjacent and east of the gallery is Café de la Muerte, a reception area. The Inty-Raymi Gallery is located immediately adjacent to the café. The third floor of the center contains six studios where classes and workshops are held. At the far northwest corner of the third floor is the textile studio. It includes silkscreen equipment, worktables, and storage areas for dyes. The small fourth floor runs along the west end of the building facing Osage Alley. It is used primarily by the Mission Gráfica Studio. The main part of the studio is located in the southwest corner. A small lobby separates the Mission Gráfica Studio from the Printing Room. Immediately east of the lobby is a photography dark room. North of the lobby is the Printing Room at the northwest corner of the fourth floor.

Significant interior and exterior alterations were made during a major renovation from 1984 to 1987, during which the MCC operated from temporary quarters several blocks away on Harrison Street. More modest modifications were made to the building in 1992 and 2015. The building is in good condition and retains all aspects of integrity.

Project Description

The case before the Historic Preservation Commission is the consideration of the initiation of landmark designation of 2868 Mission Street (Mission Cultural Center) as a San Francisco landmark under Article 10 of the Planning Code, Section 1004.1.

Jonathan Lammers and Desiree Aranda on behalf of San Francisco Heritage, prepared the National Register nomination for the Mission Cultural Center located at 2868 Mission Street. The State Historical Resources Commission (SHRC) heard the nomination on the regular agenda of their November 6, 2020 hearing and voted to recommended to the State Historic Preservation Officer to forward the nomination to the Keeper of National Register for consideration of listing in the National Register.

Compliance With Planning Code

The case before the Historic Preservation Commission is the consideration of the initiation of landmark designation of 2868 Mission Street (Mission Cultural Center) as a San Francisco landmark under Article 10 of the Planning Code, Section 1004.1.

If the HPC decides to initiate designation of the subject property as an Article 10 landmark at its December 16, 2020 hearing, the item will again be considered by the Commission at a future hearing. During this subsequent hearing, the Commission will decide whether to forward the item to the Board of Supervisors with a recommendation supportive of designation. The nomination would then be considered at a future Board of Supervisors hearing for formal Article 10 landmark designation.



Article 10 of the Planning Code.

The executive summary and analysis under review was prepared by Department preservation staff, who meet the Secretary of the Interior's professional qualifications. The history and significance of the property is explained in detail in the attached National Register nomination prepared on behalf of SF Heritage by Desiree Aranda and Jonathan Lammers (both formerly SF Planning Department), who also meet the Secretary of the Interior's professional qualifications. The Department has determined that the subject property meets the requirements for eligibility as an individual landmark pursuant to Article 10 of the Planning Code. The justification for its inclusion is explained briefly in this Executive Summary and in the attached draft National Register nomination.

Significance: The Mission Cultural Center is eligible for listing in the National Register under Criterion A at the local level of significance in the areas of Social History, Art, Performing Arts, and Ethnic Heritage: Hispanic for its association with the social and ethnic history of the Mission District as a predominately Latino enclave, along with the development of Latino arts in San Francisco in association with California's Latino cultural center movement of the 1970s. The building meets the *Latinos In Twentieth Century California* Multiple Property Submission registration requirements for Cultural Centers in association with the historic context Making a Life: Latinos in the Arts.²

The 1977 to 1984 period of significance begins with the year the cultural center opened. The end date reflects two critical events in the cultural center's history. In 1984, the San Francisco Arts Commission transferred all programming responsibilities to the centers and moved staff from the civil service to nonprofit payroll. That same year, extensive interior renovations began, and the center was forced to relocate to temporary quarters. For its exceptional importance as the foremost art and cultural center for Latinos in San Francisco, Mission Cultural Center has the exceptional significance to satisfy Criteria Consideration G: Properties That Have Achieved Significance Within the Past Fifty Years. According to the nomination, the building is in good condition and retains all aspects of integrity.

Underrepresented Landmark Types The proposed landmark designation addresses one of the three previously identified underrepresented landmark types, which are: Underrepresented racial, ethnic, and social groups; Properties located in geographically underrepresented areas; Underrepresented property types.

Integrity: The Mission Cultural Center maintains a high level of integrity.³

Character-Defining Features: Exterior and potentially interior character-defining features are still being finalized.

Boundaries of the Landmark: The proposed Landmark site encompasses all of Assessor's Parcel Block No. 6516, Lot No. 007.

General Plan.

³ The seven aspects of integrity as defined by the National Park Service (NPS) and the National Register of Historic Places (NRHP) are location, design, materials, workmanship, setting, feeling, and association.



² National Register of Historic Places, *Latinos in Twentieth Century California*, Multiple Counties, California. National Register #64501239, Amended 2020. Available via <u>https://www.nps.gov/nr/feature/places/pdfs/64501239.pdf</u> or for an illustrated version via <u>https://ohp.parks.ca.gov/?page_id=27915</u>.

The Urban Design Element of the San Francisco General Plan contains the following relevant objectives and policies:

OBJECTIVE 2

CONSERVATION OF RESOURCES THAT PROVIDE A SENSE OF NATURE, CONTINUITY WITH THE PAST, AND FREEDOM FROM OVERCROWDING.

Policy 4

Preserve notable landmarks and areas of historic, architectural or aesthetic value, and promote the preservation of other buildings and features that provide continuity with past development.

Designating significant historic resources as local landmarks will further continuity with the past because the buildings will be preserved for the benefit of future generations.

Planning Code Section 101.1 – Eight Priority Policies establishes and requires review of permits for consistency with said policies. On balance, the proposed designation is consistent with the priority policies, and furthers Policy Number 7, which states that landmarks and historic buildings be preserved.

Landmark Designation Procedures

Action by Historic Preservation Commission.

The Historic Preservation Commission on February 4, 2009, by Resolution No. 001, adopted the National Register Criteria as its methodology for recommending landmark designation of historic resources. Under the National Register Criteria, the quality of significance in American history, architecture, archaeology, engineering, and culture is present in districts, sites, buildings, structures, and objects that possess integrity of location, design, setting, feeling, materials, workmanship, and association, and that are associated with events that have made a significant contribution to the broad patterns of our history; or that are associated with the lives of persons significant in our past; or that embody the distinctive characteristics of a type, period, or method of construction, or that represent the work of a master, or that possess high artistic values, or represent a significant and distinguishable entity whose components may lack individual distinction; or properties that have yielded, or may likely yield, information important in prehistory or history.

Article 10 of the Planning Code.

Section 1004 of the Planning Code authorizes the landmark designation of an individual structure or other feature or an integrated group of structures and features on a single lot or site, having special character or special historical, architectural or aesthetic interest or value, as a landmark. Section 1004.1 also outlines that landmark designation may be initiated by the Board of Supervisors or the Historic Preservation Commission and the initiation shall include findings in support. Section 1004.2 states that once initiated, the proposed designation is referred to the Historic Preservation Commission for a report and recommendation to the Board of Supervisors to approve, disapprove or modify the proposal.



Landmark Designation Initiation December 16, 2020

Pursuant to Section 1004.3 of the Planning Code, if the Historic Preservation Commission approves the designation, a copy of the resolution of approval is transmitted to the Board of Supervisors and without referral to the Planning Commission. The Board of Supervisors shall hold a public hearing on the designation and may approve, modify or disapprove the designation.

In the case of the initiation of a historic district, the Historic Preservation Commission shall refer its recommendation to the Planning Commission pursuant to Section 1004.2(c). The Planning Commission shall have 45 days to provide review and comment on the proposed designation and address the consistency of the proposed designation with the General Plan, Section 101.1 priority policies, the City's Regional Housing Needs Allocation, and the Sustainable Communities Strategy for the Bay Area. These comments shall be sent to the Board of Supervisors in the form of a resolution.

Section 1004(b) requires that the designating ordinance approved by the Board of Supervisors shall include the location and boundaries of the landmark site, a description of the characteristics of the landmark which justify its designation, and a description of the particular features that should be preserved.

If the Historic Preservation Commission approves the proposed designation recommendation, a copy of the resolution of approval is transmitted to the Board of Supervisors, which holds a public hearing on the designation and may approve, modify or disapprove the designation (Section 1004.4). If the Historic Preservation Commission disapproves the proposed designation, such action shall be final, except upon the filing of a valid appeal to the Board of Supervisors within 30 days (Section 1004.5).

Public / Neighborhood Input

The Department is not aware of any opposition to the landmark designation of 2868 Mission Street (Mission Cultural Center).

Issues & Other Considerations

- <u>Property owner input:</u> This property is owned by City and County of San Francisco and is overseen by the SF Arts Commission. On November 5, 2020, the Department discussed the landmark initiation and process with Joanne Lee, Deputy Director of Programs, and sent follow up letter via email on December 3, 2020, of the Landmark initiation hearing. There is no notice required for the initiation hearing.
- The property was placed on the Landmark Designation Work Program on August 17, 2016.
- The Commission heard the National Register nomination for this site on October 7, 2020, and adopted findings to recommend nomination to the National Register and that the state Office of Historic Preservation process the nomination (Resolution No. 1143).



Landmark Designation Initiation December 16, 2020

Environmental Review Status

The Planning Department has determined that actions by regulatory agencies for protection of the environment (specifically in this case, landmark designation) are exempt from environmental review, pursuant to CEQA Guidelines Section 15308 (Class Eight - Categorical).

Basis for Recommendation

The Department recommends that the Historic Preservation Commission initiate the landmark designation process of the **Mission Cultural Center** at 2868 Mission Street as it is individually eligible for association with the social and ethnic history of the Mission District as a predominately Latino enclave, along with the development of Latino arts in San Francisco in association with California's Latino cultural center movement of the 1970s.

ATTACHMENTS

Draft Resolution Initiating Landmark Designation Exhibit A – Draft Landmark Designation Ordinance Exhibit B – Maps and Context Images Exhibit C – Draft National Register nomination



ORDINANCE NO.

1	[Planning Code - Landmark Designation – 2778 24th Street 2868 Mission Street]
2	
3	Ordinance amending the Planning Code to designate 2778 24th 2868 Mission Street ("Casa
4	<i>Sanchez Building<u>Mission Cultural Center</u>"),</i> Assessor's Block No. 4210 <u>6516</u> , Lot No. 018 <u>007</u> ,
5	as a Landmark under Article 10 of the Planning Code; affirming the Planning
6	Department's determination under the California Environmental Quality Act; and
7	making public necessity, convenience, and welfare findings under Planning Code,
8	Section 302, and findings of consistency with the General Plan and the eight priority
9	policies of Planning Code, Section 101.1.
10	NOTE: Unchanged Code text and uncodified text are in plain Arial font.
11	Additions to Codes are in <u>single-underline italics Times New Roman font</u> . Deletions to Codes are in strikethrough italics Times New Roman font. Board amondment additions are in double underlined Arial font.
12	Board amendment additions are in <u>double-underlined Arial font</u> . Board amendment deletions are in strikethrough Arial font. Asterisks (* * * *) indicate the omission of unchanged Code
13	subsections or parts of tables.
14	
15	Be it ordained by the People of the City and County of San Francisco:
16	Section 1. Findings.
17	(a) CEQA and Land Use Findings.
18	(1) The Planning Department has determined that the Planning Code
19	amendment proposed in this ordinance is subject to a Categorical Exemption from the
20	California Environmental Quality Act (California Public Resources Code Sections 21000 et
21	seq., "CEQA") pursuant to Section 15308 of California Code of Regulations, Title 14, Sections
22	15000 et seq., the Guidelines for implementation of the statute for actions by regulatory
23	agencies for protection of the environment (in this case, landmark designation). Said
24	determination is on file with the Clerk of the Board of Supervisors in File No.
25	and is incorporated herein by reference. The Board of Supervisors affirms this determination.

(2) Pursuant to Planning Code Section 302, the Board of Supervisors finds that
 the proposed landmark designation of 2778 24th 2868 Mission Street, Assessor's Block No.
 42106516, Lot No. 018 007 ("Casa Sanchez Building Mission Cultural Center"), will serve the public
 necessity, convenience, and welfare for the reasons set forth in Historic Preservation
 Commission Resolution No. _____, recommending approval of the proposed
 designation, which is incorporated herein by reference.

7 (3) The Board of Supervisors finds that the proposed landmark designation of
 8 *the 2778 24th2868 Mission* Street is consistent with the General Plan and with Planning Code
 9 Section 101.1(b) for the reasons set forth in Historic Preservation Commission Resolution No.

10

11

(b) General Findings.

(1) Pursuant to Charter Section 4.135, the Historic Preservation Commission
 has authority "to recommend approval, disapproval, or modification of landmark designations
 and historic district designations under the Planning Code to the Board of Supervisors."

- (2) The Landmark Designation Fact Sheet was prepared by Planning
 Department Preservation staff. All preparers meet the Secretary of the Interior's Professional
 Qualification Standards for historic preservation program staff, as set forth in Code of Federal
 Regulations Title 36, Part 61, Appendix A. The report was reviewed for accuracy and
 conformance with the purposes and standards of Article 10 of the Planning Code.
- (3) The Historic Preservation Commission, at its regular meeting of ______,
 reviewed Planning Department staff's analysis of the historical significance of 2778 24th2868
 <u>Mission</u> Street pursuant to Article 10 as part of the Landmark Designation Fact Sheet dated
 .
- 24

///

25

(4) On , after holding a public hearing on the proposed initiation, the 1 2 Historic Preservation Commission initiated of the proposed landmark designation of the 2778 24th 2868 Mission Street by Resolution No. _____. Said resolution is on file with the Clerk 3 4 of the Board in File No. _____. 5 (6) On , after holding a public hearing on the proposed designation 6 and having considered the specialized analyses prepared by Planning Department staff and 7 the Landmark Designation Fact Sheet, the Historic Preservation Commission recommended 8 designation of 2778 24th 2868 Mission Street as a landmark under Article 10 of the Planning Code by Resolution No. _____. Said resolution is on file with the Clerk of the Board in 9 10 File No. _____. 11 12 (7) The Board of Supervisors hereby finds that <u>2778 24th</u>2868 Mission Street has a special character and special historical, architectural, and aesthetic interest and value, and 13 14 that its designation as a Landmark will further the purposes of and conform to the standards set forth in Article 10 of the Planning Code. In doing so, the Board hereby incorporates by 15 reference the findings of the Landmark Designation Fact Sheet. 16 17 Section 2. Designation. 18 Pursuant to Section 1004 of the Planning Code, 2778 24th 2868 Mission Street (Casa 19 Sanchez Building "Mission Cultural Center"), Assessor's Block No. 4210-6516 Lot No. 018007, is 20 hereby designated as a San Francisco Landmark under Article 10 of the Planning Code. 21 Appendix A to Article 10 of the Planning Code is hereby amended to include this property. 22 23 Section 3. Required Data. 24 25

- (a) The description, location, and boundary of the Landmark site consists of the City
 parcel located at <u>2778 24th2868 Mission</u> Street (*Casa Sanchez BuildingMission Cultural Center*),
 Assessor's Block No. <u>42106516</u>, Lot No. <u>018007</u>, in San Francisco's Mission District.
- 4 (b) The characteristics of the Landmark that justify its designation are described and 5 shown in the Landmark Designation Fact Sheet and other supporting materials contained in 6 Planning Department Record Case No. _____. In brief, 2778 24th 2868 Mission Street is 7 eligible for local designation as it is associated with events that have made a significant 8 contribution to the broad patterns of San Francisco history. Specifically, designation of 2778 9 24th 2868 Mission Street is proper given its association with Latino history and culture in San 0 Francisco, specifically, with as the Casa Sanchez company Mission Cultural Center, the longest-1 operating tamale and tortilla factory foremost art and cultural center for Latinos in San Francisco. The 2 Mission Cultural Center is significant for its association with the social and ethnic history of the 3 Mission District as a predominately Latino enclave, along with the development of Latino arts in San 4 Francisco in association with California's Latino cultural center movement of the 1970s. Casa Sanchez 5 was the first mechanized tortilla factory in the city and a popular "Mexicatessen" that sold a variety of 6 prepared Mexican foods. The family-owned business opened its namesake restaurant at 2778 24th 7 Street in 1968 as the company's third and final location in San Francisco.
- (c) The particular features that shall be preserved, or replaced in-kind as determined
 necessary, are those generally shown in photographs and described in the Landmark
 Designation Fact Sheet, which can be found in Planning Department Record Case
 No._____, and which are incorporated in this designation by reference as though fully set
 forth. Specifically, the following exterior features shall be preserved or replaced in kind:
 (1) All exterior elevations, form, massing, structure, rooflines, architectural ornament,
 and materials of 2778 24th 2868 Mission Street identified as:

1	
2	(A) Two-story height;
3	(B) Concrete panels with exposed aggregate cladding upper portion of façade;
4	(C) Brick-cladding at lower portion of façade and bulkhead;
5 6	(D) Ground floor storefront with simple aluminum framed, plate-glass panels and glazed aluminum framed door and transom;
7	(E) Corrugated metal awning;
8 9	(F) Individual, square-shaped, internally-illuminated box signs affixed to concrete panels above awning that spell out "SANCHEZ";
10	(G)(A) Internally-illuminated, projecting blade sign at east corner of façade that reads "Casa Sanchez Mexican Food."o be finalized
11 12	(2) The character-defining interior features of 2778-24th Street (aka Casa Sanchez Building)
13	are those depicted in the floor plans or photos of the Landmark Designation Fact Sheet, including:
14	(A) Still need to figure out if there are interior features that are character-defining
15	
16	Section 4. Effective Date.
17	This ordinance shall become effective 30 days after enactment. Enactment occurs
18	when the Mayor signs the ordinance, the Mayor returns the ordinance unsigned or does not
19	sign the ordinance within ten days of receiving it, or the Board of Supervisors overrides the
20	Mayor's veto of the ordinance.
21	
22 23	APPROVED AS TO FORM: DENNIS J. HERRERA, City Attorney
24 25	By: VICTORIA WONG

Historic Preservation Commission **BOARD OF SUPERVISORS**

1	Deputy City Attorney
2	
2	
4	
5	
6	
7	
8	
9	
10	
11	
12	
13	
14	
15	
16	
17	
18	
19	
20	
21	
22	
23	
24	
~ -	

25



49 South Van Ness Avenue, Suite 1400 San Francisco, CA 94103 628.652.7600 www.sfplanning.org

LANDMARK RESOLUTION INITIATION DRAFT RESOLUTION NO. XXX

HEARING DATE: DECEMBER 16, 2020

Project Address:	2868 Mission Street (Mission Cultural Center)	
Zoning:	NCT MISSION STREET NEIGHBORHOOD COMMERCIAL TRANSIT	
	45-X,80-B Height and Bulk District	
Block/Lot:	6516/007	
Project Sponsor:	Planning Department	
	49 South Van Ness Avenue, Suite 1400	
	San Francisco, CA 94103	
Property Owner:	City and County of San Francisco - SF Arts Commission	
	25 Van Ness Avenue, Suite 400	
	San Francisco, CA 94102	
Staff Contact:	Moses Corrette 628-652-7356	
	moses.corrette@sfgov.org	

RESOLUTION TO INITIATE DESIGNATION OF 2868 MISSION STREET (AKA MISSION CULTURAL CENTER), ASSESSOR'S PARCEL BLOCK NO. 6516, LOT NO. 007, AS A LANDMARK PURSUANT TO ARTICLE 10 OF THE PLANNING CODE.

Preamble

WHEREAS, the Historic Preservation Commission, at its regularly scheduled meeting of August 17, 2016, added 2868 Mission Street (aka Mission Cultural Center), Assessor's Parcel Block No. 6516, Lot No. 007, to the Landmark Designation Work Program.

WHEREAS, Department Staff Moses Corrette and Marcelle Boudreaux, who meet the Secretary of Interior's Professional Qualification Standards, prepared the Landmark Designation Executive Summary for 2868 Mission Street and reviewed the draft 2868 Mission Street National Register nomination, prepared by consultants Jonathan Lammers and Desiree Aranda on behalf of SF Heritage, for accuracy and conformance with the purposes and standards of Article 10.

WHEREAS, the Historic Preservation Commission, at its regular meeting of December 16, 2020, reviewed Department staff's analysis of 2868 Mission Street's historical significance per Article 10 as part of the Landmark Designation Case Report dated December 16, 2020.

WHEREAS, the Historic Preservation Commission finds that 2868 Mission Street nomination is in the form prescribed by the Historic Preservation Commission and contains supporting historic, architectural, and/or cultural documentation.

THEREFORE BE IT RESOLVED, that the Historic Preservation Commission hereby initiates designation of 2868 Mission Street (aka Mission Cultural Center), Assessor's Parcel Block No. 6516, Lot No. 007, as a Landmark pursuant to Article 10 of the Planning Code.

I hereby certify that the Historic Preservation Commission **ADOPTED** the foregoing Resolution on December 16, 2020.

Jonas P. Ionin Commission Secretary

AYES:

NAYS:

ABSENT:

ADOPTED: December 16, 2020

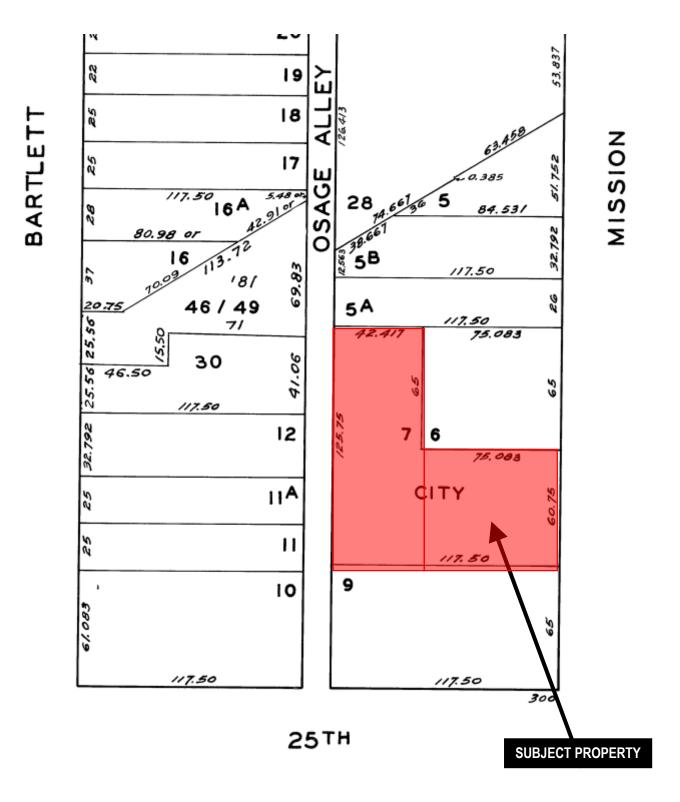


RECORD NO 2020-009614DES 2868 Mission Street (Mission Cultural Center)

Draft Resolution No. <mark>XXXX</mark> December 16, 2020

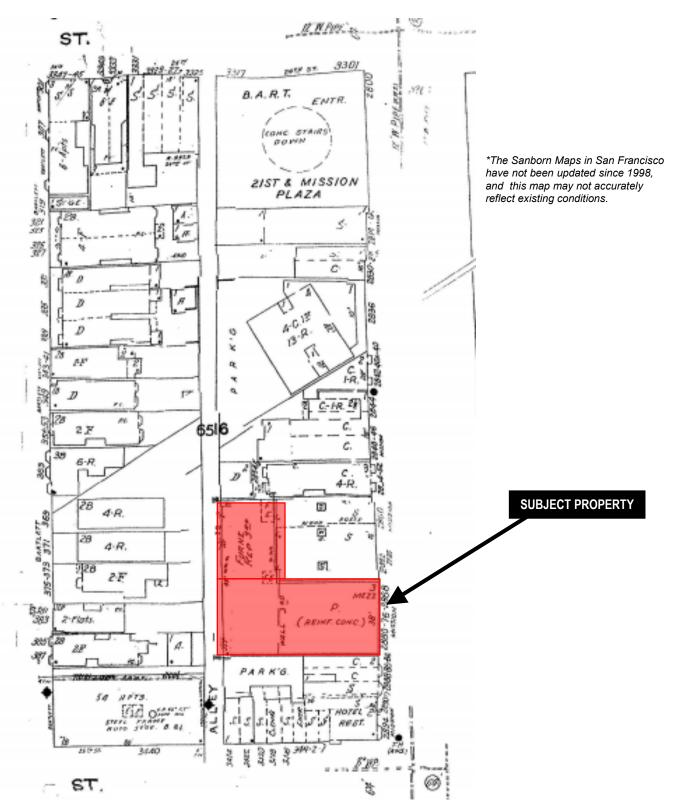


Parcel Map





Sanborn Map*






Zoning Map





Site Photo



This form is for use in nominating or requesting determinations for individual properties and districts. See instructions in National Register Bulletin, *How to Complete the National Register of Historic Places Registration Form.* If any item does not apply to the property being documented, enter "N/A" for "not applicable." For functions, architectural classification, materials, and areas of significance, enter only categories and subcategories from the instructions.

1. Name of Property

DRAFT

Historic name: <u>Mission Cultural Center</u>

Other names/site number: <u>Mission Cultural Center for Latino Arts; Centro Cultural de la Misión</u> Name of related multiple property listing:

Latinos in Twentieth Century California

(Enter "N/A" if property is not part of a multiple property listing

2. Location

Street & number: <u>2868 Mission Street</u>

City or town: <u>San Franc</u>	isco State: <u>California</u>	County: <u>San Francisco</u>
Not For Publication:	Vicinity:	·

3. State/Federal Agency Certification

As the designated authority under the National Historic Preservation Act, as amended,

I hereby certify that this _____ nomination _____ request for determination of eligibility meets the documentation standards for registering properties in the National Register of Historic Places and meets the procedural and professional requirements set forth in 36 CFR Part 60.

In my opinion, the property ____ meets ____ does not meet the National Register Criteria. I recommend that this property be considered significant at the following level(s) of significance:

___national ___statewide ___local Applicable National Register Criteria:

 $\underline{A} \quad \underline{B} \quad \underline{C} \quad \underline{D}$

Signature of certifying official/Title:

Date

State or Federal agency/bureau or Tribal Government

In my opinion, the property <u>meets</u> does not meet the National Register criteria.

Signature of commenting official:	Date
Title :	State or Federal agency/bureau or Tribal Government

United States Department of the Interior National Park Service / National Register of Historic Places Registration Form NPS Form 10-900 OMB No. 1024-0018

Mission Cultural Center Name of Property San Francisco, California County and State

4. National Park Service Certification

I hereby certify that this property is:

- ____ entered in the National Register
- ____ determined eligible for the National Register
- ____ determined not eligible for the National Register

Х

- ____ removed from the National Register
- ____ other (explain:) ______

Signature of the Keeper

Date of Action

5. Classification

Ownership of Property

(Check as many boxes as apply.) Private:

Public - Local

Public –	State

Public – Federal

Category of Property

(Check only one box.)

Building(s)	Х
District	
Site	
Structure	
Object	

United States Department of the Interior National Park Service / National Register of Historic Places Registration Form NPS Form 10-900 OMB No. 1024-0018

Mission Cultural Center Name of Property

Number of Resources within Property

(Do not include previously listed resources in the count)

Contributing	Noncontributing	
1		buildings
		sites
		structures
		objects
0	0	Total

Number of contributing resources previously listed in the National Register _____0____

6. Function or Use Historic Functions (Enter categories from instructions.) <u>RECREATION AND CULTURE: theater</u> <u>RECREATION AND CULTURE: music facility</u> <u>RECREATION AND CULTURE: work of art</u>

Current Functions

(Enter categories from instructions.) <u>RECREATION AND CULTURE: theater</u> <u>RECREATION AND CULTURE: museum</u> <u>RECREATION AND CULTURE: music facility</u> RECREATION AND CULTURE: work of art United States Department of the Interior National Park Service / National Register of Historic Places Registration Form NPS Form 10-900 OMB No. 1024-0018

Mission Cultural Center Name of Property San Francisco, California County and State

7. Description

Architectural Classification (Enter categories from instructions.) OTHER: Commercial Block

Materials: (enter categories from instructions.) Principal exterior materials of the property: <u>CONCRETE, STUCCO</u>

Narrative Description

(Describe the historic and current physical appearance and condition of the property. Describe contributing and noncontributing resources if applicable. Begin with **a summary paragraph** that briefly describes the general characteristics of the property, such as its location, type, style, method of construction, setting, size, and significant features. Indicate whether the property has historic integrity.)

Summary Paragraph

Mission Cultural Center (later Mission Cultural Center for Latino Arts) is located in the Mission District, a large and diverse neighborhood in the east-central portion of San Francisco. The building was constructed in 1947 as a furniture store and converted into the Mission Cultural Center (MCC) in 1977. The building is a predominately two- and three-story, reinforced concrete building with a partial fourth floor. It is L-shaped in plan and has a flat roof with skylights. The primary façade faces Mission Street while the larger rear (west) façade faces Osage Alley. The Mission Street façade features three structural bays. The building's fenestration is concentrated at the center of the ground floor, crowned with a neon marquee reading "Mission Cultural Center." This is flanked on either side by the primary entrances. The building is predominately clad with concrete and stucco. The upper portion of the primary and east façades features a large and significant mural depicting Latino cultural themes. Significant interior and exterior alterations were made during a major renovation from 1984 to 1987, during which the MCC operated from temporary quarters several blocks away on Harrison Street. More modest modifications were made to the building in 1992 and 2015. The building is in good condition and retains all aspects of integrity.

San Francisco, California County and State

Narrative Description

The primary façade faces Mission Street, which acts as the spine of a busy commercial, mixed use, and pedestrian corridor (**Photo 1**). One of two entrances to the Bay Area Rapid Transit (BART) 24th Street station is located at the north end of the block, and Mission Street is served by several trolley bus lines. Nearby buildings are one- to three-stories in height, and most were built during the late nineteenth or early twentieth century (**Photos 2, 3**). Surrounding businesses include restaurants, bakeries, coffee shops, *tienditas* (small shops), and retail stores that cater to a largely, although not exclusively, Latino clientele. The MCC is adjacent to the Calle 24 (*veinticuatro*) Latino Cultural District, a special use zoning district designated by the San Francisco Board of Supervisors in 2017. The district has as its axis the commercial corridor running along lower 24th Street from approximately Mission Street west to Potrero Avenue.

Exterior

The building is L-shaped in plan and divided into two principal wings: the primary (east) wing fronting Mission Street, and a larger perpendicular wing at the rear fronting Osage Alley. The primary façade is clad with smooth stucco at the base and a grid of scored stucco above. It includes three structural bays at the ground floor. The center bay is fenestrated at the sidewalk with fixed, plate glass aluminum-sash windows in a grid pattern. This window system is fronted by metal seismic bracing in an M-shape and flanked by the two primary entrances to the building (**Photo 4**). These entrances consist of fully glazed aluminum double doors with transoms located in angled vestibules.

Each of these entrances is flanked by another set of flush metal double doors featuring an image of a young Aztec jaguar (**Photo 5**). This logo was designed by Alfonso Maciel, the first director of the center's Mission Gráfica department, and "represented anti-establishment art and the spirit of resistance of the center."¹ Above the northern door is a dimensional letter sign reading "Welcome Bienvenidos." Flanking these doors at the outer edge of the ground floor are fixed display windows. A field of orange tiles surrounds the entrances, while the Mission Street sidewalk features bands of purple and pink tile accents which continue for blocks in either direction.

Spirit of the Arts Mural

The ground floor is crowned with a marquee consisting of metal framework supporting redpainted aluminum letters with neon lighting which spell "Mission Cultural Center." The top of the marquee includes spotlights to illuminate the mural above. The mural, *Spirit of the Arts*, is the building's most significant exterior character-defining feature. Painted in 1982 by Carlos Loarca, Manuel Villamor and Betsie Miller-Kusz, the mural covers the entire upper Mission Street façade and partially wraps the secondary (east) façade (**Photo 6**). It features Central American motifs blended with allegorical images of activities that are typical within the MCC,

https://www.youtube.com/watch?v=eCw8hJ GD6w&feature=youtu.be&list=UU3M5BbcTRyDeXFpTADd6fzQ.

¹ Mission Cultural Center for Latino Arts Multimedia Department, *The Founders: 35th Anniversary Video*, 2013, retrieved May 23, 2016 from

San Francisco, California County and State

such as dancing and playing drums. The dancers also include skeletons in homage to Día de los Muertos (Day of the Dead). As described by the San Francisco Arts Commission, "the mural was inspired by Incan, Mayan, and Aztec symbolism and was intended to celebrate the many arts presented within the Center, which has been a vital cultural resource for the community for generations."²

The rear wing of the building fronts Osage Alley. On the south façade the rear wing is clad with board-formed concrete painted with a large mural by an artist, or artists, unknown. (**Photo 7**). This façade is unfenestrated. The west façade of the rear wing is clad with smooth stucco. It includes three multi-light industrial steel sash windows at the south end, with two smaller window openings below screened by security bars (**Photo 8**). At the north end is a freight entrance fronted by a roll-up metal door. Above are four window openings, including multi-light steel sash windows, and sliding aluminum windows (**Photo 9**). The north façade of the rear wing in unfenestrated and clad with board-formed concrete.

Interior: First Floor

Lobby

Spanning 12,698 square feet, the first floor contains the lobby, a box office ticketing area, and a 150-seat theater. The lobby is approximately 50' x 19' with tile flooring and exposed piping suspended from the ceiling. Partially glazed metal doors located at the north and south ends provided access to stairs to the second floor. A small box office area for the theater is located at the north end. A mural covers part of the walls adjacent to and above the box office. (Photo 10). Adjacent to the box office is a vestibule with an elevator landing, as well as a partially glazed metal door accessing an interior hallway to the restrooms (Photo 11). The main entrance to the theater is located at the south end of the lobby. It is surrounded by a mural and includes three tiled steps leading to a vestibule with partially glazed metal doors (Photo 12). Within the vestibule, another door on the north wall provides access to the theater's audio-visual control booth.

Theater

The theater is approximately 47' x 46' and features stadium seating with portable chairs, and concrete flooring (**Photos 13-14**). The stage has masonite surfacing, and various lighting and audio-visual equipment are suspended from the ceiling. Two dressing rooms and one restroom with a shower are located backstage. Performances, workshops, and events are held in the theater and in the lobby on the first floor.

The remainder of the first floor includes bathrooms featuring tiled floors and walls toward the northeast end. This area also includes storage areas, the office of the building manager, and a freight elevator.

² San Francisco Arts Commission, "Mission Cultural Center for Latino Arts Mural Restoration." Retrieved July 28, 2020 from <u>https://www.sfartscommission.org/calendar/mission-cultural-center-latino-arts-mural-restoration.</u>

Interior: Second Floor

San Francisco, California County and State

The second floor spans 12,674 square feet and houses the center's administrative offices, two art galleries, a reception area, and a café. Three offices are located along the eastern edge of the second floor. The Galería Museo (3,231 square feet) is located at the center of the second floor and is accessed by metal stairs from the lobby (**Photo 15**). Galería Museo features hardwood flooring, white walls, and track lighting. A set of eight square columns divide the gallery approximately into thirds (**Photo 16**). A partition suspended on metal struts runs along the northern edge of the gallery.

Adjacent and east of the gallery is Café de la Muerte, a reception area that includes a bar, refrigerator, and an area for tables and chairs. The Inty-Raymi Gallery (1,469 square feet) is located immediately adjacent to the café. Like Galería Museo, it features hardwood flooring, white walls, and track lighting (**Photo 17**). One wall includes a set of multi-media stations. Another set of offices and a reception area are located in the northwest portion of the second floor. These are accessed through a door located off the southwest end of the café area.

Interior: Third Floor

At 12,674 square feet, the third floor of the center contains six studios where classes and workshops are held. All of these studios typically include fluorescent lighting and exposed piping and ventilation equipment at the ceiling.

Studio A (24' x 26') is located in the southeast corner facing Mission Street. It has a capacity of twenty-five persons and features hardwood flooring, high ceilings, a wall covered with a full-length mirror, and a skylight (**Photo 18**).

Studio B (42' x50') is located in the central portion of the second floor and is the largest of all the studios with a capacity of eighty persons. It features two walls covered with full length mirrors, a skylight, hardwood flooring, high ceilings with exposed ventilation equipment, and two changing rooms (**Photo 19**).

Studio C (17' x16') is located at the northeast corner of the second floor facing Mission Street. This small space is typically used for music classes and has a capacity of twenty persons. The floor is carpeted and one wall is clad with acoustical tiles (**Photo 20**).

Studio D (41' x 31') is located in the southwest corner of the third floor adjacent to Osage Alley. It is primarily used for art classes and can accommodate forty-five persons. The center of the room is double-height and includes a skylight and track lighting. The east and west sides of the studio have low ceilings, and the area on the north end runs beneath a loft area with balustrade that marks a fourth-floor area used for Mission Gráfica (**Photo 21**).

Studio E (20' x 35') is located in the northwest portion of the third floor adjacent to Osage Alley. It is dance studio used for salsa, flamenco, or tap dance classes. It has a low ceiling, three large windows, dance bars, and one wall covered by a full-length mirror (**Photo 22**).

San Francisco, California County and State

At the far northwest corner of the third floor is the textile studio. It includes silkscreen equipment, worktables, and storage areas for dyes (**Photo 23**).

Interior: Fourth Floor

The small fourth floor runs along the west end of the building facing Osage Alley and encompasses 5,577 square feet. It is used primarily by the Mission Gráfica Studio. The main part of the studio is located in the southwest corner. It features wood flooring and includes presses, worktables, drying racks, and filing cabinets for printing equipment (**Photo 24**). A small lobby separates the Mission Gráfica Studio from the Printing Room. Immediately east of the lobby is a photography dark room. North of the lobby is the Printing Room at the northwest corner of the fourth floor. The Printing Room features wood floors, worktables, storage lockers for printing equipment, and drying racks (**Photo 25**).

Construction History

The building was constructed in 1947 during a partial demolition and remodeling of Shaff's furniture store. At that time, all but the foundation and side walls of the existing one-story building were demolished to make way for a new three-story reinforced concrete building with steel columns (**Figure 8**). Sanborn maps indicate the front of the building was three-story plus mezzanine used for furniture sales, while the rear section along Osage Alley was three stories and used for furniture repair. When the building was first used as the Mission Cultural Center in 1977, staff and volunteers made interior modifications almost immediately. In 1982, the 3,700-square-foot mural, *Spirit of the Arts*, was painted on the upper façade by Carlos Loarca, Manuel Villamor, and Betsie Miller-Kusz. This mural was restored by Loarca and Miller-Kusz in 2017.

The building underwent a major renovation from October 1984 through January 1987. Rosekrans and Droder, Inc. Architects designed a new storefront and interior. The remodel resulted in partial demolition of floors, interior walls, as well as seismic repairs and the installation of a new roof and mechanical systems. The mezzanine on the second floor was infilled to create additional gallery space. The original 1947 storefront was removed and redesigned. The interior was completely remodeled in order to fit the needs of the cultural center, including a new lobby, theater box office, and theater on the first floor. Modifications were made to the electrical system and new stairs, walls, partitions, doors, and finishes were added throughout the building.

In 1992, the existing wood and plaster façade canopy facing Mission Street was replaced by a marquee consisting of metal framework supporting aluminum letters with neon lighting that reads "Mission Cultural Center."

Other, less significant alterations have been made to the building since 1992. Accessibility upgrades were completed in 2005, including new theater exit doors and an improved theater area with accessible ramp stage. Energy efficiency upgrades consisting of new lighting, heating and ventilation systems, electronic building systems, and rooftop heating and ventilating units were made in 2011. In 2013, the built-up roof was torn off and a new single-ply roof installed. Roof drains were removed and replaced. In 2015, the San Francisco Mayor's Office of Disability funded Americans with Disabilities Act accessibility upgrades on the first, third, and fourth

San Francisco, California County and State

floors of the center. Upgrades consisted of barrier removal and alterations to the building entrance, toilet facilities, second floor gallery access, and interior doors. A wheelchair lift on the third floor to the mezzanine was added. Water efficiency upgrades to faucets, showers, and toilets were also made in 2015.

Integrity

The *Latinos in Twentieth Century California* Multiple Property Documentation Form provides specific guidance regarding the assessment of integrity for Latino cultural centers:

Cultural centers should retain sufficient integrity to evoke their original use and character from the period of significance. The historic location, setting, feeling, and association must be strongly present in the evaluation of integrity. Buildings may be modest in terms of workmanship and materials depending on their architectural style and original level of design detail. Limited materials replacement or alterations may have occurred. Primary interior spaces, especially exhibition and performance spaces, should remain intact.³

Location: The property retains integrity of location as it has never been moved.

<u>Design</u>: The property retains sufficient integrity of design. While the storefront that existed during the period of significance has been altered with seismic bracing and a new storefront system, the basic historic configuration of a glazed ground floor with a stucco wall above remains intact. Likewise, the massing of the exterior is almost entirely unchanged. Importantly, the building retains the 1982 *Spirit of the Arts* mural, which is arguably its most prominent exterior character-defining feature. The interior was altered by life/safety renovations that took place 1984-1987. These renovations did not change the overall interior configuration. The theater remains on the first floor in essentially its original location. Galería Museo remains on the second floor, and classroom and studio spaces remain on the upper floors. The fourth-floor space for Mission Gráfica, a highly significant graphic arts studio, remains largely unaltered. The most prominent interior alteration was bridging the open mezzanine space to expand Galería Museo. The essential layout of the building has been retained.

<u>Setting:</u> The property retains integrity of setting. The building continues to be located in the midst of a busy and predominately Latino commercial corridor. Nearly all of the buildings located on the 2800 block of Mission Street that were in place at the time the Mission Cultural Center was opened remain extant.

<u>Materials</u>: The property retains integrity of materials. The exterior of the building retains its concrete and scored stucco materials. Historic photos indicate the interior featured wood flooring (carpeted in places), and concrete walls. They remain the predominate interior materials, although drywall partitions have been added in some areas.

³ National Register of Historic Places, *Latinos in Twentieth Century California*, Multiple Counties, California, National Register #64501239, Amended 2020, Section F, Pages 163-164.

United States Department of the Interior National Park Service / National Register of Historic Places Registration Form NPS Form 10-900 OMB No. 1024-0018

Mission Cultural Center Name of Property San Francisco, California County and State

<u>Workmanship</u>: The property retains integrity of workmanship. The single most important character-defining feature of the building is the exterior *Spirt of the Arts* mural, installed in 1982. The mural was restored by the original artists in 2017. Likewise, stylized graphics present on the exterior during the period of significance were recreated following later alterations. The only other notable exterior evidence of workmanship is the scored stucco on the primary façade, which remains intact.

<u>Feeling:</u> The property retains integrity of feeling. The retention of essential features and spaces, such as the murals, graphic decorations, theater, studio spaces and graphics workshop, all combine to convey the building's historic character as a neighborhood cultural center with an overtly Latino focus.

<u>Association:</u> The property retains integrity of association. It continues to function exactly as it did during the period of significance: as a neighborhood cultural center focused on supporting and promoting the full spectrum of Latino arts, including visual and graphic arts, music, theater and dance, writing and poetry, and cultural festivals.

San Francisco, California County and State

8. Statement of Significance

Applicable National Register Criteria

(Mark "x" in one or more boxes for the criteria qualifying the property for National Register listing.)

A. Property is associated with events that have made a significant contribution to the broad patterns of our history.



Х

- B. Property is associated with the lives of persons significant in our past.
- C. Property embodies the distinctive characteristics of a type, period, or method of construction or represents the work of a master, or possesses high artistic values, or represents a significant and distinguishable entity whose components lack individual distinction.
- D. Property has yielded, or is likely to yield, information important in prehistory or history.

Criteria Considerations

(Mark "x" in all the boxes that apply.)

- A. Owned by a religious institution or used for religious purposes
- B. Removed from its original location
- C. A birthplace or grave
- D. A cemetery

 - E. A reconstructed building, object, or structure
 - F. A commemorative property
- x G. Less than 50 years old or achieving significance within the past 50 years

United States Department of the Interior National Park Service / National Register of Historic Places Registration Form NPS Form 10-900 OMB No. 1024-0018

Mission Cultural Center Name of Property

San Francisco, California County and State

Areas of Significance (Enter categories from instructions.) SOCIAL HISTORY ART PERFORMING ARTS_ ETHNIC HERITAGE: Hispanic

Period of Significance 1977-1984_____

Significant Dates 1977_____

Significant Person

(Complete only if Criterion B is marked above.) N/<u>A</u>_____

Cultural Affiliation <u>N/A</u>_____

Architect/Builder Unknown Loarca, Carlos, Muralist_ Villamor, Manuel, Muralist Miller-Kusz, Betsie, Muralist_ Rosekrans & Droder, Inc., Architects (1984-1987 renovations)

San Francisco, California County and State

Statement of Significance Summary Paragraph (Provide a summary paragraph that includes level of significance, applicable criteria, justification for the period of significance, and any applicable criteria considerations.)

Mission Cultural Center is eligible for listing on the National Register of Historic Places at the local level of significance under Criterion A in the areas of Social History, Art, Performing Arts, and Ethnic Heritage: Hispanic for its association with the social and ethnic history of the Mission District as a predominately Latino enclave, along with the development of Latino arts in San Francisco in association with California's Latino cultural center movement of the 1970s. The building meets the *Latinos In Twentieth Century California* Multiple Property Submission registration requirements for Cultural Centers in association with the historic context Making a Life: Latinos in the Arts. The 1977 to 1984 period of significance begins with the year the cultural center opened. The end date reflects two critical events in the cultural center's history. In 1984, the San Francisco Arts Commission transferred all programming responsibilities to the centers and moved staff from the civil service to nonprofit payroll. That same year, extensive interior renovations began, and the center was forced to relocate to temporary quarters. For its exceptional importance as the foremost art and cultural center for Latinos in San Francisco, Mission Cultural Center has the exceptional significance to satisfy Criteria Consideration G: Properties That Have Achieved Significance Within the Past Fifty Years.

Narrative Statement of Significance (Provide at least **one** paragraph for each area of significance.)

Created during a period of rich cultural development and ardent social and political activism, Mission Cultural Center was a product of direct community action supported by an influx of government arts funding. It sprang from contributions by local Latino artists, arts collectives, poets, dancers, musicians, writers, and other community members. Throughout its history, the MCC has made fundamental contributions to the field of Latino arts and culture in San Francisco and beyond, producing arts and cultural programming for local, national, and international audiences. In recognition of its Latino focus, the center was renamed the Mission Cultural Center for Latino Arts (MCCLA) in 1995.

Criterion A: Social History, Art, Performing Arts, and Ethnic Heritage: Hispanic

Mission Cultural Center is associated with the history of Latinos and Latino arts in San Francisco. Its origins reflect a confluence of influences associated with Latino/Chicano culture in the city. Most of all, its creation is intrinsically tied to the ascendancy of the Mission District as the city's most concentrated Latino enclave during a vital period of political, social, and artistic foment. In this sense, the building serves as a physical manifestation of the Latino experience in San Francisco.

The property was first identified as a significant Latino institution by California's 1988 statewide survey published as, *Five Views: An Ethnic Historic Site Survey for California*. That publication identified the Centro Cultural de la Misión (Mission Cultural Center) as one of the ninety-nine most significant properties associated with Mexican American history in California. The *Latinos*

San Francisco, California County and State

in Twentieth Century California National Register Multiple Property Documentation Form (MPDF) explicitly identifies Mission Cultural Center as a significant location in twentieth century Latino history.

The MPDF offers specific guidance for evaluating cultural centers under Criterion A:

Cultural centers may qualify for listing in the National Register under Criterion A at the local level. They arose primarily during the 1970s when Latinos began to reclaim their cultural history. Larger cultural centers could be multidisciplinary venues that offered educational programs for the community as well as exhibition and performance space for visual artists, musicians, dancers, poets, playwrights, etc.... To be eligible under Criterion A, cultural centers must be associated with significant Latino artist collectives or prominent Latino arts organizations. They must have played an important role in the creation and/or dissemination of Latino art in the twentieth century. It is not necessary for the collective or organization to have constructed the building, only to have occupied it during the period in which they gained significance.⁴

The following historic context includes extensive research to demonstrate that Mission Cultural Center is of exceptional importance in the development of Latino art and culture in San Francisco, sufficient to satisfy Criteria Consideration G.

Context: The Mission District as a Center of Latino Culture

The following section provides historic context for the evolution of the Mission District as a predominately Latino neighborhood, and how a variety of forces all contributed to the creation of the Mission Cultural Center. This information is drawn primarily from the draft *Nuestra Historia: San Francisco Latino Historic Context Statement.*⁵ That work includes a broad overview of Latino history in San Francisco, accompanied by thematic sections which focus on important subtopics such as political and social organizations, business and commerce, the arts, religion, and cultural festivals.

In the nineteenth century, San Francisco's small Latino population was largely concentrated in the North Beach area in proximity to Our Lady of Guadalupe Church, established in 1875. After the 1906 Earthquake and Fire, many Latinos migrated to the South of Market (SOMA) area, where they lived in proximity to the area's coffee plants, fruit importers, canneries, and other industrial employers.⁶

⁴ National Register of Historic Places, *Latinos in Twentieth Century California*, Multiple Counties, California, National Register #64501239, Amended 2020, Section F, Page 163.

⁵ Jonathan Lammers and Carlos Cordova, *Nuestra Historia: San Francisco Latino Historic Context Statement*, A project of the San Francisco Latino Historical Society, San Francisco Heritage, and the San Francisco Historic Preservation Fund Committee, Draft version: June 2018.

⁶Ocean Howell, *Making the Mission Planning and Ethnicity in San Francisco* (Chicago: University of Chicago Press, 2015), 126.

San Francisco, California County and State

In the wake of the Mexican Revolution, hundreds of thousands of Mexicans migrated north to California. While most established themselves in Southern California, San Francisco's Latino population also rose substantially. Some studies suggest that many Latinos living in SOMA relocated to the Mission District during the early 1930s, when portions of Rincon Hill were condemned for construction of approaches to the San Francisco-Oakland Bay Bridge. It is also likely that natural synergies, which had long connected the Mission District and SOMA— including a number of major streetcar lines—were also at play. In particular, the Mission had long been viewed as a more family-oriented suburb of SOMA and had a large stock of aging Victorian-era buildings where rents were within reach of the working class.

Regardless of the exact causative factors, scholarship by Ocean Howell in his book, *Making the Mission*, demonstrates that during the early 1930s there was a rapid increase in the number of Latinos—most of them Mexicans—moving into the Mission District. In part, this could be traced through the increasing number of Spanish-language churches, often located in storefronts. By 1942, there were at least seven Spanish-language churches in the Mission, and in 1946, a priest of St. Peter's Church counted twelve different storefront churches in the neighborhood. As described by Howell, "these figures are all higher than existing studies would lead one to expect for the 1930s and 1940s."⁷

The city's Latino population rose dramatically at mid-century. By 1950, the Central American immigrant population of San Francisco had reached 6,855 (5.6 percent of the city's foreign born population), outnumbering the city's 5,600 Mexican-born residents (4.6 percent) for the first time.⁸ The primary impetus for this ethnic shift was a combination of political instability in Central America, combined with growing family and social settlement networks that made it easier for Latino migrants to establish themselves in San Francisco. These figures do not include native-born Latinos. The combined population of over 10,000 immigrant Latinos represented a substantial and growing percentage of San Francisco's foreign-born population.

The Latino population of the Mission District grew dramatically after World War II, as the Mission's established Irish, German, and Italian residents began to resettle in newly built homes in the city's western neighborhoods, freeing up additional space for Latinos to move in. This is borne out by U.S. Census data, which shows that the foreign-born population of the Mission declined between 1910 and 1950. After 1950, however, "the proportion of foreign-born in the District rose to new heights: 22.0 percent in 1960, 33.5 percent in 1970, and 37.8 percent in 1980."⁹ By 1970, fully forty-five percent of the Mission District's population was Latino.

The 1959 edition of *Around the World in San Francisco* shows the Mission District was already home to a variety of Latino organizations. These included the Sociedad Mutualista Mexicana Chapultepec at 3249 Mission Street, later home to the Puerto Rican Club; Centro Mexicana at 3378 24th Street, and the Centro Cultural Hispano Americano at 1926 Folsom Street.

⁷ Ibid.

⁸ Brian Godfrey, "Ethnic Identities and Ethnic Enclaves: The Morphogenesis of San Francisco's Hispanic Barrio," *Yearbook. Conference of Latin Americanist Geographers*, Vol. 11 (1985), 45-53.

⁹ Ibid., 49.

San Francisco, California County and State

By the mid-1960s, portions of the Mission had evolved into an "oasis of pan-Latino food, art, and culture apart from the rest of the city."¹⁰ The growing recognition of the Mission District as a Latino enclave likewise influenced the installation of a statue of Mexican revolutionary Miguel Guadalupe Hidalgo in Dolores Park in 1962, followed by the installation of a replica of the Mexican Liberty Bell in the park in 1966. The increasing concentration of Mexicans and Central Americans in the Mission likewise lured older Latino businesses, as well as new entrepreneurs, leading to the formation of robust Latino commercial districts along Mission Street, 16th Street, and 24th Street that still exist.¹¹

Political Organizing

The growing numbers of Latinos in San Francisco and California as a whole encouraged the development of a number of key political and social organizations. One of the oldest was the Community Service Organization (CSO), founded in Los Angeles in 1947 as a civil rights organization serving Mexican Americans. The group engaged in a wide range of activities including citizenship classes, voter registration drives, lawsuits, and various legislative efforts. It also served as training ground for a number of Latino leaders, including César Chávez and Dolores Huerta.

The CSO also trained Herman Gallegos, who in 1965 co-founded the Organization for Business, Education, and Community Advancement (OBECA) in San Francisco. OBECA was geared to meet the basic needs of local Latino residents through improved employment opportunities, healthcare, and housing. In 1967, the organization changed its name to Arriba Juntos, and has continued to be a cornerstone of the San Francisco Latino community.

Another formative organization headquartered in the Mission District was the Centro Social Obrero (CSO), founded in 1959 with a goal of ensuring adequate training and access to employment for Mexican and Central American construction workers. In 1961, CSO member Abel Gonzalez founded a school offering Latino workers classes in English, citizenship, and employment skills. In time this grew into the Mission Vocational School, which remains extant. As the 1960s wore on, the Centro Social Obrero became increasingly vocal in their demands for employing Latinos at job sites.

One of the key issues that helped drive the political development of San Francisco's Latino community—especially in and around the Mission—was redevelopment. In 1965, the San Francisco Redevelopment Agency (SFRA) established the Mission District Renewal Commission. Having witnessed the devastation wrought by urban renewal policies in the Western Addition/Fillmore, Mission District activists were resolved to avoid a similar fate.

In 1966, a diverse coalition of homeowners, clergy, union members and political organizations including Latino activists—founded the Mission Council on Redevelopment (MCOR). While the

¹⁰ Cary Cordova, *The Heart of the Mission: Latino Art and Identity in San Francisco*, Doctoral Dissertation (University of Texas at Austin: 2005).

¹¹ Godfrey, 45-53.

San Francisco, California County and State

group was not opposed to all redevelopment efforts, it sought to ensure that any plans met with neighborhood approval. MCOR was able to mobilize considerable pressure on City Hall, such that in 1967 the Board of Supervisors shelved the Inner Mission Redevelopment Plan. Having achieved its goal, MCOR disbanded.

Systemic problems remained in the Mission District, leading to the formation of new organizations focused on community improvement. The most important of these was the Mission Coalition Organization (MCO), which grew from the ashes of MCOR and quickly became one of the most successful citizen organizations in the country. Like its predecessor, the MCO represented a broad array of community organizations. A significant amount of its support was drawn from Latino organizations, including OBECA and the Centro Social Obrero, as well as the Mexican American Political Association (MAPA) and the League of Latin American Citizens (LULAC). The MCO was led by Ben Martinez, a nephew of OBECA's Herman Gallegos.

In 1970, the MCO was given charge of San Francisco's Model Cities Program, an anti-poverty program created as part of President Lyndon B. Johnson's War on Poverty. This provided a tremendous boost in political clout, as well as the responsibility for disbursing federal monies. As part of its organizational structure, the MCO created a steering committee that included Mexicans, Nicaraguans, Salvadorans, African Americans, Anglo Americans, Filipinos, businessmen, senior citizens, block clubs, and youths. As described by Tomás F. Summers Sandoval, Jr. in *Latinos at the Golden Gate*, "In an era when Mexican Americans throughout the Southwest were engaging in political action under the banner of Mexican cultural nationalism (or *chicanismo*), the MCO provided a unique example of a predominantly Latin American community uniting as a multiracial and multiethnic coalition."¹²

Although the MCO disbanded in 1973, it brought to the neighborhood a series of improvements as well as a constellation of neighborhood organizations and social agencies that helped transform the Mission District. As described by Sandoval, "In the early seventies, when the formal organization began to decline, the Mission was a far more cohesive community than it had been before, and Latinos' sense of collective identity had been fundamentally reshaped."¹³

While the efforts of the MCO represented a significant leap forward in Latino political power, the MCO's measured brand of organizing was met with degrees of disdain by some youths who felt that the time had arrived for revolutionary engagement. Amid demonstrations for civil rights and agitation against the Vietnam War, many youths increasingly sought out avenues for direct action. This was also the era of the Chicano Movement, or *El Movimento*, which heralded a rise of Mexican American consciousness expressed through a variety of means, including political protests and organizing, art, music, and literature. Students were often at the forefront of the movement.

¹² Tomás F. Summers Sandoval, Jr., *Latinos at the Golden Gate* (Chapel Hill: University of North Carolina Press, 2013), 146.

¹³ Ibid., 120.

San Francisco, California County and State

In San Francisco, one of the flashpoints of the student movement was the 1968 student and faculty strike at San Francisco State College (later San Francisco State University). The strike grew from a series of student protests led by the Black Student Union and the Third World Liberation Front, which embraced a new pan-ethnic ideology embracing marginalized Third World groups.¹⁴ In time, the faculty joined the students in leading strikes. After months of protests and multiple arrests, an agreement was reached to establish various ethnic studies programs representing Third World peoples. This led to founding of the nation's first School of Ethnic Studies in 1969.¹⁵ The department included degree programs in Black Studies, Asian American Studies, American Indian Studies, and Mexican American Studies—which changed its name to La Raza Studies in 1971. Soon after, faculty and students in La Raza Studies launched *El Tecolote* newspaper.

Neighborhood Arts

Amid this flurry of political activism, Latino art and culture flourished. In March 1967, Supervisor Jack Morrison introduced a resolution backed by the Neighborhood Arts Alliance that enabled the San Francisco Art Commission to provide support to colleges and neighborhood groups through the Neighborhood Arts Program (NAP). It included a central listing of public facilities available for cultural programming, and "modest subsidies" to meet expenses.¹⁶ The first year's budget for the Neighborhood Arts Program was \$75,000, and by 1973, the program had disbursed some \$1.3 million which included funds drawn from the city, the city's hotel tax, the Zellerbach Family Fund, the National Endowment of the Arts, and other sources.¹⁷

Having a stable funding source was instrumental in promoting various cultural events across the city, as well as fostering neighborhood arts programming. This included funding for two of the Mission District's seminal arts groups, Casa Hispana de Belles Arts (Casa Hispana) and Galería de la Raza. Casa Hispana was founded in 1966 to promote the vibrancy of Hispanic culture. Although in several respects Casa Hispana was more conservative than many of the arts organizations which followed, the organization is distinguished by the sheer variety of programs it organized.

Motivated by an interest in Spanish-language theater, the collective quickly grew to advocate for art in various forms from all parts of Latin America and Spain, including music, dance, visual art, poetry, and drama. Casa Hispana launched a Latino Youth Arts Workshop, a bilingual publishing collective (Casa Editorial), and multiple "Hispanic festivals, including the first public celebration of Dia de los Muertos in San Francisco. And as the seed organization for the widely

¹⁴ Tim Kelley Consulting, et. al., *African American Citywide Historic Context Statement*, Final Draft: January 2016, 136.

¹⁵ Summers Sandoval, Jr., 168.

¹⁶ "Neighborhood Arts Program," San Francisco Chronicle, March 1, 1967, 44.

¹⁷ "Dividing S.F.'s Arts Money," San Francisco Chronicle, July 31, 1973, 4.

San Francisco, California County and State

influential Galería de la Raza, Casa Hispana played a critical role in the establishment of Chicano and Latino arts in the Bay Area."¹⁸

By 1971, Casa Hispana's varied programs coalesced into the month-long Mission Arts Festival, which featured dancing, concerts, and the Arte del Barrio (Neighborhood Art) exhibition. The festival closed with the first public celebrations of Día de Las Animas (All Saints Day) and Día de los Muertos (Day of the Dead).¹⁹ In many ways, this was a peak year for Casa Hispana. While the organization continued to host popular cultural events through the mid-1970s, many visual artists associated with Casa Hispana were increasingly identified with arts groups featuring a stronger Chicano focus, including the Artes 6 gallery and Galería de la Raza.²⁰ The latter, founded in 1970, emerged as a potent influence on the community mural movement.

The earliest community murals in San Francisco were all completed around 1970 and included works by both Latinos and non-Latinos across the city. Within a short time, the locus of mural activity in San Francisco shifted to the Mission District, aided in no small part by the creation of Galería de la Raza. The mural movement in the Mission District, sometimes called Mission Muralismo, was unique among U.S. Latino mural movements in that it was pan-Latino in nature, comprised of Latinos from the Caribbean, Central American, and South American in addition to Mexicans/Chicanos.

The evolution of a pan-Latino artistic vision in San Francisco sprang from various threads including the Chicano Movement, the Student Movement, and Third World ideology. With the Mission District as its epicenter, La Raza visual art continued to evolve during the 1970s with the formation of art collectives, including Las Mujeres Muralistas, a highly influential cooperative of all-women artists which emerged in 1972. Another influential group was the Precita Eyes Muralists Association, founded in 1977 by Susan and Luis Cervantes.

Over time, murals in the Mission increasingly focused on international themes that expressed solidarity with Latin America. This included a large-scale mural project created by the PLACA (Spanish for plaque or badge) Collective in 1984 on Balmy Alley, which served as a protest of U.S. intervention in Central America, while also celebrating Central American cultures and indigenous heritage. Other murals explored themes including environmental issues, the AIDS epidemic, historical and religious figures, and undocumented migrations.

The growing artistic foment in San Francisco's Latino community likewise coincided with a new wave of musicians who fused a variety of influences into what was termed "Latin Rock." Most famed among the performers was Carlos Santana, who was born in Mexico and spent his teenage years in the Mission District. His father was a mariachi who played at various venues, including weekend dances at the Centro Social Obrero. During this period, the Mission District was home

¹⁸ Cary Cordova, *The Heart of the Mission, Latino Art and Politics in San Francisco* (Philadelphia: University of Pennsylvania Press, 2017), 66-67.

¹⁹ Rudy Espinoza, "A Glow of Community Spirit Marks El Dia de la Raza," *San Francisco Chronicle Datebook*, October 31, 1971, 9.

²⁰ Cordova, *The Heart of the Mission*, 67.

San Francisco, California County and State

to an emergent drumming scene inspired by Latin percussionists such as Mongo Santamaría. Many drumming sessions took place at Dolores Park, across from Mission High School. This influenced Mission High students to form bands, including Santana, as well as his contemporaries in the band The Malibus (later renamed Malo). Following in the footsteps of commercial success by Santana and Malo, other groups formed in the 1970s including Sapo and Azteca. The latter was formed by brothers Coke and Pete Escovedo, and Escovedo's daughter, Sheila, later known as Sheila E.

The growth of the Latino community in the Mission District also gave rise to new public celebrations, including Día de los Muertos (Day of the Dead) and Carnaval. The first public celebration of Día de los Muertos in San Francisco was held in 1971, organized by Casa Hispana de Belles Artes. Its popularity grew enormously later in the decade. Under the leadership of Rene Yañez during the late 1970s, Galería de La Raza started a public candlelight procession and vigil similar to those carried out in cemeteries in Mexico. The procession was also supported and joined by other Chicano and Latino arts organizations, such as the Mission Cultural Center.

According to art historian Tomás Ybarra-Frausto, Latino artists of the civil rights generation created "alternative spaces to create, nurture, and disseminate their cultural production."²¹ Arts organizations most often revolved around galleries, *talleres* (workshops), theaters, publishing groups, and cultural centers.

In California, a number of Chicano/Latino cultural centers formed including the Centro Cultural de la Raza in San Diego (1970), Plaza de la Raza in Los Angeles (1970), and La Pena Cultural Center in Berkeley (1975). These community-based cultural centers, or *centros culturales*, reflected a "holistic view of culture as inseparable from education, economic development, personal growth, and social and political equity."²²

Origins of the Centro Cultural de la Misión/Mission Cultural Center

The creation of the MCC was a product of years of organizing within the Mission District community, coupled with financial support provided by San Francisco's Neighborhood Arts Program. One of the organizations which sprang from the creation of the NAP was the Mission Arts Alliance. While NAP support was welcomed by the Mission community, over time artists and community members grew frustrated with the lack of adequate space to carry out and share their work. Thus began efforts to create a neighborhood community center specifically for the Mission District. As recalled in a 1976 article published in the Mission District's *El Tecolote* newspaper:

The struggle for a community cultural center dates back to 1967, when the Mission Arts Council was conceived. Initially named the Mission Arts Alliance, it became a cultural component of the Mission Coalition Organization in 1972. That

 ²¹ Tomás Ybarra-Frausto, "A Panorama of Latino Arts," in *American Latinos and the Making of the United States: A Theme Study* (National Park System Advisory Board and American Latino Scholars Expert Panel: 2013), 148.
 ²² Ibid., 149.

San Francisco, California County and State

same year, the Alliance proposed to the City that the Armory building at 14th and Mission Streets be turned into a performing arts center for the Mission. ²³

While that effort failed, renewed calls for neighborhood arts centers were sparked in 1973 when the City of San Francisco announced plans to spend \$5 million in federal revenue sharing funds to build a new performing arts center in the Civic Center, later known as Davies Symphony Hall. Neighborhood arts activists across San Francisco "were outraged that their funding was being allocated for an arts center designed for only a wealthy few."²⁴ In response to organized protest efforts, the NAP and San Francisco Arts Commission secured federal funding in 1974 through the Comprehensive Education and Training Act (CETA), which could be used to provide employment for community artists.²⁵

The San Francisco Arts Commission likewise began developing a budget for neighborhood cultural centers and solicited input from community groups across the city. The creation of Mission Cultural Center was driven by a wide range of artists and organizations. ²⁶ Under the umbrella of the Mission Arts Council, these neighborhood arts leaders rallied in pursuit of a shared vision and in 1975, submitted a proposal to the Arts Commission laying out the community's needs and desires related to the proposed cultural center.²⁷

We the residents of the Mission... desire that a cultural center be acquired by the San Francisco Arts Commission, suitable to the performing arts: a theater space seating an audience of 500 people, and seating space for a significant gallery. The building should be at least 8,000 square feet and should be located to provide easy accessibility and parking.²⁸

As planning for the cultural centers proceeded, questions and challenges arose related to facility operations, geographic distribution, ethnic/cultural representation, ownership, and control over programming and facilities. While communities desired both ownership and operational oversight of buildings and programs, the City ultimately agreed to acquire and provide financial support for facility operations, while a community-led board of directors and staff would run the centers' programs. Approximately \$2.5 million was spent to acquire three cultural centers: Mission Cultural Center, South of Market Cultural Center (SOMArts), and Western Addition Cultural Center (later African American Cultural Complex). A fourth, Bayview Opera House, was transferred to the Arts Commission.

²³ Gilberto Osorio, "Fight For A Mission Cultural Center," *El Tecolote*, July 1976.

 ²⁴ Online Archive of California, "Finding Aid for the San Francisco Arts Commission Neighborhood Arts Program Records 1970-2003 SFH 453," retrieved June 11, 2020 from: <u>https://oac.cdlib.org/findaid/ark:/13030/c8vh5tgj/</u>.
 ²⁵ Ibid.

²⁶ Osorio.

 ²⁷ Juan Felipe Herrera, "Mission Cultural Center Historical Essay," *FoundSF*, retieved June 10, 2020 from http://www.foundsf.org/index.php?title=Mission_Cultural_Center. Excerpted from "Riffs on Mission District Raza Writers," in *Reclaiming San Francisco: History, Politics, Culture* (San Francisco: City Lights Books, 1998).
 ²⁸ Osorio.

San Francisco, California County and State

Finding a Home for the Mission Cultural Center

Several properties were considered for the MCC, including an old mortuary building, Precita Park Center, the San Francisco Armory, the Hare Krishna Temple at 455 Valencia, and Shaff's furniture store.²⁹ The first director of MCC, Alejandro Murguía, worked as an NAP community organizer in the Mission District at the time of MCC's founding. He stated in an interview that the City came very close to purchasing the mortuary building for the MCC, but it burned in a fire "the night before the City was going to sign papers."³⁰ This provided Murguía an opening to advocate for the old Shaff's furniture store building located at 2868 Mission Street. This selection was supported by the Mission Arts Council after learning that their first choice, the Armory, was not a viable option.³¹

The building at 2868 Mission Street had several features that made it attractive. The first floor was large enough for a theater, the mezzanine could be adapted into gallery space, and the third floor could accommodate storage, artist workspace, and a graphic arts studio. It was also adjacent to the heart of the vibrant Latino commercial district fanning out from the corner of Mission and 24th streets, as well as the Bay Area Rapid Transit (BART) subway.

The Arts Commission voiced concerns about whether the community could sustain operations and raise sufficient funds for maintenance needs in such a large building. However, "when funds for the Shaff Building and other centers stalled at the Commissioner's level, the Coalition began a drive to seat [Domingo] Rivera on the Arts Commission."³² Rivera was successfully nominated to the Commission and the City ultimately purchased 2868 Mission Street for \$400,000. The building is still owned by the San Francisco Arts Commission.

Once it was decided that a community center would be established in the Mission District, a board of directors was established to develop, implement, and administer a comprehensive arts program in the neighborhood. CETA funding was used to employ artists and support programming. Among those employed by CETA was Carlos Loarca, an accomplished artist and later the lead muralist of the Mission Cultural Center mural (1982), as well as the center's co-director. Loarca notes that, "many of those involved with CETA Arts have gone on to become a core of arts leaders in the Bay Area."

Early Years of Operation (1977-1984)

The early years of operation at the MCC were marked by a great diversity of artistic output and provided a foundation for what became more than four decades of community cultural programming. Its founders both represented, and sought out to serve, a markedly heterogeneous Latino population. On March 6, 1977 over two thousand people attended the MCC's inaugural event, which featured a Mass led by distinguished Nicaraguan poet and priest Ernesto

²⁹ Herrera.

³⁰ San Francisco Arts Commission. "Deep Roots 07: Alejandro Murguia," September 10, 2012, retrieved June 16, 2020 from http://www.sfartscommission.org/CAE/podcasts/2012/09/10/deep-roots-07-alejandro-murguia/.

³¹ Osorio.

³² Ibid.

United States Department of the Interior National Park Service / National Register of Historic Places Registration Form NPS Form 10-900 OMB No. 1024-0018

Mission Cultural Center Name of Property San Francisco, California County and State

Cardenal.³³ At that time, Cardenal was outspoken about human-rights abuses in Nicaragua, and that same year provided testimony to the U.S. House of Representatives Subcommittee on International Organizations. During the opening of the MCC, Cardenal baptized children on site during what was described as "a very moving ceremony."³⁴ After the overthrow of the Somoza regime, Cardenal became Minister of Culture in Nicaragua.

Among the very first shows at the MCC was a theater review performed the second week of May 1977 by Los Mascarones, a bilingual group from Cuernavaca, Mexico.³⁵ That July, the MCC functioned as an anchor for the Latin Festival, featuring music, poetry, dance, and Latin food.³⁶ In the early days, staff and dozens of volunteer carpenters, plumbers, welders, and painters rushed to complete a dance floor and stage for performances. By late summer, work had been completed on Galería Museo, the center's art gallery.

Galería Museo held its opening reception on August 13, 1977. It was called the "Sixty-three Show," and featured sixty-three pieces of art "displayed in various medias—acrylic on canvas, acrylic on plastic, xerox color, photograph collages, cloth pieces, and wood and clay sculpture."³⁷ The show had been organized by Gilberto Osorio, artist in residence, along with the Galería Committee, and included "men, women and Third World artists." ³⁸ It was followed in October by a show featuring "masks and textiles from indigenous cultures of the New World."³⁹ As the gallery matured, the *San Francisco Examiner* noted that, "Galería Museo has presented a blend of local artists, primarily from the Mission community, and international artists whose work has a special appeal to the large Hispanic and Native American populations in San Francisco."⁴⁰

Other shows during the first year of operations at MCC included another Latin festival in October, a multi-media Latino folklore exhibit in November 1977, as well as a satirical play about the dangers of nuclear power plants.⁴¹ December included "The Art of El Zarco Guerrero," featuring "Spanish-Indian bronze sculptures and ceramic masks." ⁴² A screening was also held of Baltazar Polio's "Experimental Films from El Salvador."⁴³ In February 1978, the center hosted a festival of Latin and Caribbean music.⁴⁴

³³ "Nicaraguan poet," San Francisco Examiner, March 1, 1977.

³⁴ Herrera.

³⁵ "Los Mascarones," Notice in the San Francisco Chronicle, July 10, 1977.

³⁶ "Latin Festival," Notice in the San Francisco Chronicle, July 10, 1977.

³⁷ "Galeria Museo New art gallery opens in the Mission," newspaper clipping from August 1977 included with the Mission Cultural Center, *The Founders: 25th Anniversary Video* (2003), retrieved May 23, 2016 from <u>https://www.youtube.com/watch?v=eCw8hJ_GD6w</u>.

³⁸ Ibid.

³⁹ "Mission Cultural Center," Notice in the *San Francisco Chronicle*, October 9, 1977.

⁴⁰ Sally Harms, "Where to Find Alternative Art," San Francisco Examiner, November 30, 1980.

⁴¹ "The Loon's Rage," Notice in the San Francisco Chronicle, November 25, 1977.

⁴² "Gallery," Notice in the San Francisco Chronicle, December 6, 1977.

⁴³ "Mission Cultural Center," Notice in the San Francisco Chronicle, December 11, 1977.

⁴⁴ "Spring Concert," Notice in the *San Francisco Chronicle*, February 5, 1978.

San Francisco, California County and State

Mission Cultural Center's programming was diverse, and a common thread was the Third World identification with the indigenous and the oppressed. Alejandro Murguía recalls that, "It was political times, not just in the U.S. but throughout Latin America, and I think the Mission and the Mission Cultural Center reflected that historical moment." In October 1978, a number of community groups participated in the "International Day of Solidarity with American Indians" as an alternative to Columbus Day. The event was hosted by MCC, and included speakers from the Palestine Liberation Organization, the struggle in Nicaragua, the International Indian Treaty Council, and the Zimbabwe African National Union.⁴⁵ Columbus Day was also increasingly celebrated as *El Día de la Raza* (the Day of the Race). Here the word "race" has a larger connotation, referring to an extended community of people bound by shared cultural traits. It downplays associations with Columbus and instead honors both the difficulties and triumphs association with the melding of indigenous and European cultures.

The early years of MCC included regular programming featuring members of the Mission District's vibrant Chicano/Latino literary community. Latino writers played a critical role in the founding the center, and poets such as Alejandro Murguía, Raul Salinas, Nina Serrano, and Roberto Vargas—who had previously served as assistant director of the Neighborhood Arts Program. Numerous publications were also published from MCC's third floor. These included *Tin-Tan*, founded circa 1974 to address the lack of print publications "dedicated to the concerns of Mexican-Americans and the cultural heritage and artistic production of most interest to the community."⁴⁶ The paper was published by Editorial Pocho-Ché, an organization founded in 1968 to support Latino writers and artists. *Tin Tan* is credited as being the first Chicano journal to promote a pan-Latin approach to Latino concerns and embrace an international perspective.

Other publications produced at MCC included *El Tecolote, El Pulgarcito*, and *La Gaceta Sandinista*.⁴⁷ The latter was led by Roberto Vargas and dedicated to publishing news about the civil war in Nicaragua. Vargas had earlier formed the Nicaraguan Civic Committee, which raised funds for the Nicaraguan rebels. Numerous demonstrations were held, and the BART plaza at 24th Street became known as "Plaza Sandino," after Nicaraguan revolutionary hero, Augusto Sandino. Vargas eventually went to Nicaragua to assist in the fighting.

MCC also contributed significantly to the development of Latino musical talent in San Francisco. The Music Committee, whose founding members included Guillermo Guillén, Luis Medina, Mario and Carlos Gallardo, and John Santos, began offering music classes and performing benefit concerts. Some of the first classes to be offered included music ensemble, musical theory, piano, and percussion. In addition, the center provided space for local musical groups to practice and perform. An artist-in-residence program was also inaugurated, attracting talents such as

⁴⁵ "Alternative celebration of Columbus Day," *Synapse*, The UCSF Student Newspaper, October 12, 1978.

⁴⁶ International Center for the Arts of the Americas at the Museum of Fine Arts, Houston, "How Come Tin-Tan," retrieved April 9, 2018 from:

https://icaadocs.mfah.org/icaadocs/THEARCHIVE/FullRecord/tabid/88/doc/1127459/language/en-US/Default.aspx. ⁴⁷ Cordova, *The Heart of the Mission*, 168.

San Francisco, California County and State

Francisco Tovar and Carlos Federico to collaborate with the center's musicians and help develop coursework. $^{\rm 48}$

Popular local salsa bands and international musicians and groups from throughout Latin America performed at MCC. John Santos recalled that:

For me, the early days of the Mission Cultural Center for Latino Arts (the mid-70s) were filled with hope, growth and great memories. It was exciting to witness the magical conversion of a furniture store, that I walked by countless times in my youth, into a thriving cultural hub. I feel the Mission Cultural Center to be a sacred space of special meaning for those of us born in the Mission. It instantly became the place to be, with its mystical confluence of local and emigrating spirits, Latin American solidarity, and unbridled creativity. It was a mini artistic democracy in which we could all play a part.⁴⁹

Over the years, Santos led numerous groups that either practiced or performed at MCC including: *Típica Cienfuegos* (1970s), *Grupo Tambor Cubano* (1970s), and *Orquesta Batachanga* (early 1980s). Other popular ensembles including *Orquesta René del Mar*, *Salsa Caliente*, and *Combo Mestizo* regularly performed at MCC.⁵⁰ Santos states that "There was music everywhere in the Mission and the MCCLA was ground zero."⁵¹

One of the most important developments at the center was the creation of its graphic arts department. Known as Mission Gráfica, the department was led by founders and directors Rene Castro and Jos Sanchez. Castro received his training in Chile, while Sanchez studied in New York. Both saw their mission as one "to raise the aesthetic level of political posters."⁵²

Mission Gráfica was part of a statewide movement of Chicano/Latino graphic arts that included Self Help Graphics & Art in Los Angeles, Centro Cultural de la Raza in San Diego, the Royal Chicano Air Force in Sacramento, and Galería de la Raza and La Raza Silkscreen Center/La Raza Graphics in San Francisco. Art historian Tomás Ybarra-Frausto, explains the significance of the Latino graphic arts movement:

Latino image-makers assumed major status as visual educators and memory keepers. The graphic arts, especially posters, were significant for mobilization and indoctrination of the goals of cultural reclamation. Similar to mural collectives, Latino graphic artists organized themselves into *talleres* (workshops) to expand graphic traditions from ancestral cultures.⁵³

⁴⁸ Carlos Cordova, *Draft San Francisco Latino Historic Context Statement*, 2016.

⁴⁹ John Santos, "Tales of the Early Days," *Corazon del Barrio: MCCLA Magazine 35th Anniversary Issue*, Issue #3, March 2013, 23, retrieved June 10, 2016 from <u>https://missionculturalcenter.org/mccla-magazine-35th-anniversary-issue-text-version/#23</u>.

⁵⁰ Cordova, Draft San Francisco Latino Historic Context Statement.

⁵¹ Santos.

⁵² "Social Conduct: Mission Grafica," North Mission News, January 1987.

⁵³ Ybarra-Frausto, 153.

San Francisco, California County and State

Mission Gráfica served as a vital training ground for artists in silk-screening, screen printing, etching, and woodblock printing. These artists hailed not just from San Francisco, and Mission Gráfica built an international reputation. Rene Castro states that artists from around the world were especially welcomed by Mission Gráfica and left "one of the most fascinating portfolios generated in our artistic community."⁵⁴

By the early 1980s, the Mission District had emerged as the epicenter of the city's mural movement. As observed by art historian Tomás Ybarra-Frausto, muralism symbolized community spirit:

Muralism was one of the most widely known visual art forms that arose out of the Chicano movement. It was partially a result of the desire to create "a true people's art" that was widely "public, monumental and accessible to the common people," and initially drew its inspiration from La Causa, or the farm workers' struggle. Murals were a vehicle for reclaiming Latino history and for telling a side of the story of Chicano life and politics that the mainstream media did not cover.⁵⁵

In 1982, Guatemalan-born artist Carlos Loarca, with assistance from Betsie Miller and Manuel Villamor, painted *Spirit of the Arts*, a 3,700-square-foot mural on the center's Mission Street façade. The mural was designed to illustrate the many cultural activities occurring inside the building, while simultaneously acknowledging the center's cultural inheritance of pre-Columbian Latin American cultural traditions. At the time of its painting, the mural was intended to bridge the vibrant cultures between established and new immigrants in the Mission District. The creation of the mural was documented in *Anatomy of a Mural* (1982), an award-winning documentary film by Rick Goldsmith. In 2016, MCC launched a fundraising effort for restoration of the mural through its *Puentes Project*. This mural was restored under the direction of Loarca and Miller-Kusz in 2017.⁵⁶

Latino street festivals and celebrations were also fast gaining in popularity during this period. Among the most prominent was *Carnaval*, inspired by the carnival traditions of Latin America and the Caribbean. MCC played an important role in the founding of *Carnaval*. Beginning in 1977, a series of a series of music and dance workshops organized by Panamanian dance teacher Adela Chu, Gloria Toolsie and her Review, percussionist Marcus Gordon, Connie Williams, Martha Estrella, and others were held in the recently opened Mission Cultural Center. These led to the West Coast Caribbean Association's 1977 "Carnival" celebration held at the Western Addition Cultural Center.

The first *Carnaval* festival in the Mission District took place at Precita Park in February 1979 and included several hundred musicians and dancers parading around the park inviting the

⁵⁴ Cordova, *The Heart of the Mission*, 121.

⁵⁵ National Register of Historic Places, *Latinos in Twentieth Century California*, Multiple Counties, California, National Register #64501239, Amended 2020, Section E, Page 66.

⁵⁶ Lola M. Chavez, "Mission Cultural Center gets a makeover, *Mission Local*, April 5, 2017. Retrieved June 2, 2020 from: <u>https://missionlocal.org/2017/04/mission-cultural-center-gets-a-makeover/</u>.

San Francisco, California County and State

community to join them in the celebration.⁵⁷ In the following years, *Carnaval* moved to Dolores Park and then City Hall before becoming established along Harrison Street from 16th to 22nd Streets in the Mission District. MCC served as an anchor during the festival, staging performances and exhibits to complement the festivities. Likewise, the rapidly growing Día de los Muertos processions led by Galería de La Raza were supported by other Chicano and Latino arts organizations, including Mission Cultural Center.

Post-Period of Significance Funding Issues and Renovations (1984-1987)

Starting around 1980, public arts funding in California plummeted significantly. One of the root causes was Proposition 13, which steadily depleted property tax revenues. Between 1979 and 1980, the San Francisco Art Commission's budget was slashed from \$205,000 to \$71,000.⁵⁸ As a result, fundraising responsibilities were increasingly placed on San Francisco's nonprofit cultural centers. In 1984, the Arts Commission created agreements with the board of directors for each cultural center, transferring all programming responsibilities to the centers and moving staff from civil service to nonprofit payroll. Friends of the Mission Cultural Center (FMCC), the independent nonprofit that operated the center, was left with limited resources.

At the same time, MCC was in need of renovation. While the initial improvements had sufficed for the first few years, it was understood that "the building structure was inadequate and would eventually need renovation."⁵⁹ As early as 1980, the city began strictly enforcing fire safety requirements at MCC, limiting the total number of persons in the building to forty-nine.⁶⁰ Galería Museo was able to obtain special wavers for opening receptions. The *San Francisco Examiner* noted that, "The MCC is actively seeking funds from the city and charitable organizations so it can continue to serve the community." ⁶¹ Besides life/safety upgrades, the theater space needed improvements, and new office space and classrooms were also needed.

In 1983-1984 a new sprinkler system was installed. A second phase of renovations, budgeted at \$923,000, began in October 1984 and was allocated to building a stage, dressing rooms, and seismic improvements, as well as the installation of stairways and a few rooms on the upper floors. During the renovation, MCC took up temporary quarters at 2451 Harrison Street, where it continued to offer classes in dance, screen printing, drawing, and music.⁶²

Numerous problems emerged during the renovation, and the project was plagued by long delays. At a meeting of the Neighborhood Arts Program in August 1986, the members discussed issues such as insufficient electrical supply for the gallery space and *Mission Gráfica*, the lack of a bathroom on the second floor, difficulties installing a gas meter, and flooring repairs that had gone over budget.

⁵⁷ Caitlin Donohue. SF Carnaval: How it began and what it looks like 37 years later. 48 Hills Blog, retrieved April 11, 2018 from <u>http://48hills.org/2016/05/19/sf-carnaval-began-looks-like-37-years-later/.</u>

⁵⁸ Annie Nakao, "The heat's on in the Mission," San Francisco Examiner, August 13, 1980.

⁵⁹ Osorio.

⁶⁰ Annie Nakao, "The heat's on in the Mission."

⁶¹ Sally Harms, "Where to Find Alternative Art," San Francisco Examiner, November 30, 1980.

⁶² Jeff Kaliss, "City Struggling to Maintain Ethnic Art," *The Noe Valley Voice*, December 1986-January 1987, 8.

San Francisco, California County and State

After more than two years of renovations, MCC received its certificate of occupancy in February 1987. Mission Cultural Center director Oscar Maciel reported that the work had been shoddily done: the concrete was cracking, the floors sagged in places, and doors did not open and close properly.⁶³ Maciel stated that MCC had approached the city with a number of requests for the building renovation, including installation of an elevator, dance spaces for multiple classes, and the removal of pillars in the first floor theater space which blocked sightlines. Maciel claimed that the "meetings were merely 'tokens' and that community input was ignored."⁶⁴

MCC officials and other community members stated that they had been left with only the "shell" of a building. The theater space had no seating, rugs, or sufficient lighting. More troubling was that the seating capacity in the theater was limited to less than half its prior use, and capacity for the gallery remained at just forty-nine persons.⁶⁵ The building also still lacked an elevator. In response, the Neighborhood Arts Program director said that all that could be accomplished with the allocated money had been done.

Despite these difficulties, one of the first programs at the reopened center was the play *Loteria de Pasiones*, performed by El Teatro de la Esperanza February 20, 1987. The theater group originally formed by students at UC Santa Barbara around 1970 was primarily inspired by Luis Valdez's famous El Teatro Campesino, one of the first major Hispanic companies producing works primarily for Latino audiences. In 1986, El Teatro de la Esperanza relocated to San Francisco, specifically because they had been invited to make the Mission Cultural Center their home.⁶⁶

Much work remained to be done at MCC, and most classes were still being hosted at the center's temporary location on Harrison Street. MCC put out a community call to action asking for support and volunteers to assist with carpentry, painting, bookkeeping, and cleaning. To help finish the renovations, Carlos Santana engaged Mission Gráfica to design T-shirts and posters for an upcoming tour, with a portion of sales to be donated to MCC.⁶⁷ In June 1987, MCC also hosted a twenty-year retrospective of Santana's career as part of its official reopening. That same year, Mission Gráfica received an award from the San Juan Biennial in Puerto Rico, described as "the most important exposition of Latin America."⁶⁸

As late as January 1988, MCC was waiting on a grant from the Neighborhood Arts Program to install proper seating and carpeting for the cultural center.⁶⁹ Likewise, it was not until July 1988

⁶⁷ Albert Sgambati, "Cultural Center Controversy Continues," *North Mission News*, March 1987.

http://www.missionculturalcenter.org/MCCLA_New/about_us.html.

 ⁶³ Jeff Kaliss, "City Struggling to Maintain Ethnic Art," *The Noe Valley Voice*, December 1986-January 1987, 8.
 ⁶⁴ Ibid.

⁶⁵ Albert Sgambati, "Cultural Center Opens Or Does It?" North Mission News, February 1987, 3.

⁶⁶ Nancy Scott, "It's Moving Day for Little Theaters," San Francisco Chronicle, November 23, 1986, A-31.

⁶⁸ Mission Cultural Center for Latino Arts, "About Us," retrieved November 8, 2016.

⁶⁹ The Arts Commission of San Francisco, Neighborhood Arts Program, "NAP Committee Meeting January 21, 1988," 2.

San Francisco, California County and State

that \$297,000 in funding was secured for Phase III of the MCC renovation, which included installation of a passenger elevator and electrical upgrades.⁷⁰

Since 1987

Coinciding with the center's twenty-fifth anniversary in 1992, a new neon marquee was installed above the Mission Street entrance. In 1994, the graphics department was enhanced when La Raza Silkscreen Center/La Raza Graphics merged with MCC. The following year, the center's longstanding importance to San Francisco's Latino community was recognized by changing the center's name to Mission Cultural Center for Latino Arts.⁷¹

At the time, the center had an annual budget of around \$500,000, funded by the city's Grants for the Arts, the Haas Foundation, The Gap Foundation, the National Endowment for the Arts, and the California Arts Council. Carlos Santana also contributed \$12,000 each year to sponsor shows and classes. Fundraising remained a critical issue. In 1995, the MCC director was ousted amid personality disputes and accusations of financial mismanagement.⁷² More budget woes occurred in 2003, when the center's budget was cut nearly twenty percent, forcing the center to close one day a week amid reduced staff hours.⁷³

In 2007, the center celebrated its thirtieth anniversary with *30 Años de Amor y Chingasos*, (30 Years of Love and Punches). The name was suggested by Rene Yañez, a former director of the center, to describe the center's scrappy history. Then-director Jennie Rodriguez stated that: "We [the MCCLA] are organic. We were born and we developed. Sometimes we get sick and we either recover or we die. We're just trying to stay healthy and try to deal with *lo que verga* (what comes)."⁷⁴

The thirtieth anniversary celebrations included an awards gala honoring seven longtime supporters: Galería de la Raza (community organization), Tomasita Medal (cultural and artistic service); Jackeline Rago (music); Francisco Camplis and Danza Xitlalli (dance); Carlos Baron (spoken word); Michael Roman (visual arts), and Loco Bloco (youth group).

In its coverage of the event, the *San Francisco Chronicle* summed up the center's thirty-year history:

The Mission Cultural Center was born out of the idealism of the Chicano/Latino movement of the 1960s and early 1970s. Its purpose: to promote Latino cultural expression, awareness and growth of the Mission District in a manner that is accessible to the community at large.

⁷⁰ The Arts Commission of San Francisco, Neighborhood Arts Program, "NAP Committee Meeting 7/21/88," 1.

⁷¹ Susan Ferriss, "Cultural Center firings disputed," San Francisco Examiner, June 2, 1995, A-27.

⁷² Ibid.

⁷³ Chuy Varela," "30 years of Mission creativity," San Francisco Chronicle, September 1, 2007, E-3.

⁷⁴ Ibid.

San Francisco, California County and State

What it became was an incubator for political and artistic movements involved with literary magical realism, Nuevo Canto (Latin American New Song), Day of the Dead celebrations, Frida Kahlo, Che and indigenous self-determination. The center supported a muralist movement that splashed color on the walls and contributed silk-screen posters printed by Rene Castro, which are now prized collector's items.⁷⁵

Mission Cultural Center's Cultural Contributions

For more than four decades, Mission Cultural Center has provided space for artists and community members to create, perform, engage, learn, and grow. Its programs, events, and classes span the range of artistic endeavor, including theater, music, dance, visual and graphic arts, printing, poetry, literature, photography, and film.

Since its founding, Mission Cultural Center has exhibited and supported thousands of artists, including local artists working in the Mission District, as well as artists from South and Central America, the Caribbean, Europe, and Asia. The work of its graphics department is recognized as among the most significant Latino portfolios in the country.

Accomplished artists who produced work through Mission Gráfica include Rene Castro, Alfonso Maciel, Juana Alicia, Tirso Araiza, Harry Fonseca, Sal Garcia, Ester Hernandez, Nancy Hom, Irene Perez, Calixto Robles, Jos Sances, Herbert Siguenza, Eric Triantafillou, and Rene Yañez.

In 2014, a traveling exhibition of silkscreen prints from California's Latino printmaking communities, *Serigrafia*, featured several artists associated with Mission Gráfica. In 2015, thousands of historical silkscreen prints created by Mission Gráfica and La Raza Graphics were acquired by the California Ethnic and Multicultural Archives (CEMA) of the University of California, Santa Barbara Library Special Research Collections.

The center has also made tremendous impacts in the Latino performing arts field. The theater space served as home for El Teatro de la Esperanza, as well as performances by Teatro Latino and Teatro Campesino. The theater has also hosted world premieres of important Chicano/Latino works, such as *Heroes and Saints*, Cherrie Moraga's award-winning play about Mexican farmworkers of the San Joaquin Valley.⁷⁶ The theater was likewise used for programs by established Latino writers, poets, and filmmakers. Over the years, the dance department has organized performances and offered classes on Afro-Caribbean dance, Mexican Folklore, flamenco, and modern dance, among other styles.⁷⁷

From its founding, music has remained a vital cornerstone of the center's programming. Thousands of musicians have performed at the center, including popular local salsa bands and international groups from throughout Latin America. One of the most prominent musicians

⁷⁵ Varela.

 ⁷⁶ Mission Cultural Center for Latino Arts, *Corazon del Barrio: MCCLA Magazine 35th Anniversary Issue*, Issue #3, March 2013, 10, retrieved June 10, 2016 from <u>http://www.missionculturalcenter.org/MCCLA New/35th Intro.html</u>.
 ⁷⁷ Cordova, *Draft San Francisco Latino Historic Context Statement*.

San Francisco, California County and State

associated with the center is John Santos, recognized as one of the foremost exponents of Afro-Latin music in the United States. Nominated for five Grammys, he was also the recipient of Master/Apprentice grants from the National Association of Latino Arts and Cultures (NALAC) and the Alliance of California Traditional Arts (ACTA), the San Francisco Latino Heritage Arts Award, and the City and County, Legislature and Congressional Award 2012. Santos is also a member of the Latin Jazz Advisory Committee of the Smithsonian Institution.

The center has also steadily added social service programs. These include a multicultural after school program, programs for homeless youth living in shelters, and partnerships with local schools.⁷⁸ MCC has collaborated with organizations like Instituto Familiar de la Raza to promote AIDS/HIV awareness and prevention, as well as the National Institute of Art and Disabilities to provide space for disabled artists to create and exhibit artwork.⁷⁹

https://www.youtube.com/watch?v=eCw8hJ_GD6w&feature=youtu.be&list=UU3M5BbcTRyDeXFpTADd6fzQ.

⁷⁸ Mission Cultural Center for Latino Arts, "About Us."

⁷⁹ Mission Cultural Center for Latino Arts Multimedia Department, *The Founders: 25th Anniversary Video*, 2003, retrieved May 23, 2016 from

San Francisco, California County and State

9. Major Bibliographical References

Bibliography (Cite the books, articles, and other sources used in preparing this form.)

- Budhos, Marina T. Neighborhood Rhythms: 20 Years of the San Francisco Neighborhood Arts Program. San Francisco: Arts Commission of San Francisco, 1987. https://archive.org/stream/neighborhoodrhyt00budh#page/n0/mode/2up
- Cordova, Carlos. Draft San Francisco Latino Historic Context Statement, 2016.
- Cordova, Cary. *The Heart of the Mission, Latino Art and Politics in San Francisco*. Philadelphia: University of Pennsylvania Press, 2017.
- Godfrey, Brian. "Ethnic Identities and Ethnic Enclaves: The Morphogenesis of San Francisco's Hispanic Barrio." *Yearbook.* Conference of Latin Americanist Geographers, Vol. 11. 1985.

Herrera, Juan Felipe. "Mission Cultural Center Historical Essay," FoundSF. Excerpted from "Riffs on Mission District Raza Writers," in *Reclaiming San Francisco: History, Politics, Culture* (San Francisco: City Lights Books, 1998).

- Howell, Ocean. *Making the Mission Planning and Ethnicity in San Francisco*. Chicago: University of Chicago Press, 2015.
- Kaliss, Jeff. "City Struggling to Maintain Ethnic Art," *The Noe Valley Voice*, December 1986-January 1987.
- Lammers, Jonathan and Carlos Cordova. Nuestra Historia: San Francisco Latino Historic Context Statement, A project of the San Francisco Latino Historical Society, San Francisco Heritage, and the San Francisco Historic Preservation Fund Committee. Draft version: June, 2018.
- Mission Cultural Center. "About Us." http://www.missionculturalcenter.org/MCCLA_New/about_us.html
- Mission Cultural Center for Latino Arts. *Corazon del Barrio: MCCLA Magazine 35th Anniversary Issue*, Issue #3, March 2013. <u>http://www.missionculturalcenter.org/MCCLA_New/35th_Intro.html</u>
- Mission Cultural Center for Latino Arts Multimedia Department. *The Founders:* 25th *Anniversary Video*, 2003. <u>https://www.youtube.com/watch?v=eCw8hJ_GD6w.</u>

San Francisco, California County and State

National Association of Latino Arts and Cultures. Latino Arts and Cultural Organizations in the United States: A Historical Survey and Current Assessment. San Antonio: NALAC, 1998.

National Register of Historic Places. *Latinos in Twentieth Century California*. Multiple Counties, California. National Register #64501239, Amended 2020.

Osorio, Gilberto. "Fight For A Mission Cultural Center," El Tecolote, July 1976.

Santos, John. "Tales of the Early Days," *Corazon del Barrio: MCCLA Magazine 35th Anniversary Issue*, Issue #3, March 2013, 23. <u>https://missionculturalcenter.org/mccla-magazine-35th-anniversary-issue-text-version/#23</u>.

- Summers Sandoval, Tomás F. Jr., *Latinos at the Golden Gate*. Chapel Hill: University of North Carolina Press, 2013.
- San Francisco Arts Commission. "Deep Roots 07: Alejandro Murguia." San Francisco: Deep Roots Podcast. September 10, 2012. http://www.sfartscommission.org/CAE/podcasts/2012/09/10/deep-roots-07-alejandromurguia/.

Tobar, Hector. "Uncertain Future Plagues MCC," El Tecolote, September 1986.

Varela, Chuy. "30 years of Mission creativity." San Francisco Chronicle, September 1, 2007.

- Ybarra-Frausto, Tomás. "A Panorama of Latino Arts." In *American Latinos and the Making of the United States: A Theme Study*. National Park System Advisory Board and American Latino Scholars Expert Panel: 2013.
- Zarate, Christina. *Dia de Los Muertos: A User's Guide*. Washington D.C.: Program of Latino History and Culture at the Smithsonian National Museum of American History. <u>http://latino.si.edu/dayofthedead/DODManual.pdf</u>.

Previous documentation on file (NPS):

- _____ preliminary determination of individual listing (36 CFR 67) has been requested
- _____ previously listed in the National Register
- _____previously determined eligible by the National Register
- designated a National Historic Landmark
- _____ recorded by Historic American Buildings Survey #_____
- _____recorded by Historic American Engineering Record # _____
- _____ recorded by Historic American Landscape Survey # _____

Primary location of additional data:

_____ State Historic Preservation Office

____ Other State agency

Federal agency

<u>X</u> Local government

_____ University

____ Other

Name of repository: <u>San Francisco Planning Department</u>

Historic Resources Survey Number (if assigned): ____

10. Geographical Data

Acreage of Property <u>less than one acre</u>

Latitude/Longitude Coordinates

Datum if other than WGS84:_____ (enter coordinates to 6 decimal places) 1. Latitude: 37.750981 Longitude: -122. 418613

Verbal Boundary Description (Describe the boundaries of the property.)

The building occupies the entirety of San Francisco lot 007, in block 6516 (**Figure 3**). As recorded by the San Francisco Assessor-Recorder, this lot is L-shaped and includes 60.75 feet of frontage on Mission Street (eastern boundary). From Mission Street, the southern lot line runs 117.5 feet west to Osage Alley. The lot then runs 125.75 feet north along Osage Alley, before turning back east for 42.417 feet. It then runs south for 65 feet before turning east for 75.083 to the point of beginning at Mission Street.

Boundary Justification (Explain why the boundaries were selected.)

The selected boundaries encompass the whole of the block and lot on which the building stands. The building occupies the entirety of the lot.

11. Form Prepared By

name/title: Jonathan Lammers and Desiree Aranda		
organization: <u>on behalf of San Francisco Heritage</u>		
street & number: 2007 Franklin Street		
tity or town: San Franciscostate: CAzip code: 94109		
e-mail: mbuhler@sfheritage.org_Mike Buhler, President & CEO, San Francisco Heritage_		
elephone: <u>(415) 441-3000 x15</u>		
date: October 2016; Revised January 2017, July 2020, August 2020		

Additional Documentation

Submit the following items with the completed form:

- Maps: A USGS map or equivalent (7.5 or 15 minute series) indicating the property's location.
- **Sketch map** for historic districts and properties having large acreage or numerous resources. Key all photographs to this map.
- Additional items: (Check with the SHPO, TPO, or FPO for any additional items.)

Photographs

Submit clear and descriptive photographs. The size of each image must be 1600x1200 pixels (minimum), 3000x2000 preferred, at 300 ppi (pixels per inch) or larger. Key all photographs to the sketch map. Each photograph must be numbered and that number must correspond to the photograph number on the photo log. For simplicity, the name of the photographer, photo date, etc. may be listed once on the photograph log and doesn't need to be labeled on every photograph.

Photo Log

Name of Property:	Mission Cultural Center
City or Vicinity:	San Francisco
County:	San Francisco
State:	California
Photographer:	Mike Buhler
Date Photographed:	July 2020

Description of Photograph(s) and number, include description of view indicating direction of camera:

1 of 25 Primary façade, general view west from Mission Street 2 of 25 Primary facade, view northwest along Mission Street 3 of 25 Primary façade, view southwest along Mission Street 4 of 25 View southwest of storefront and mural 5 of 25 View of primary entry at north end of the first floor 6 of 25 View of mural on the north facade 7 of 25 Mural on the south facade 8 of 25 View north along Osage Alley showing the west façade

San Francisco, California County and State

- 9 of 25 View south along Osage Alley showing the freight entry and west façade
- 10 of 25 Lobby, view north
- 11 of 25 North end of lobby, view west of mural adjacent to ticketing area at north end
- 12 of 25 South end of lobby, view west of mural and entry to theater
- 13 of 25 Theater, view west from seating area to stage
- 14 of 25 Theater, view east from stage to seating area
- 15 of 25 View west of stairs to Galería Museo and offices, rising from north end of lobby
- 16 of 25 Galería Museo, view southwest
- 17 of 25 Inty-Raymi Gallery, view west
- 18 of 25 Studio A, view northwest
- 19 of 25 Studio B, view northwest
- 20 of 25 Studio C, view southeast
- 21 of 25 Studio D, view south
- 22 of 25 Studio E, view north
- 23 of 25 Textile Studio, view east
- 24 of 25 Mission Gráfica, view north
- 25 of 25 Printing Room, view south

Paperwork Reduction Act Statement: This information is being collected for applications to the National Register of Historic Places to nominate properties for listing or determine eligibility for listing, to list properties, and to amend existing listings. Response to this request is required to obtain a benefit in accordance with the National Historic Preservation Act, as amended (16 U.S.C.460 et seq.).

Estimated Burden Statement: Public reporting burden for this form is estimated to average 100 hours per response including time for reviewing instructions, gathering and maintaining data, and completing and reviewing the form. Direct comments regarding this burden estimate or any aspect of this form to the Office of Planning and Performance Management. U.S. Dept. of the Interior, 1849 C. Street, NW, Washington, DC.