

MEMO

Memo to the Planning Commission

HEARING DATE: JUNE 25, 2020 CONTINUED FROM APRIL 30, 2020 AND JUNE 11, 2020

DATE:	June 18, 2020
TO:	Planning Commission
FROM:	Linda Ajello Hoagland, Planner 2018-011904CUA
RE:	5500 Mission Street Update (Case No. 2018-012065CUA)

BACKGROUND

On June 11, 2020, at the request of the Project Sponsor, the Planning Commission continued the Conditional Use Authorization for 5500 Mission Street to the public hearing on June 25, 2020, to allow the Project Sponsor additional time to review the Project with the Supervisor Safai's Office and make any necessary revisions. The Project Sponsor has since submitted revised plans, as follows:

- Residential Care Facility for the Elderly (RCFE) (Floors 1-3):
 - Increase from 72 beds to 73 beds; and
 - increase number of restrooms on each floor so each restroom is shared by more than two residents.

Attachments:

- Draft Motion
- Updated Plans

1650 Mission St. Suite 400 San Francisco, CA 94103-2479

Reception: 415.558.6378

Fax: 415.558.6409

Planning Information: **415.558.6377**



SAN FRANCISCO PLANNING DEPARTMENT

Planning Commission Revised Draft Motion

HEARING DATE: JUNE 25, 2020

CONTINUED FROM APRIL 30, 2020 AND JUNE 11, 2020

1650 Mission St. Suite 400 San Francisco, CA 94103-2479

Reception: 415.558.6378

Fav

		Fax:
Record No.:	2018-012065CUA	415.558.6409
Project Address:	5500 MISSION STREET	
Zoning:	Excelsior Outer Mission Street (NCD) Neighborhood Commercial Zoning	Planning Binformation:
	District	415.558.6377
	40-X Height and Bulk District	
Block/Lot:	7066/036, 001G, 001H, & 001I	
Project Sponsor:	Jeremy Schaub, Schaub Ly Architects, Inc.	
	1390 9th Avenue, Suite 210	
	San Francisco, CA 94122	
Property Owner:	Tommy Lee, Merced Care	
	San Francisco, CA 94112	
Staff Contact:	Linda Ajello Hoagland, AICP – (415) 575-6823	
	linda.ajellohoagland@sfgov.org	

ADOPTING FINDINGS RELATING TO A CONDITIONAL USE AUTHORIZATION PURSUANT TO PLANNING CODE SECTIONS 121.2 AND 303, TO ALLOW A NON-RESIDNTIAL USE GREATER THAN 5,999 SQUARE FEET FOR A PROJECT THAT WOULD DEMOLISH AN EXISTING 2,750 SQUARE FOOT INDUSTRIAL BUILDING, LOT MERGER AND NEW CONSTRUCTION OF A FOUR-STORY, 40-FT TALL, MIXED-USE BUILDING (APPROXIMATELY 28,341 SQUARE FEET) WITH A 73 BED RESIDENTIAL CARE FACILITY FOR THE ELDERLY ON THE FIRST THREE FLOORS, 8 GROUP HOUSING ROOMS (11 BEDS) AND ONE MANAGER'S UNIT ON THE FOURTH FLOOR, 888 SQUARE FEET OF GROUND FLOOR RETAIL, 1 VAN ACCESSIBLE OFF-STREET PARKING SPACE, AND FOUR CLASS 1 AND 6 CLASS 2 BICYCLE PARKING SPACES LOCATED AT 5500 MISSION STREET, LOTS 036, 001H, 001I AND 001G IN ASSESSOR'S BLOCK 7066, WITHIN THE EXCELSIOR OUTER MISSION STREET NEIGHBORHOOD COMMERCIAL ZONING DISTRICT AND A 40-X HEIGHT AND BULK DISTRICT, AND ADOPTING FINDINGS UNDER THE CALIFORNIA ENVIRONMENTAL QUALITY ACT.

PREAMBLE

On February 15, 2019, Jeremy Schaub of Schaub Ly Architects, Inc. (hereinafter "Project Sponsor") filed Application No. 2018-012065CUA (hereinafter "Application") with the Planning Department (hereinafter "Department") for a Conditional Use Authorization to construct a new four-story, 40-ft tall, mixed-use building with a 73 bed residential care facility for the elderly, 8 group housing rooms (11 beds) and one manager's unit and 888 square feet of ground floor commercial (hereinafter "Project") at 5500 Mission Street, Block 7066 Lots 036, 001G, 001H, & 001I (hereinafter "Project Site").

On April 30, 2020, the San Francisco Planning Commission (hereinafter "Commission") conducted a duly noticed public hearing at a regularly scheduled meeting on Conditional Use Authorization Application No.

2018-012065CUA. At that Public Hearing, the Planning Commission continued the Project to the Public Hearing on June 11, 2020.

On June 11, 2020, the San Francisco Planning Commission (hereinafter "Commission") conducted a duly noticed public hearing at a regularly scheduled meeting on Conditional Use Authorization Application No. 2018-012065CUA.

The Planning Department Commission Secretary is the custodian of records; the File for Record No. 2018-012065CUA is located at 1650 Mission Street, Suite 400, San Francisco, California.

The Commission has heard and considered the testimony presented to it at the public hearing and has further considered written materials and oral testimony presented on behalf of the applicant, Department staff, and other interested parties.

MOVED, that the Commission hereby authorizes the Conditional Use Authorization as requested in Application No. 2018-012065CUA, subject to the conditions contained in "EXHIBIT A" of this motion, based on the following findings:

FINDINGS

Having reviewed the materials identified in the preamble above, and having heard all testimony and arguments, this Commission finds, concludes, and determines as follows:

- 1. The above recitals are accurate and constitute findings of this Commission.
- 2. **Project Description.** The Project includes demolition of an existing single-story 2,750 square foot industrial building, lot merger and construction of a new 28,341 square feet, 40-foot-tall, 4-story building with ground floor retail, a residential care facility for the elderly (RCFE) on the first three floors and group housing on the fourth floor. The Project would include 73 RCFE beds for ambulatory and non-ambulatory patients, 8 group housing rooms (11 beds), one manager's unit and 888 square feet of ground floor retail. A total of 2,980 square feet of common open space would be provided through a combination of a rear yard deck and a roof deck. Four Class 1 and six Class 2 bicycle parking spaces would be provided. One ADA compliant van accessible off-street parking space would be provided.
- 3. Site Description and Present Use. The Project is located on four lots (with a lot area of approximately 9,158 square feet), which have approximately 110-ft of frontage along Foote Avenue and approximately 80-ft of frontage along Mission Street. The Project Site contains a single-story, 2,750 square foot industrial building. The Project site is currently vacant and was most recently occupied by an automotive repair shop.
- 4. **Surrounding Properties and Neighborhood.** The Project Site is located within the Excelsior Outer Mission NCD Zoning District. The immediate context is mixed in character with residential, commercial and automotive uses. The immediate neighborhood includes two-story single-family residential development to the north and northwest and two-to-three-story mixed-use buildings

along Mission Street to the south, southwest and southeast. Other zoning districts in the vicinity of the project site include RH-1 (Residential-House, One Family) and P (Public).

- 5. **Public Outreach and Comments.** To date, the Department has received correspondence from 1 person expressing concerns about parking.
- 6. **Planning Code Compliance.** The Commission finds that the Project is consistent with the relevant provisions of the Planning Code in the following manner:
 - A. **Permitted Uses in Excelsior Outer Mission NCD Zoning District.** Planning Code Section 720 states that institutional, retail and residential uses are permitted within the Excelsior Outer Mission NCD Zoning District.

The Project would construct a four-story, mixed-use building with a 73-bed residential care facility for the elderly, an 8 room (11-bed) group housing facility with a manager's unit and 888 square feet of ground floor retail and, therefore complies with Planning Code Section 720.

B. **Non-Residential Use Size.** Per Planning Code Section 121.2, non-residential uses 6,000 square feet or greater in the Excelsior Outer Mission NCD require Conditional Use Authorization.

The Project includes a 17,502 square foot residential care facility for the elderly (RFCE), which is a non-residential use, therefore a Conditional Use Authorization is required (see below).

C. Rear Yard. Planning Code Section 134 requires a minimum rear yard equal to 25 percent of the total lot depth of the lot to be provided at the second story and at each succeeding level or story of the building, and at the first story if it contains a dwelling unit.

The Project site has an average depth of approximately 108 feet $10\frac{3}{4}$ inches with a required rear yard of 27 feet $2\frac{1}{2}$ inches at the second level and each succeeding level. The Project proposes 22 feet $2\frac{1}{2}$ inches and therefore does not comply with Planning Code Section 134 (see Case 2018-012065VAR).

D. **Usable Open Space.** For residential uses, Planning Code Sections 135 and 720 requires 80 square feet of usable open space per dwelling unit if private, or 100 square feet if common. For group housing, the minimum amount of usable open space provided for each bedroom shall be one-third the amount required for a dwelling unit.

The Project provides approximately 2,980 square feet of common open space via a second-floor rear yard deck and a roof deck. The common open space provided exceeds the minimum required; therefore, the Project complies with Planning Code Sections 135 and 720.

E. **Dwelling Unit Exposure.** Per Planning Code Section 140, for group housing projects, either each bedroom or at least one interior common area that meets the 120-square foot minimum superficial floor area requirement of Section 503 of the Housing Code shall include windows that face directly onto a public street, public alley at least 20-feet in width, side yard at least 25 feet in width or rear yard meeting the requirements of the Code.

The Project includes at least one common area that opens onto Mission Street that meets the superficial floor area requirement of Section 503 and seven of the eight group housing bedrooms and the manager's unit have exposure on Mission Street, Foote Avenue and the code-compliant rear yard. Therefore, the Project complies with Planning Code Section 140.

F. **Off-Street Parking.** Planning Code Section 151.1 does not require off-street parking for residential and non-residential uses. For group housing, a maximum of up to one off-street parking space for each three bedrooms or for each six beds, whichever results in the greater requirement, plus one for the manager's dwelling unit is allowed, and up to one car for each ten beds in a residential care facility.

The Project includes one off-street, van accessible parking space and, therefore, complies with Planning Code Section 151.1.

G. **Off-Street Freight Loading.** Planning Section 152 of the Planning Code requires zero off-street freight loading space for retail sales and service and industrial uses between 0 and 10,0000 square feet of occupied floor area or use and all other uses between 0 and 100,000 square feet of occupied floor area or use.

The Project includes approximately 888 square feet of retail, 17,502 square feet of RCFE and 6,578 square feet of group housing and no off-street freight loading. Therefore, the Project complies with Planning Code Section 152.

H. **Bicycle Parking.** Planning Code Section 155.2 requires one Class 1 bicycle parking space for every four group housing beds, none for residential care facilities and one for every 7,500 square feet of occupied floor area for retail sales and service uses. Two Class 2 bicycle parking spaces are required for every than 100 group housing beds, two per every 50 units or beds in a residential care facility, and two for every 2,500 square feet of occupied floor area for retail sales and service uses.

The Project includes eleven group housing beds, 73 RCFE beds and 888 square feet of retail. The Project will provide four Class 1 bicycle parking spaces and six Class 2 bicycle parking spaces. Therefore, the Project complies with Planning Code Section 155.2.

I. **Height.** Planning Code Section 260 requires that all structures be no taller than the height prescribed in the subject height and bulk district. The proposed Project is located in a 40-X Height and Bulk District, with a 40-foot height limit.

The Project proposes a building that will be 40 feet in height, and, therefore complies with the Planning Code and the Height and Bulk District.

J. **Child Care Requirements for Residential Projects**. Planning Code Section 414A requires that any project with at least one net new group housing facility or residential care facility shall comply with the imposition of the Residential Child Care Impact Fee requirement.

The Project proposes new construction of a building that results in 6,578 square feet of group housing and a residential care facility. Therefore, the Project is subject to the Residential Child Care Impact Fee and must comply with the requirements outlined in Planning Code Section 414A.

K. **Transportation Demand Management (TDM) Plan.** Pursuant to Planning Code Section 169 and the TDM Program Standards, the Project shall finalize a TDM Plan prior Planning Department approval of the first Building Permit or Site Permit. As currently proposed, the Project must achieve a target of 13 points.

The Project submitted a completed Environmental Evaluation Application after January 1, 2018. Therefore, the Project must only achieve 100% of the point target established in the TDM Program Standards. As currently proposed, the Project will achieve its required 13 points through the following TDM measures:

Residential Care Facility Use:

- Parking Supply (Option J)
- Bicycle Parking (Option B)
- Delivery Supportive Amenities

Residential (Group Housing) Use:

- Parking Supply (Option K)
- 7. **Conditional Use Findings.** Planning Code Section 303 establishes criteria for the Planning Commission to consider when reviewing applications for Conditional Use authorization. On balance, the project complies with said criteria in that:
 - A. The proposed use or feature, at the size and intensity contemplated and at the proposed location, will provide a development that is necessary or desirable for, and compatible with, the neighborhood or the community.

The use and size of the Project is compatible with the surrounding neighborhood. The proposal would demolish an existing, 2,750 square foot, industrial building most recently used as an auto repair facility. The new building will contain approximately 888 square feet of ground floor retail, a 17,502 square foot residential care facility for the elderly and 11 group housing beds. The siting of the new building will be in conformity with the requirements of the Planning Code and consistent with the objectives of the Residential Design Guidelines. Overall, the construction of the new residential care facility and group housing is necessary and compatible with the surrounding neighborhood and the larger City.

B. The proposed project will not be detrimental to the health, safety, convenience or general welfare of persons residing or working in the vicinity. There are no features of the project that could be detrimental to the health, safety or convenience of those residing or working the area, in that:

(1) Nature of proposed site, including its size and shape, and the proposed size, shape and arrangement of structures;

The Project includes a four-story massing along the street, which is appropriate given the context of the surrounding neighborhood. The proposed building provides a rear setback, which helps to sculpt the building to minimize impacts and remain compatible with the neighborhood's two- to-three-story buildings.

(2) The accessibility and traffic patterns for persons and vehicles, the type and volume of such traffic, and the adequacy of proposed off-street parking and loading;

The Project would not adversely affect public transit in the neighborhood. The Project is located on a Transit Preferential Street and is located on the 14, 14R, 14X and 88 MUNI Transit lines. The Project includes one off-street ADA compliant van accessible parking space. The close proximity to mass transit is anticipated to encourage residents, employees and visitors to use alternate modes of transportation.

(3) The safeguards afforded to prevent noxious or offensive emissions such as noise, glare, dust and odor;

The Project will comply with Title 24 standards for noise insulation. The Project will also be subject to the standard conditions of approval for lighting and construction noise. Construction noise impacts would be less than significant because all construction activities would be conducted in compliance with the San Francisco Noise Ordinance (Article 29 of the San Francisco Police Code, as amended May 2014). The SF Board of Supervisors approved the Construction Dust Control Ordinance (Ordinance 176-08, effective July 30, 2008) with the intent of reducing the quantity of dust generated during site preparation, demolition and construction work in order to protect the health of the general public and of on-site workers, minimize public nuisance complaints, and to avoid orders to stop work by the Department of Building Inspection. Therefore, the Project would be required to follow specified practices to control construction dust and to comply with this ordinance. Overall, the Project is not expected to generate dust or odor impacts.

(4) Treatment given, as appropriate, to such aspects as landscaping, screening, open spaces, parking and loading areas, service areas, lighting and signs;

The Project will provide the required number of street trees and bicycle parking along the publicrights-of-way.

(5) That the use as proposed will comply with the applicable provisions of the Planning Code and will not adversely affect the General Plan.

The Project is requesting a rear yard variance (Planning Code Section 134), but complies with all other relevant requirements and standards of the Planning Code and is consistent with objectives and policies of the General Plan as detailed below.

(6) That the use as proposed would provide development that is in conformity with the purpose of the applicable Neighborhood Commercial District.

The Project is consistent with the stated purpose of Excelsior Outer Mission Street NCD in that the retail use is located on the ground floor and will provide a needed service in the neighborhood and creates a new group housing use.

- 8. **Non-Residential Use Size in NC District Findings.** In addition to the criteria of Section 303(c) of this Code, the Commission shall consider the extent to which the following criteria are met:
 - (1) The intensity of activity in the district is not such that allowing the larger use will be likely to foreclose the location of other needed neighborhood-servicing uses in the area.

The residential care facility is an institutional healthcare use and, due to the nature of the use, will not foreclose the location of other needed neighborhood-serving uses.

(2) The proposed use will serve the neighborhood, in whole or in significant part, and the nature of the use requires a larger size in order to function.

While a residential care facility is a non-residential use, it is similar in that it provides room and board for elderly persons in need of 24-hour care and assistance. Due to the nature of the use, a larger space is needed in order to function. The Project will serve the neighborhood and City, in significant part.

(3) The building in which the use is to be located is designed in discrete elements which respect the scale of development in the district;

The building has been designed as a mixed-use building with ground floor retail and building lobbies/entrances which will respect the scale of development in the district.

9. **General Plan Compliance.** The Project is, on balance, consistent with the following Objectives and Policies of the General Plan:

HOUSING ELEMENT

Objectives and Policies

OBJECTIVE 1:

IDENTIFY AND MAKE AVAILABLE FOR DEVELOPMENT ADEQUATE SITES TO MEET THE CITY'S HOUSING NEEDS, ESPECIALLY PERMANENTLY AFFORDABLE HOUSING.

Policy 1.1

Plan for the full range of housing needs in the City and County of San Francisco, especially affordable housing.

Policy 1.10

Support new housing projects, especially affordable housing, where households can easily rely on public transportation, walking and bicycling for the majority of daily trips.

OBJECTIVE 4:

FOSTER A HOUSING STOCK THAT MEETS THE NEEDS OF ALL RESIDENTS ACROSS LIFECYCLES.

Policy 4.1

Develop new housing, and encourage the remodeling of existing housing, for families with children.

Policy 4.2

Provide a range of housing options for residents with special needs for housing support services.

Policy 4.4

Encourage sufficient and suitable rental housing opportunities, emphasizing permanently affordable rental units wherever possible.

Policy 4.5

Ensure that new permanently affordable housing is located in all of the City's neighborhoods, and encourage integrated neighborhoods, with a diversity of unit types provided at a range of income levels.

OBJECTIVE 11:

SUPPORT AND RESPECT THE DIVERSE AND DISTINCT CHARACTER OF SAN FRANCISCO'S NEIGHBORHOODS.

Policy 11.2

Ensure implementation of accepted design standards in project approvals.

Policy 11.3

Ensure growth is accommodated without substantially and adversely impacting existing residential neighborhood character.

Policy 11.4:

Continue to utilize zoning districts which conform to a generalized residential land use and density plan and the General Plan.

Policy 11.8

Consider a neighborhood's character when integrating new uses, and minimize disruption caused by expansion of institutions into residential areas.

The Project will provide 8 group housing rooms (11 beds) in a new, mixed-use building, that will replace a vacant industrial building and surface parking lot. The Project site is located on Mission Street, which has

easy access to public transit and will provide the required Class 1 bicycle parking spaces for the convenience of the residents and employees in the building.

RECREATION AND OPEN SPACE ELEMENT

Objectives and Policies

OBJECTIVE 2:

INCREASE RECREATION AND OPEN SPACE TO MEET THE LONG-TERM NEEDS OF THE CITY AND BY REGION

Policy 2.11:

Assure that privately developed residential open spaces are usable, beautiful, and environmentally sustainable.

OBJECTIVE 3: IMPROVE ACCESS AND CONNECTIVITY TO OPEN SPACE

Policy 3.6: Maintain, restore, expand and fund the urban forest.

The Project proposes two roof decks that have potential for planters and additional landscaping and will add to the urban forest with the addition of a new street trees.

TRANSPORTATION ELEMENT

Objectives and Policies

OBJECTIVE 24: IMPROVE THE AMBIENCE OF THE PEDESTRIAN ENVIRONMENT.

Policy 24.2:

Maintain and expand the planting of street trees and the infrastructure to support them.

Policy 24.4:

Preserve pedestrian-oriented building frontages.

The Project will install a new street trees along Mission Street and Foote Avenue. Frontages are designed with transparent glass and intended for active spaces oriented at the pedestrian level.

OBJECTIVE 28: PROVIDE SECURE AND CONVENIENT PARKING FACILITIES FOR BICYCLES.

Policy 28.1:

Provide secure bicycle parking in new governmental, commercial, and residential developments.

Policy 28.3:

Provide parking facilities which are safe, secure, and convenient.

The Project includes one ADA compliant off-street van parking space, 4 Class 1 and 2 Class 6 bicycle parking spaces in secure, convenient locations.

OBJECTIVE 34:

RELATE THE AMOUNT OF PARKING IN RESIDENTIAL AREAS AND NEIGHBORHOOD COMMERCIAL DISTRICTS TO THE CAPACITY OF THE CITY'S STREET SYSTEM AND LAND USE PATTERNS.

Policy 34.3:

Permit minimal or reduced off-street parking supply for new buildings in residential and commercial areas adjacent to transit centers and along transit preferential streets.

Policy 34.5:

Minimize the construction of new curb cuts in areas where on-street parking is in short supply and locate them in a manner such that they retain or minimally diminish the number of existing onstreet parking spaces.

The Project will provide one ADA compliant van accessible off-street vehicular park space, which complies with Planning Code Section 151.1. Additionally, the Project will remove large curb-cuts on both Mission Street and Foote Avenue and add one smaller, 10-foot wide curb-cut on Foote Avenue.

URBAN DESIGN

OBJECTIVE 1:

EMPHASIS OF THE CHARACTERISTIC PATTERN WHICH GIVES TO THE CITY AND ITS NEIGHBORHOODS AN IMAGE, A SENSE OF PURPOSE, AND A MEANS OF ORIENTATION.

Policy 1.2:

Recognize, protect and reinforce the existing street pattern, especially as it is related to topography.

Policy 1.3:

Recognize that buildings, when seen together, produce a total effect that characterizes the city and its districts.

The Project proposes demolition of an existing single-story, corrugated metal industrial building and surface parking area to construct a mixed-use, retail, residential and institutional health care use. Similar to other existing structures on the block-face, the new building proposes a ground floor retail with residential above.

The proposed façade and massing are compatible with the existing neighborhood character and development pattern, particularly because the proposed building is of a similar massing, width and height to the existing structures in the neighborhood. The ground floor retail use continues the pattern of existing mixed-use

buildings in the immediate area. The proposed façade and massing of the new building reflects the existing mixed architectural character, varying heights along the block face and will be in keeping with the neighborhood development pattern.

OBJECTIVE 2: CONSERVATION OF RESOURCES WHICH PROVIDE A SENSE OF NATURE, CONTINUITY WITH THE PAST, AND FREEDOM FROM OVERCROWDING.

Policy 2.6:

Respect the character of older development nearby in the design of new buildings.

The massing of the replacement buildings' main front façades has been designed to be compatible with the prevailing street wall heights. Although interpreted in a contemporary architectural style, the proposed building proportions and exterior materials have been selected to be compatible with the adjacent buildings and the immediate neighborhood character.

- 10. **Planning Code Section 101.1(b)** establishes eight priority-planning policies and requires review of permits for consistency with said policies. On balance, the project complies with said policies in that:
 - A. That existing neighborhood-serving retail uses be preserved and enhanced and future opportunities for resident employment in and ownership of such businesses be enhanced.

The Project site does not currently possess any neighborhood-serving retail uses. The Project provides ground floor retail, 11 new group housing beds and a residential care facility for the elderly, which will enhance the nearby retail uses by providing new residents, who may patron and/or own these businesses.

B. That existing housing and neighborhood character be conserved and protected in order to preserve the cultural and economic diversity of our neighborhoods.

The Project site does possess any existing housing. The Project would provide 11 new group housing beds, thus resulting in an overall increase in the neighborhood housing stock. Therefore, the Project would protect and preserve the cultural and economic diversity of the neighborhood.

C. That the City's supply of affordable housing be preserved and enhanced,

The Project does not currently possess any existing affordable housing. The Project will provide eight group housing rooms (dwelling units) with a total of 11 beds and one manager's unit. Therefore, the Project will increase the stock of affordable housing units in the City.

D. That commuter traffic not impede MUNI transit service or overburden our streets or neighborhood parking.

The Project Site is served by nearby public transportation options. The Project is located on a Transit Preferential Street and is located on the 14, 14R, 14X and 88 MUNI Transit lines. Future residents would be afforded proximity to a bus line. The Project also provides one off-street ADA compliant van accessible parking space and code-compliant bicycle parking.

E. That a diverse economic base be maintained by protecting our industrial and service sectors from displacement due to commercial office development, and that future opportunities for resident employment and ownership in these sectors be enhanced.

The Project does not include commercial office development. The Project would enhance opportunities for resident employment and ownership in retail sales and service sectors by providing for new group housing units, retail space and an institutional healthcare use (RCFE), which will increase the diversity of the City's housing supply (a top priority in the City) and provide new potential neighborhood-serving uses and employment opportunities.

F. That the City achieve the greatest possible preparedness to protect against injury and loss of life in an earthquake.

The Project will be designed and will be constructed to conform to the structural and seismic safety requirements of the Building Code. This proposal will not impact the property's ability to withstand an earthquake.

G. That landmarks and historic buildings be preserved.

Currently, the Project Site does not contain any City Landmarks or historic buildings.

H. That our parks and open space and their access to sunlight and vistas be protected from development.

The Project will have no negative impact on existing parks and open spaces. The height of the proposed structure is compatible with the established neighborhood development.

- 11. The Project is consistent with and would promote the general and specific purposes of the Code provided under Section 101.1(b) in that, as designed, the Project would contribute to the character and stability of the neighborhood and would constitute a beneficial development.
- 12. The Commission hereby finds that approval of the Conditional Use Authorization would promote the health, safety and welfare of the City.

DECISION

That based upon the Record, the submissions by the Applicant, the staff of the Department and other interested parties, the oral testimony presented to this Commission at the public hearings, and all other written materials submitted by all parties, the Commission hereby **APPROVES Conditional Use Authorization Application No. 2018-012065CUA** subject to the following conditions attached hereto as "EXHIBIT A" in general conformance with plans on file, dated June 17, 2020, and stamped "EXHIBIT B", which is incorporated herein by reference as though fully set forth.

APPEAL AND EFFECTIVE DATE OF MOTION: Any aggrieved person may appeal this Conditional Use Authorization to the Board of Supervisors within thirty (30) days after the date of this Motion. The effective date of this Motion shall be the date of this Motion if not appealed (after the 30-day period has expired) OR the date of the decision of the Board of Supervisors if appealed to the Board of Supervisors. For further information, please contact the Board of Supervisors at (415) 554-5184, City Hall, Room 244, 1 Dr. Carlton B. Goodlett Place, San Francisco, CA 94102.

Protest of Fee or Exaction: You may protest any fee or exaction subject to Government Code Section 66000 that is imposed as a condition of approval by following the procedures set forth in Government Code Section 66020. The protest must satisfy the requirements of Government Code Section 66020(a) and must be filed within 90 days of the date of the first approval or conditional approval of the development referencing the challenged fee or exaction. For purposes of Government Code Section 66020, the date of imposition of the fee shall be the date of the earliest discretionary approval by the City of the subject development.

If the City has not previously given Notice of an earlier discretionary approval of the project, the Planning Commission's adoption of this Motion, Resolution, Discretionary Review Action or the Zoning Administrator's Variance Decision Letter constitutes the approval or conditional approval of the development and the City hereby gives **NOTICE** that the 90-day protest period under Government Code Section 66020 has begun. If the City has already given Notice that the 90-day approval period has begun for the subject development, then this document does not re-commence the 90-day approval period.

I hereby certify that the Planning Commission ADOPTED the foregoing Motion on June 11, 2020.

Jonas P. Ionin Commission Secretary

AYES:

NAYS:

ABSENT:

ADOPTED: June 11, 2020

EXHIBIT A

AUTHORIZATION

This authorization is for a conditional use to allow the demolition of an existing industrial building, lot merger and new construction of a four-story, 40-ft tall, mixed-use building with a 73 bed residential care facility for the elderly, 8 group housing rooms (11 beds), one manager's unit and 888 square feet of ground floor commercial located at 5500 Mission Street, Block 7066, and Lot 036 pursuant to Planning Code Section(s) 121.2 and 303 within the Excelsior Outer Mission NCD Zoning District and a 40-X Height and Bulk District; in general conformance with plans, dated June 17, 2020, and stamped "EXHIBIT B" included in the docket for Record No. 2018-012065CUA and subject to conditions of approval reviewed and approved by the Commission on June 11, 2020 under Motion No. **XXXXXX**. This authorization and the conditions contained herein run with the property and not with a particular Project Sponsor, business, or operator.

RECORDATION OF CONDITIONS OF APPROVAL

Prior to the issuance of the building permit or commencement of use for the Project the Zoning Administrator shall approve and order the recordation of a Notice in the Official Records of the Recorder of the City and County of San Francisco for the subject property. This Notice shall state that the project is subject to the conditions of approval contained herein and reviewed and approved by the Planning Commission on June 11, 2020 under Motion No. **XXXXXX**.

PRINTING OF CONDITIONS OF APPROVAL ON PLANS

The conditions of approval under the 'Exhibit A' of this Planning Commission Motion No. **XXXXXX** shall be reproduced on the Index Sheet of construction plans submitted with the site or building permit application for the Project. The Index Sheet of the construction plans shall reference to the Conditional Use authorization and any subsequent amendments or modifications.

SEVERABILITY

The Project shall comply with all applicable City codes and requirements. If any clause, sentence, section or any part of these conditions of approval is for any reason held to be invalid, such invalidity shall not affect or impair other remaining clauses, sentences, or sections of these conditions. This decision conveys no right to construct, or to receive a building permit. "Project Sponsor" shall include any subsequent responsible party.

CHANGES AND MODIFICATIONS

Changes to the approved plans may be approved administratively by the Zoning Administrator. Significant changes and modifications of conditions shall require Planning Commission approval of a new Conditional Use authorization.

Conditions of Approval, Compliance, Monitoring, and Reporting

PERFORMANCE

1. **Validity.** The authorization and right vested by virtue of this action is valid for three (3) years from the effective date of the Motion. The Department of Building Inspection shall have issued a Building Permit or Site Permit to construct the project and/or commence the approved use within this three-year period.

For information about compliance, contact Code Enforcement, Planning Department at 415-575-6863, <u>www.sf-planning.org</u>

2. Expiration and Renewal. Should a Building or Site Permit be sought after the three (3) year period has lapsed, the project sponsor must seek a renewal of this Authorization by filing an application for an amendment to the original Authorization or a new application for Authorization. Should the project sponsor decline to so file, and decline to withdraw the permit application, the Commission shall conduct a public hearing in order to consider the revocation of the Authorization. Should the Commission not revoke the Authorization following the closure of the public hearing, the Commission shall determine the extension of time for the continued validity of the Authorization.

For information about compliance, contact Code Enforcement, Planning Department at 415-575-6863, <u>www.sf-planning.org</u>

- 3. **Diligent Pursuit.** Once a site or Building Permit has been issued, construction must commence within the timeframe required by the Department of Building Inspection and be continued diligently to completion. Failure to do so shall be grounds for the Commission to consider revoking the approval if more than three (3) years have passed since this Authorization was approved. *For information about compliance, contact Code Enforcement, Planning Department at 415-575-6863, www.sf-planning.org*
- 4. **Extension.** All time limits in the preceding three paragraphs may be extended at the discretion of the Zoning Administrator where implementation of the project is delayed by a public agency, an appeal or a legal challenge and only by the length of time for which such public agency, appeal or challenge has caused delay.

For information about compliance, contact Code Enforcement, Planning Department at 415-575-6863, <u>www.sf-planning.org</u>

5. **Conformity with Current Law.** No application for Building Permit, Site Permit, or other entitlement shall be approved unless it complies with all applicable provisions of City Codes in effect at the time of such approval.

For information about compliance, contact Code Enforcement, Planning Department at 415-575-6863, <u>www.sf-planning.org</u>

6. Additional Project Authorization. The Project Sponsor must obtain a Variance from the Zoning Administrator to address the Planning Code requirements for rear yard (Planning Code Section 134). The conditions set forth below are additional conditions required in connection with the

Project. If these conditions overlap with any other requirement imposed on the Project, the more restrictive or protective condition or requirement, as determined by the Zoning Administrator, shall apply.

For information about compliance, contact Code Enforcement, Planning Department at 415-575-6863, <u>www.sf-planning.org</u>

DESIGN – COMPLIANCE AT PLAN STAGE

7. **Final Materials.** The Project Sponsor shall continue to work with Planning Department on the building design. Final materials, glazing, color, texture, landscaping, and detailing shall be subject to Department staff review and approval. The architectural addenda shall be reviewed and approved by the Planning Department prior to issuance.

For information about compliance, contact the Case Planner, Planning Department at 415-558-6378, <u>www.sf-planning.org</u>

8. **Garbage, Composting and Recycling Storage.** Space for the collection and storage of garbage, composting, and recycling shall be provided within enclosed areas on the property and clearly labeled and illustrated on the building permit plans. Space for the collection and storage of recyclable and compostable materials that meets the size, location, accessibility and other standards specified by the San Francisco Recycling Program shall be provided at the ground level of the buildings.

For information about compliance, contact the Case Planner, Planning Department at 415-558-6378, <u>www.sf-planning.org</u>

- 9. **Rooftop Mechanical Equipment.** Pursuant to Planning Code 141, the Project Sponsor shall submit a roof plan to the Planning Department prior to Planning approval of the building permit application. Rooftop mechanical equipment, if any is proposed as part of the Project, is required to be screened so as not to be visible from any point at or below the roof level of the subject building. *For information about compliance, contact the Case Planner, Planning Department at* 415-558-6378, *www.sf-planning.org*
- 10. **Streetscape Plan.** Pursuant to Planning Code Section 138.1, the Project Sponsor shall continue to work with Planning Department staff, in consultation with other City agencies, to refine the design and programming of the Streetscape Plan so that the plan generally meets the standards of the Better Streets Plan and all applicable City standards. The Project Sponsor shall complete final design of all required street improvements, including procurement of relevant City permits, prior to issuance of first architectural addenda, and shall complete construction of all required street improvements prior to issuance of first temporary certificate of occupancy.

For information about compliance, contact the Case Planner, Planning Department at 415-558-6378, <u>www.sf-planning.org</u>

11. **Transformer Vault Location.** The location of individual project PG&E Transformer Vault installations has significant effects to San Francisco streetscapes when improperly located. However, they may not have any impact if they are installed in preferred locations. Therefore, the Planning Department in consultation with Public Works shall require the following location(s) for transformer vault(s) for this project: on private property within

transformer rooms or in underground vaults. The above requirement shall adhere to the Memorandum of Understanding regarding Electrical Transformer Locations for Private Development Projects between Public Works and the Planning Department dated January 2, 2019. *For information about compliance, contact Bureau of Street Use and Mapping, Department of Public Works at* 415-554-5810, <u>http://sfdpw.org</u>

12. Noise. Plans submitted with the building permit application for the approved project shall incorporate acoustical insulation and other soundproofing measures to control noise. *For information about compliance, contact the Case Planner, Planning Department at* 415-558-6378, <u>www.sf-planning.org</u> retail

PARKING AND TRAFFIC

13. **Transportation Demand Management (TDM) Program.** Pursuant to Planning Code Section 169, the Project shall finalize a TDM Plan prior to the issuance of the first Building Permit or Site Permit to construct the project and/or commence the approved uses. The Property Owner, and all successors, shall ensure ongoing compliance with the TDM Program for the life of the Project, which may include providing a TDM Coordinator, providing access to City staff for site inspections, submitting appropriate documentation, paying application fees associated with required monitoring and reporting, and other actions.

Prior to the issuance of the first Building Permit or Site Permit, the Zoning Administrator shall approve and order the recordation of a Notice in the Official Records of the Recorder of the City and County of San Francisco for the subject property to document compliance with the TDM Program. This Notice shall provide the finalized TDM Plan for the Project, including the relevant details associated with each TDM measure included in the Plan, as well as associated monitoring, reporting, and compliance requirements.

For information about compliance, contact the TDM Performance Manager at <u>tdm@sfgov.org</u> or 415-558-6377, <u>www.sf-planning.org</u>.

14. **Bicycle Parking.** Pursuant to Planning Code Sections 155, 155.1, and 155.2, the Project shall provide no fewer than 10 bicycle parking spaces (4 Class 1 spaces for the residential portion of the Project and 6 Class 2 spaces for the institutional healthcare use portion of the Project). SFMTA has final authority on the type, placement and number of Class 2 bicycle racks within the public ROW. Prior to issuance of first architectural addenda, the project sponsor shall contact the SFMTA Bike Parking Program at <u>bikeparking@sfmta.com</u> to coordinate the installation of on-street bicycle racks and ensure that the proposed bicycle racks meet the SFMTA's bicycle parking guidelines. Depending on local site conditions and anticipated demand, SFMTA may request the project sponsor pay an in-lieu fee for Class II bike racks required by the Planning Code.

For information about compliance, contact Code Enforcement, Planning Department at 415-575-6863, <u>www.sf-planning.org</u>

15. **Parking Maximum.** Pursuant to Planning Code 151.1, the Project shall provide no more than twelve (12) off-street parking spaces. *For information about compliance, contact Code Enforcement, Planning Department at* 415-575-6863,

SAN FRANCISCO PLANNING DEPARTMENT

www.sf-planning.org

16. **Managing Traffic During Construction.** The Project Sponsor and construction contractor(s) shall coordinate with the Traffic Engineering and Transit Divisions of the San Francisco Municipal Transportation Agency (SFMTA), the Police Department, the Fire Department, the Planning Department, and other construction contractor(s) for any concurrent nearby Projects to manage traffic congestion and pedestrian circulation effects during construction of the Project. *For information about compliance, contact Code Enforcement, Planning Department at 415-575-6863, www.sf-planning.org*

PROVISIONS

- 17. Anti-Discriminatory Housing. The Project shall adhere to the requirements of the Anti-Discriminatory Housing policy, pursuant to Administrative Code Section 1.61. For information about compliance, contact the Case Planner, Planning Department at 415-558-6378, www.sf-planning.org
- Transportation Sustainability Fee. The Project is subject to the Transportation Sustainability Fee (TSF), as applicable, pursuant to Planning Code Section 411A. For information about compliance, contact the Case Planner, Planning Department at 415-558-6378, <u>www.sf-planning.org</u>
- 19. **Residential Child Care Impact Fee.** The Project is subject to the Residential Child Care Fee, as applicable, pursuant to Planning Code Section 414A. *For information about compliance, contact the Case Planner, Planning Department at 415-558-6378,* <u>www.sf-planning.org</u>

MONITORING - AFTER ENTITLEMENT

- 20. Enforcement. Violation of any of the Planning Department conditions of approval contained in this Motion or of any other provisions of Planning Code applicable to this Project shall be subject to the enforcement procedures and administrative penalties set forth under Planning Code Section 176 or Section 176.1. The Planning Department may also refer the violation complaints to other city departments and agencies for appropriate enforcement action under their jurisdiction. *For information about compliance, contact Code Enforcement, Planning Department at 415-575-6863, www.sf-planning.org*
- 21. **Revocation due to Violation of Conditions.** Should implementation of this Project result in complaints from interested property owners, residents, or commercial lessees which are not resolved by the Project Sponsor and found to be in violation of the Planning Code and/or the specific conditions of approval for the Project as set forth in Exhibit A of this Motion, the Zoning Administrator shall refer such complaints to the Commission, after which it may hold a public hearing on the matter to consider revocation of this authorization.

For information about compliance, contact Code Enforcement, Planning Department at 415-575-6863, <u>www.sf-planning.org</u>

OPERATION

- 22. Sidewalk Maintenance. The Project Sponsor shall maintain the main entrance to the building and all sidewalks abutting the subject property in a clean and sanitary condition in compliance with the Department of Public Works Streets and Sidewalk Maintenance Standards. *For information about compliance, contact Bureau of Street Use and Mapping, Department of Public Works,* 415-695-2017, <u>http://sfdpw.org</u>
- 23. **Community Liaison.** Prior to issuance of a building permit to construct the project and implement the approved use, the Project Sponsor shall appoint a community liaison officer to deal with the issues of concern to owners and occupants of nearby properties. The Project Sponsor shall provide the Zoning Administrator and all registered neighborhood groups for the area with written notice of the name, business address, and telephone number of the community liaison. Should the contact information change, the Zoning Administrator and registered neighborhood groups shall be made aware of such change. The community liaison shall report to the Zoning Administrator what issues, if any, are of concern to the community and what issues have not been resolved by the Project Sponsor.

For information about compliance, contact Code Enforcement, Planning Department at 415-575-6863, <u>www.sf-planning.org</u>



PROJECT INFORMATION:

ADDRESS:	5500-02-0
BLOCK / LOT:	7066 / 002
LOT SIZE:	9,158 S.F.
ZONING:	NCD - EXC
HEIGHT & BULK:	40-X
FLOOR AREA RATIO:	3.6 TO 1
SETBACKS & YARDS:	FRONT SE
	REAR YAR
CONDITIONAL USE:	NON-RESI
VARIANCE:	REAR YAR

SHEET INDEX

A-0	PROJECT INFORMATION
A-0.1	CARE FACILITY PROVISIO
A-0.2	CONTEXT PHOTOS
A-1.0	EXISTING SITE PLAN
A-1.1	EXISTING FLOOR PLANS
A-1.2	PROPOSED SITE PLAN
A-2.0	GROUND FLOOR PLAN
A-2.1	SECOND FLOOR PLAN
A-2.2	THIRD FLOOR PLAN
A-2.3	FOURTH FLOOR PLAN
A-2.4	ROOF PLAN
A-3.0	FRONT ELEVATION AT M
A-3.1	RIGHT ELEVATION AT FO
A-3.2	REAR & LEFT ELEVATION
A-3.3	LONGITUDINAL SECTION
A-3.4	CROSS SECTION B
1	SURVEY

SITE DESCRIPTION:

THE PROJECT SITE AT 5500-02-04 MISSION STREET IS AN APPROXIMATELY 9,158-SQUARE-FOOT (S.F.), LOT IN THE EXCELSIOR NEIGHBORHOOD. THE PROJECT SITE IS LOCATED ON A BLOCK BOUNDED BY MISSION ST, FOOTE, ELLINGTON, & NAGLEE AVENUES. IT IS CURRENTLY OCCUPIED BY AN AUTO REPAIR FACILITY. THE SITE HAS A 40-X HEIGHT & BULK DISTRICT. THE ZONING IS NEIGHBORHOOD COMMERCIAL DISTRICT -**EXCELSIOR OUTER MISSION.**

PROPOSED PROJECT:

THE PROPOSED PROJECT WOULD MERGE THE FOUR PARCELS INTO ONE PARCEL OF 8,705-SQUARE-FEET (AS MEASURED) AND CONSTRUCT A NEW 4 STORY BUILDING, WITH THREE STORIES OF RESIDENTIAL CARE FOR THE ELDERLY (RCFE) ON THE LOWER LEVELS, WITH GROUP HOUSING UNITS ON THE TOP FLOOR. A RETAIL SPACE IS PROVIDED AT THE MISSION STREET CORNER. TWO SEPARATE RESIDENTIAL ENTRIES FURTHER ARE LOCATED FURTHER DOWN, WHERE EACH USE REQUIRES ITS OWN ELEVATOR. THE BUILDING WILL PROVIDE 73 RCFE BEDS FOR AMBULATORY AND NON-AMBULATORY PATIENTS, AND 8 GROUP HOUSING BEDROOMS PLUS ONE OWNER'S UNIT. A WHITE LOADING ZONE WOULD BE CREATED ON MISSION STREET, AND ACCESS TO ONE VEHICLE AND FOUR CLASS ONE BICYCLE PARKING SPACES FROM FOOTE AVENUE. THE SIDEWALK WILL ALSO CONTAIN SIX CLASS TWO BICYCLE PARKING SPACES, AND 9 NEW STREET TREES. OPEN SPACE IS LOCATED ON A 2ND FLOOR REAR DECK AND A ROOF DECK.

AREA CALCULATION (IN SQUARE FEET)

	RETAIL	RCFE	GROUP	GARAGE	COMMON*	TOTAL
4TH FLOOR			6,319		524	6,843
3RD FLOOR		6,225			618	6,843
2ND FLOOR		6,149			609	6,758
1ST FLOOR	888	4,918	334	863	894	7,897
TOTAL	888	17,292	6,653	863	2,645	28,341

* COMMON AREA INCLUDES ALL AREAS OUTSIDE OF UNIT (COMMON STAIR / HALLWAY, EXTERIOR WALLS, ETC.)

|--|

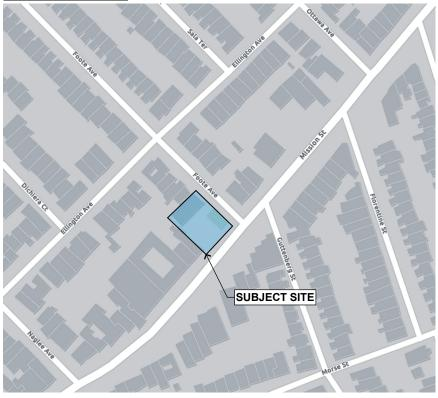
GROSS FLOOR AREA	31,338 S.F. MAX.
x RATIO	3.6 TO 1 PER TABLE 720
PARCEL AREA	8,705 S.F. (MEASURED)

RESIDENTIAL CARE FACILITY INFORMATION

	RCFE R	OOMS	GROUP I	HOUSING	TOTAL
-	1-BED	2-BEDS	1-BED	2-BEDS†	ROOMS
4TH FLOOR			5	4	9
3RD FLOOR	7	9			16
2ND FLOOR	10	10			20
1ST FLOOR	6	6			12
TOTAL ROOMS	23	25	5	4	57
TOTAL BED COUNT	7	3	1	.3	
+INCLUDES OWNER / OF	PERATOR UNIT				•

28,341 S.F. TOTAL BUILDING AREA TOTAL RCFE AREA 17,292 S.F. TOTAL RCFE BEDS 73 BEDS







04 MISSION STREET, SAN FRANCISCO, CA 94112 01G, 001H, 001I, & 036 PER DEED ELSIOR OUTER MISSION STREET

ETBACK AND SIDE YARDS NOT REQUIRED RD REQUIRED AT SECOND FLOOR, 25% OF LOT DEPTH IDENTIAL USE >5,999 SQ. FT. RD <25% OF MEASURED LOT DEPTH

ONS

& ELEVATIONS

AISSION STREET (SOUTHEAST) DOTE AVENUE (NORTHEAST) NS (NORTHWEST & SOUTHWEST) ΝA



CHAUB LY RCHITECTS INC.

CA 94112 036 BLOCK 7066, LOT 001G, 001H, 001I, & 036 5500-02-04 MISSION ST, SAN FRANCISCO, 5500-02-04 MISSION ST

NEW RCFE & GROUP HOUSING

PROJECT INFORMATION SCALE: 11/18/19 YIP 2/26/20 JS 4/6/20 JS 5/19/20 YIP 6/17/20 JS

A-0

STATE LICENSING:

RESIDENTIAL CARE FACILITIES FOR THE ELDERLY ARE CERTIFIED AT THE STATE LEVEL BY THE DEPARTMENT OF SOCIAL SERVICES. THE ADULT AND SENIOR CARE PROGRAM PROVIDES STRICT GUIDELINES FOR OWNERSHIP, OPERATIONS, AND FACILITIES. NON-AMBULATORY RESIDENTS ARE RESTRICTED TO THE LOWER TWO LEVELS, BASED ON FIRE CODE RESTRICTIONS. AMBULATORY SERVICES ARE ON THE THIRD FLOOR. THE TOP LEVEL GROUP HOUSING IS INTENDED FOR ELDERLY RESIDENTS WHO DO NOT NEED 24 HOUR CARE. THE PROJECT SPONSOR'S OTHER CARE FACILITIES HAVE GOOD RECORDS, AND THIS NEW BUILDING MEETS OR EXCEEDS ALL ARCHITECTURAL LICENSING REQUIREMENTS.

RESIDENT LOADING & ENTRY SECURITY:

MAIN ENTRY TO THE CARE FACILITY IS ALONG MISSION STREET. THE SIDEWALK WILL HAVE A WHITE LOADING ZONE FOR PASSENGER LOADING, AS WELL AS ONE ADA VAN PARKING SPACE FOR RESIDENT TRANSPORT. CARE FACILITIES HAVE MONITORED DOORWAYS FOR SECURITY AND SAFETY, AND THE FRONT OFFICE CAN SCREEN VISITORS.

BED COUNT:

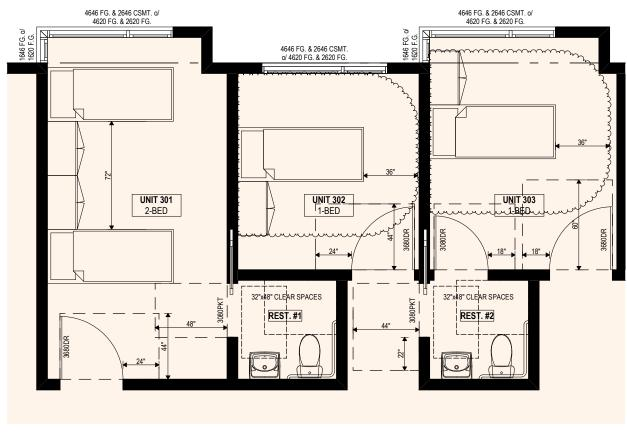
CALIFORNIA RESTRICTS ROOMS TO A MAXIMUM OF TWO RESIDENTS. THERE IS NO REQUIREMENT FOR SINGLE ROOMS. OUR PROJECT PROVIDES 23 ROOMS AS SINGLES, AND 25 ROOMS AS DOUBLES. THIS RATIO WILL HELP MAINTAIN AFFORDABLE OPTIONS, WHILE ALSO PROVIDING SOCIALIZING IF DESIRED. RESIDENTS IN DOUBLE OCCUPANCY ROOMS ARE ALSO CAPABLE OF SEPARATING BY 6'-0". ONE-HALF OF ALL ROOMS MUST HAVE A 3'-0" MINIMUM CLEARANCE ON ALL SIDES OF THE BEDS, AND ONE-HALF DO NOT PER STATE DSS CRITERIA.

RESTROOMS:

ROOMS ARE ARRANGED FOR MAXIMUM SANITARY EFFICACY. EACH RESTROOM IS SHARED BY NO MORE THAN TWO RESIDENTS. THERE ARE 40 RESTROOMS FOR 73 RESIDENTS. THIS IS ABOVE AND BEYOND THE REQUIREMENTS OF 1 PER 6 RESIDENTS. SHOWER FACILITIES ARE ALSO BEYOND THE REQUIREMENTS OF 1 PER 10 BEDS, HERE PROVIDED AT 8 TOTAL. THESE ARE SIZED TO ALLOW FOR AIDES TO ASSIST.

ACCESSIBILITY CLEARANCES:

MAIN ENTRY DOORS AND EXITS HAVE ALL REQUIRED CLEARANCES. INDIVIDUAL BEDROOM DOORS ARE OVERSIZED AT 3'-6", WITH PULL CLEARANCES AS NEEDED. SHOWER RESTROOMS ARE ALSO FULLY ACCESSIBLE, LOCATED AROUND EACH FLOOR. SMALLER RESTROOMS MEET ACCESSIBILITY CLEARANCES FOR INDIVIDUAL USERS WITHOUT WHEELCHAIRS. CORRIDORS ARE SIZED AT 6'-0" WIDE WITH RECESSES TO ALLOW ADEQUATE CIRCULATION AND VISITING.



FLOOR PLAN CLEARANCES

ADDITIONAL CORONAVIRUS PROVISIONS

DESIGN FEATURES:

ON A MACRO-SCALE, IT IS IMPORTANT TO RESIDENT HEALTH TO BE LOCATED WITHIN THEIR COMMUNITY. IN NORMAL TIMES THIS HELPS FAMILY AND FRIENDS VISIT MORE OFTEN, AND RAISES SPIRITS. THE MEDIUM SCALE OF THE FACILITY ALSO ALLOWS SEPARATION AND SEGRATION INTO "HOUSEHOLDS" OR "CLUSTERS" IF NEEDED. STAFF CAN EASILY LIMIT THEIR ROUNDS TO A FEW PATIENTS AT A TIME, REDUCE RISK OF INFECTION. ACCESS TO SUNLIGHT AND OUTDOOR SPACES HAS ALSO BEEN SHOWN TO AID DECONTAMINATION.

MECHANICAL FEATURES:


FILTERED FRESH AIR IS PROVIDED TO EACH ROOM BY A CENTRAL SYSTEM. A NEGATIVE PRESSURE RETURN AIR FAN WILL HELP REMOVE ANY CONTAMINATION THROUGHOUT THE BUIDLING. ASHRAE'S LATEST GUIDANCE RECOMMENDS MERV-13 FILTERS AND AIRCHANGES OF 6 PER HOUR.

STAFF PRACTICES:


THE FACILITY IS DESIGNED TO LIMIT STAFF TO CERTAIN LOCATIONS, SO INTERACTIONS CAN BE LIMITED IF NECESSARY. HANDSINKS AND SANITIZING STATIONS ARE DISPERSED THROUGHOUT THE BUILDING. ANTI-MICROBIAL SURFACES SUCH AS COPPER OR BRASS WILL BE USED ON HIGH-TOUCH SURFACES. A CLEANING SCHEDULE WILL BE RIGOROUSLY FOLLOWED. A FULL SUPPLY OF PPE WILL BE KEPT IN THE STORE-ROOM FOR USE WHEN NEEDED.

III CARE FACILITY PROVISIONS NEW RCFE & GROUP HOUSING SCHAUB LY RRCHITECTS INC. 5500-02-04 MISSION ST 1360 9 TH AVENUE, SUITE 210 BLOCK 7066, LOT 001G, 001H, 001I, & 036 5AN FRANCISCO CA 94122 SCALE: 3/4" = 1'-0" 5500-02-04 MISSION ST, SAN FRANCISCO, CA 94112	S L schal archi	JB LY TECTS
CARE FACILITY PROVISIONS SCALE:3/4" = 1'-0"	SCHAUB LY ARCHITECTS INC. 1360 9 TH AVENUE, SUITE 210	SAN FRANCISCO CA 94122 415-682-8060
••••	NEW RCFE & GROUP HOUSING 5500-02-04 MISSION ST	BLOCK 7066, LOT 001G, 001H, 001I, & 036 5500-02-04 MISSION ST, SAN FRANCISCO, CA 94112
2/26/20 JS	11/18/19	YIP

A-0.1



SUBJECT AND ADJACENT BUILDINGS ON MISSION STREET



BUILDINGS ACROSS THE STREET ON MISSION STREET



SUBJECT SITE LOOKING WEST



SUBJECT AND ADJACENT BUILDINGS ON FOOTE AVENUE



BUILDINGS ACROSS THE STREET ON FOOTE AVENUE

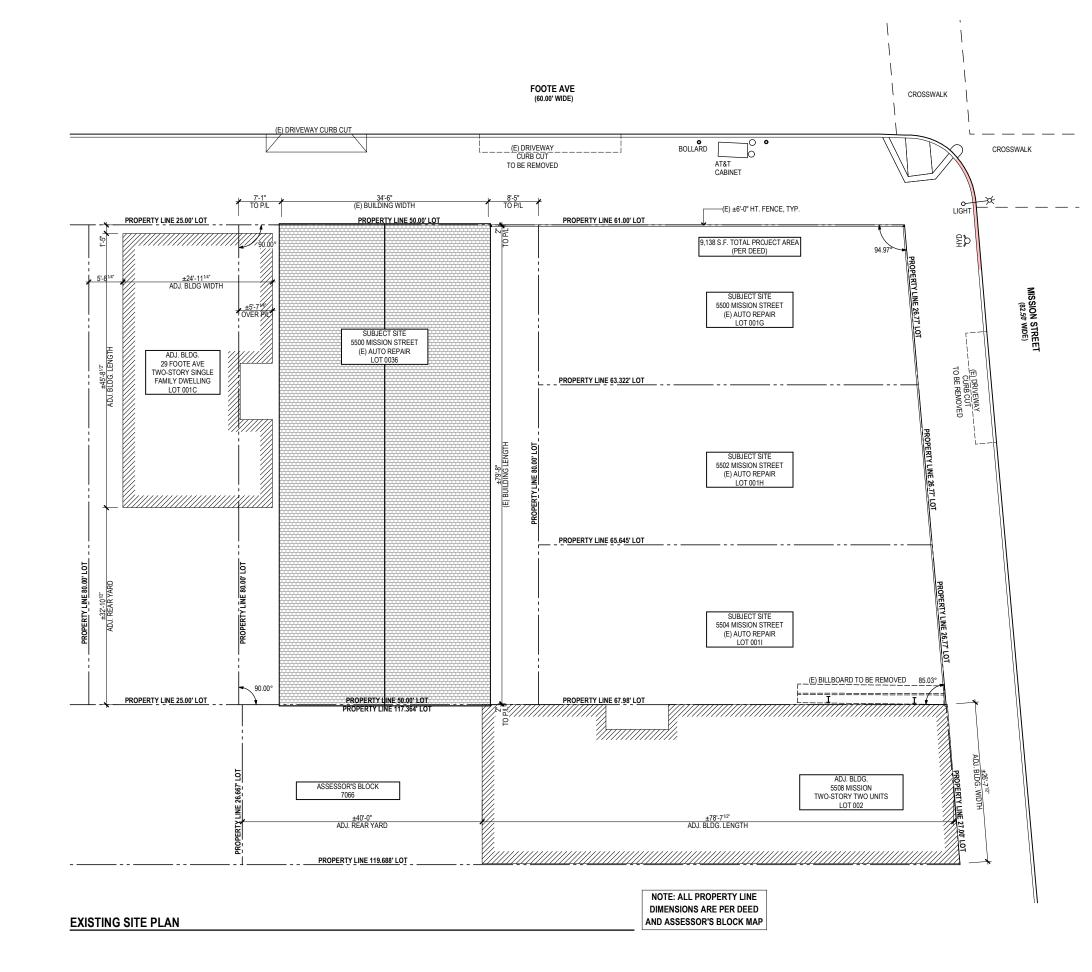


SCHAUB LY ARCHITECTS INC. 1360 9TH AVENUE, SUITE 210 SAN FRANCISCO CA 94122 415-682-8060

NEW RCFE & GROUP HOUSING 5500-02-04 MISSION ST BLOCK 7066, LOT 0016, 001H, 001I, & 036 5500-02-04 MISSION ST, SAN FRANCISCO, CA 94112

SOLOHA LX3 SCYFE 11/18/19 YIP 2/26/20 JS 4/6/20 JS 5/19/20 YIP 6/17/20 JS

A-0.2



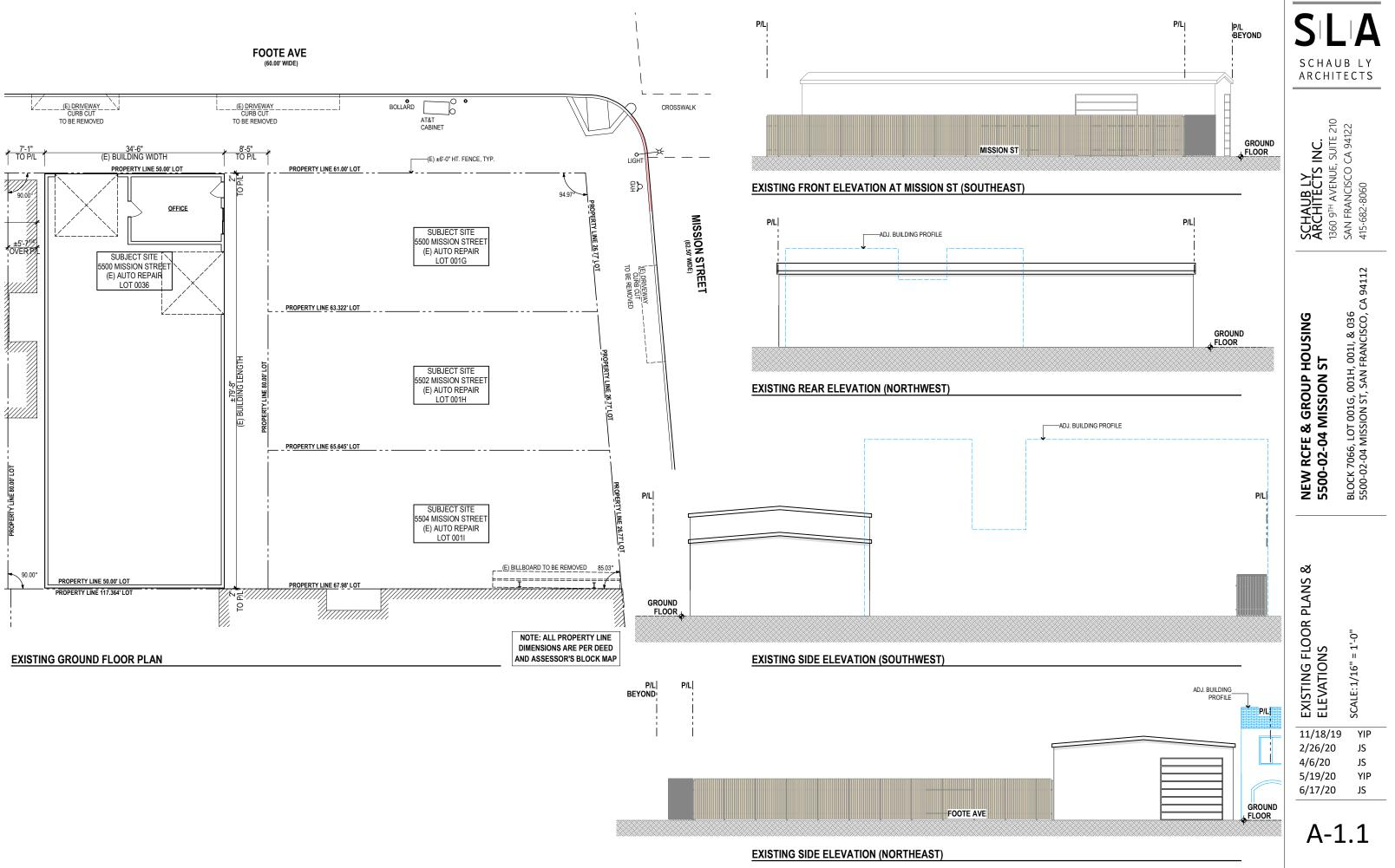


SCHAUB LY ARCHITECTS INC. 1360 9TH AVENUE, SUITE 210 SAN FRANCISCO CA 94122 415-682-8060

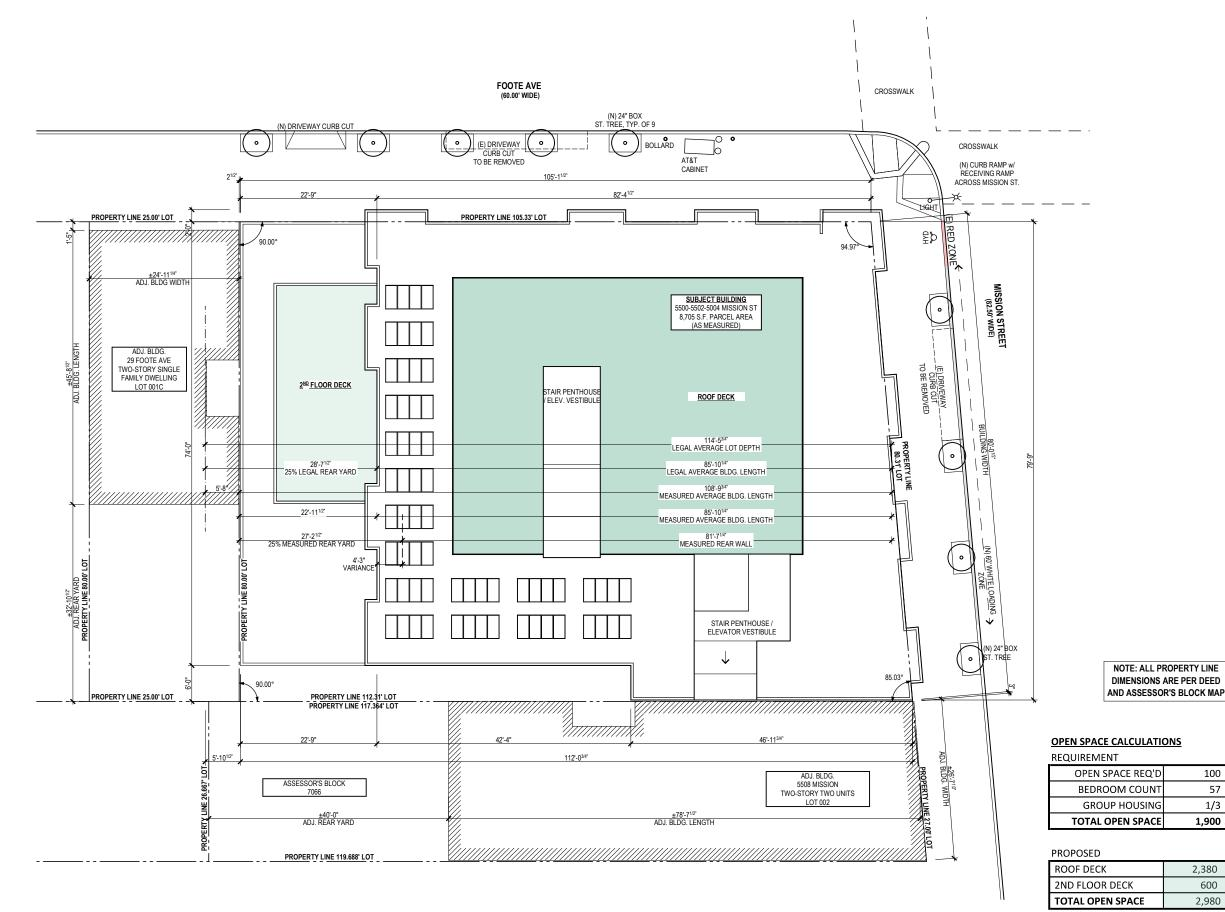
NEW RCFE & GROUP HOUSING 5500-02-04 MISSION ST BLOCK 7066, LOT 001G, 001H, 0011, & 036 5500-02-04 MISSION ST, SAN FRANCISCO, CA 94112

NP 2/26/20 JS 4/6/20 JS 5/19/20 YIP 6/17/20 JS

A-1.0







PROPOSED SITE PLAN

PARKING CALCULATIONS

	RCFE	GROUP HOUSING	TOTAL
VEHICLE	NONE REQUIRED PER T	ABLE 720; 1 ACCESSIBLE V	AN SPACE
BICYCLE CLASS I	NONE	2 PER BED = 4	4
BICYCLE CLASS II	2 PER 50 BEDS = 4	2 PER 100 BEDS = 2	6



SCHAUB LY ARCHITECTS INC. 1360 9TH AVENUE, SUITE 210 SAN FRANCISCO CA 94122 415-682-8060

BLOCK 7066, LOT 0016, 001H, 001I, & 036 5500-02-04 MISSION ST, SAN FRANCISCO, CA 94112

NEW RCFE & GROUP HOUSING 5500-02-04 MISSION ST



A-1.2

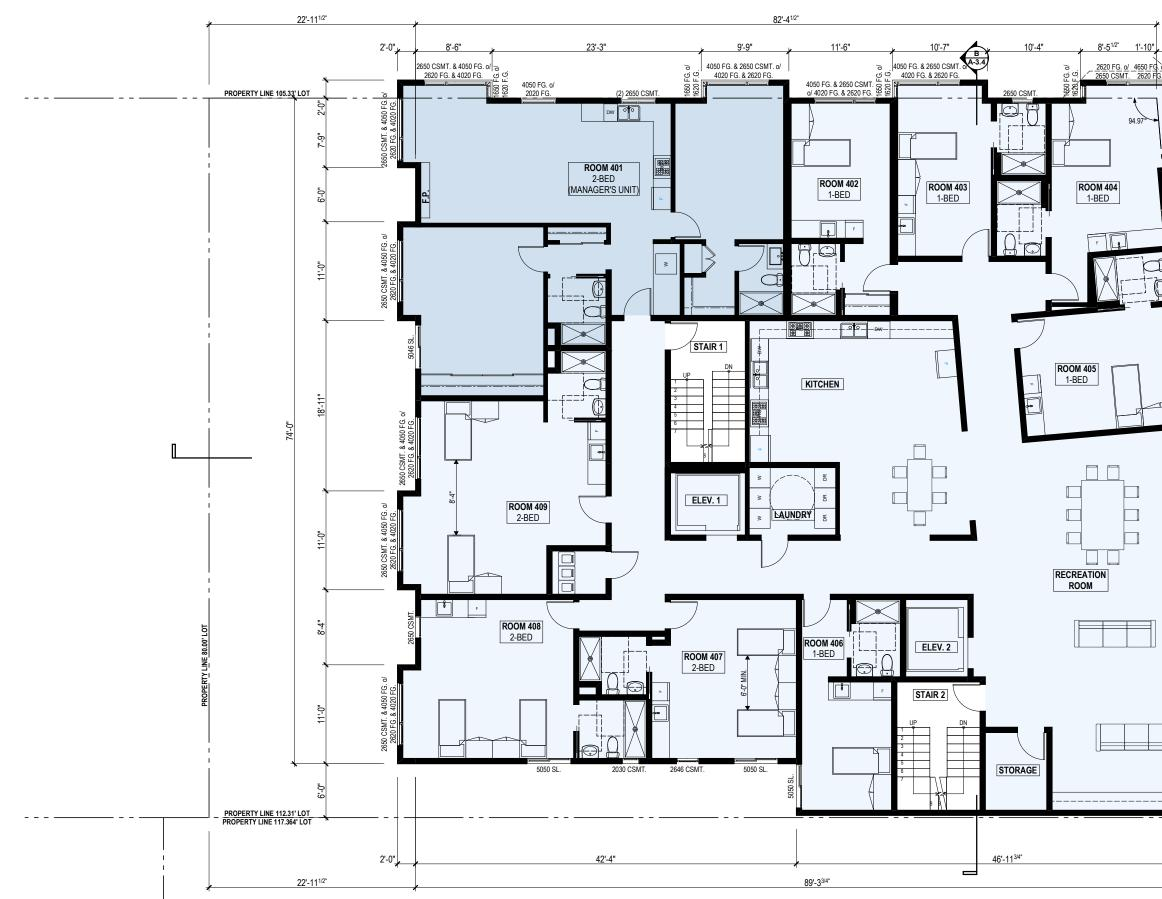
57 1/3
1/3
1,900 S.F.

2,380	S.F.
600	S.F.
2,980	S.F. PROVIDED

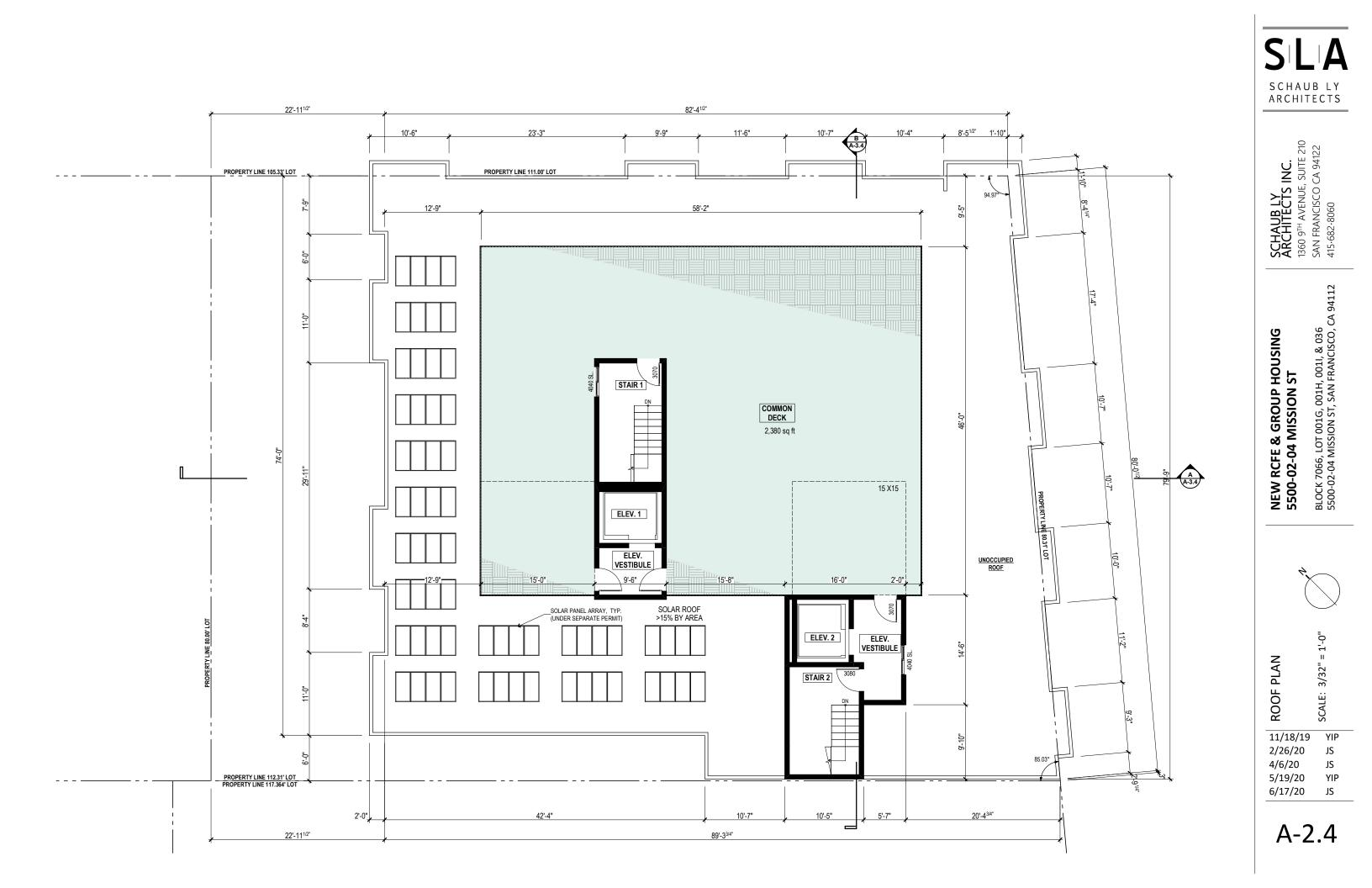









	4TH FLOOR (GROUP)	SLA
	6,843 G.S.F.	
	6,244 S.F. GROUP	SCHAUB LY
	9 ROOMS	ARCHITECTS
	13 BEDS	
1:-10"	`	NC. SUITE 210 A 94122
2005		SCHAUB LY ARCHITECTS INC. 1360 9 TH AVENUE, SUITE 210 SAN FRANCISCO CA 94122 415-682-8060
17"14" 107"	5- 6- 6-	NEW RCFE & GROUP HOUSING 5500-02-04 MISSION ST BLOCK 7066, LOT 001G, 001H, 001I, & 036 5500-02-04 MISSION ST, SAN FRANCISCO, CA 94112
1620 F.G. 10-0"	3"	Long H FLOOR PLAN FOURTH FLOOR PLAN FLOOR FLOOR PLAN FLOOR F
		A-2.3





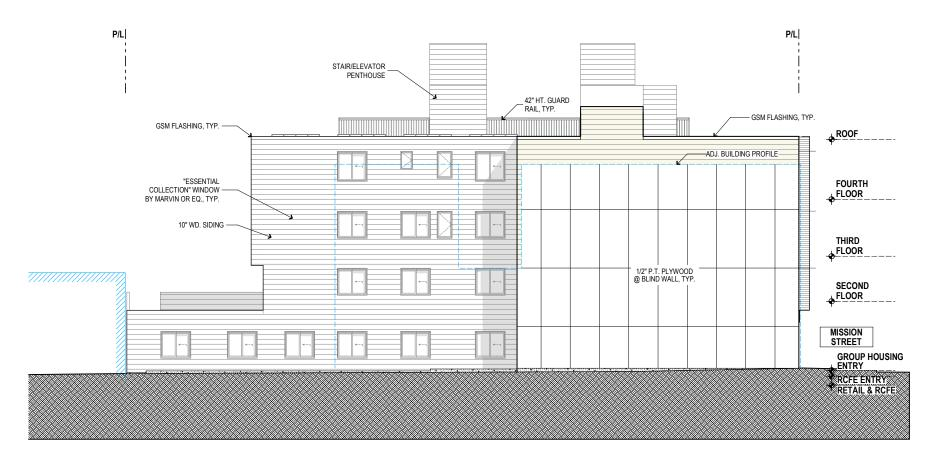
A-3.0





A-3.1

LEFT ELEVATION (SOUTHWEST)



REAR ELEVATION (NORTHWEST)





SCHAUB LY ARCHITECTS INC. 1360 9TH AVENUE, SUITE 210 SAN FRANCISCO CA 94122 415-682-8060

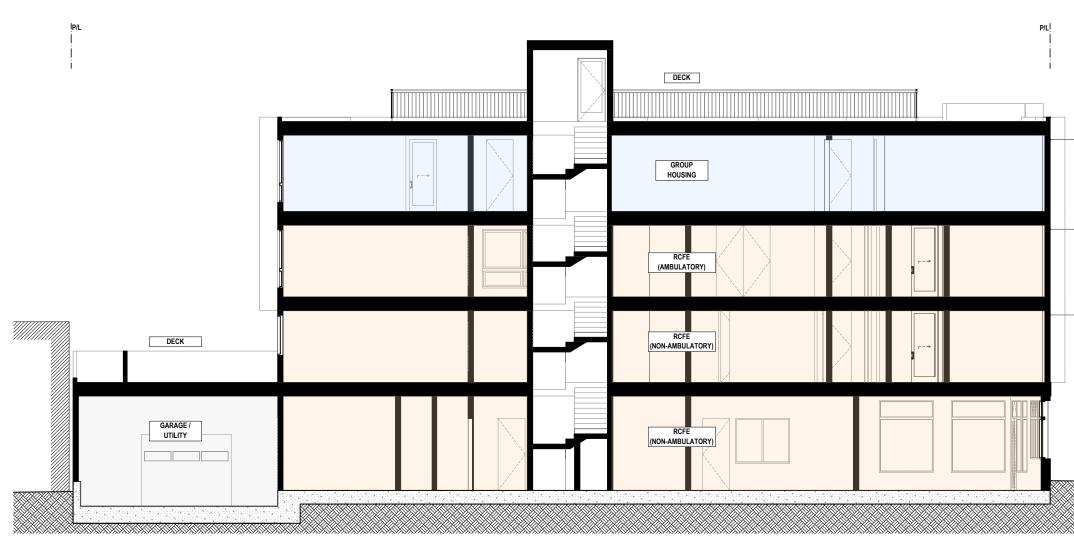
NEW RCFE & GROUP HOUSING 5500-02-04 MISSION ST BLOCK 7066, LOT 001G, 001H, 0011, & 036 5500-02-04 MISSION ST, SAN FRANCISCO, CA 94112

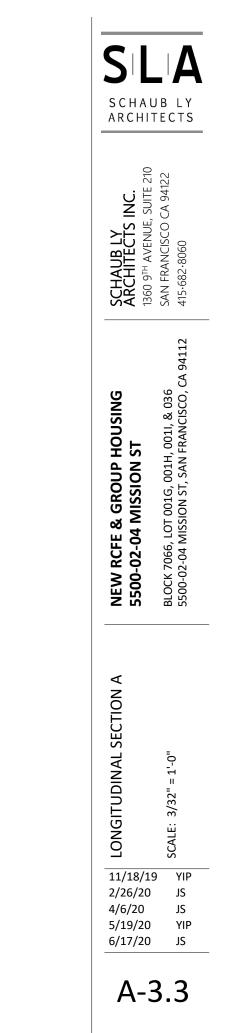
 Image: Scale:
 1/16" = 1'-0"

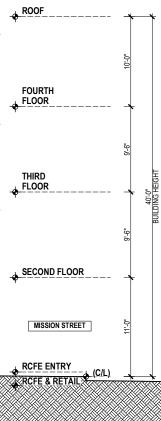
 Scale:
 1/16" = 1'-0"

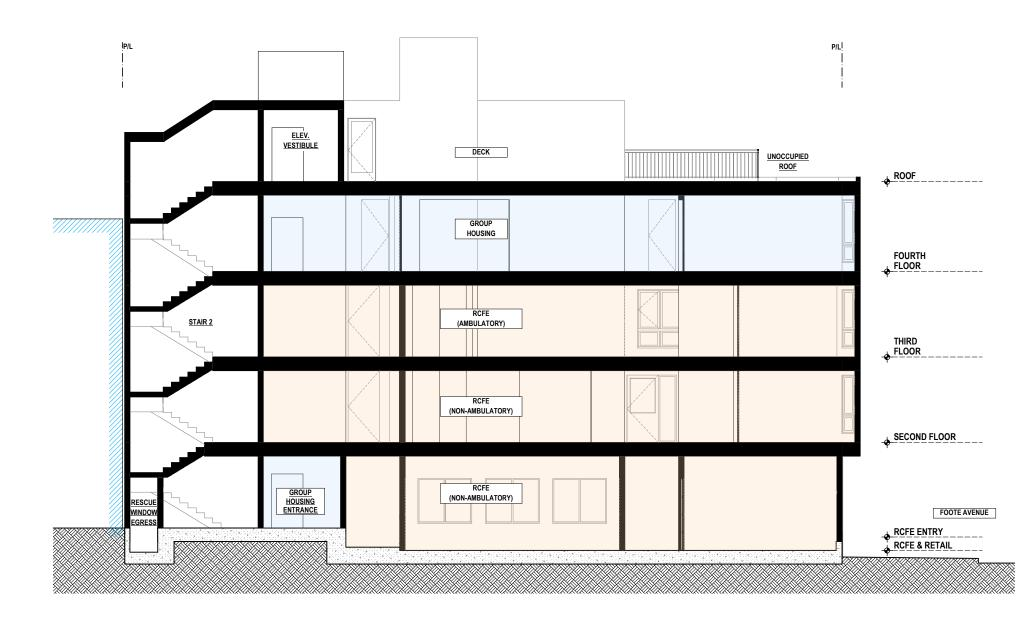
 Scale:
 1/16" = 1'-0"

A-3.2











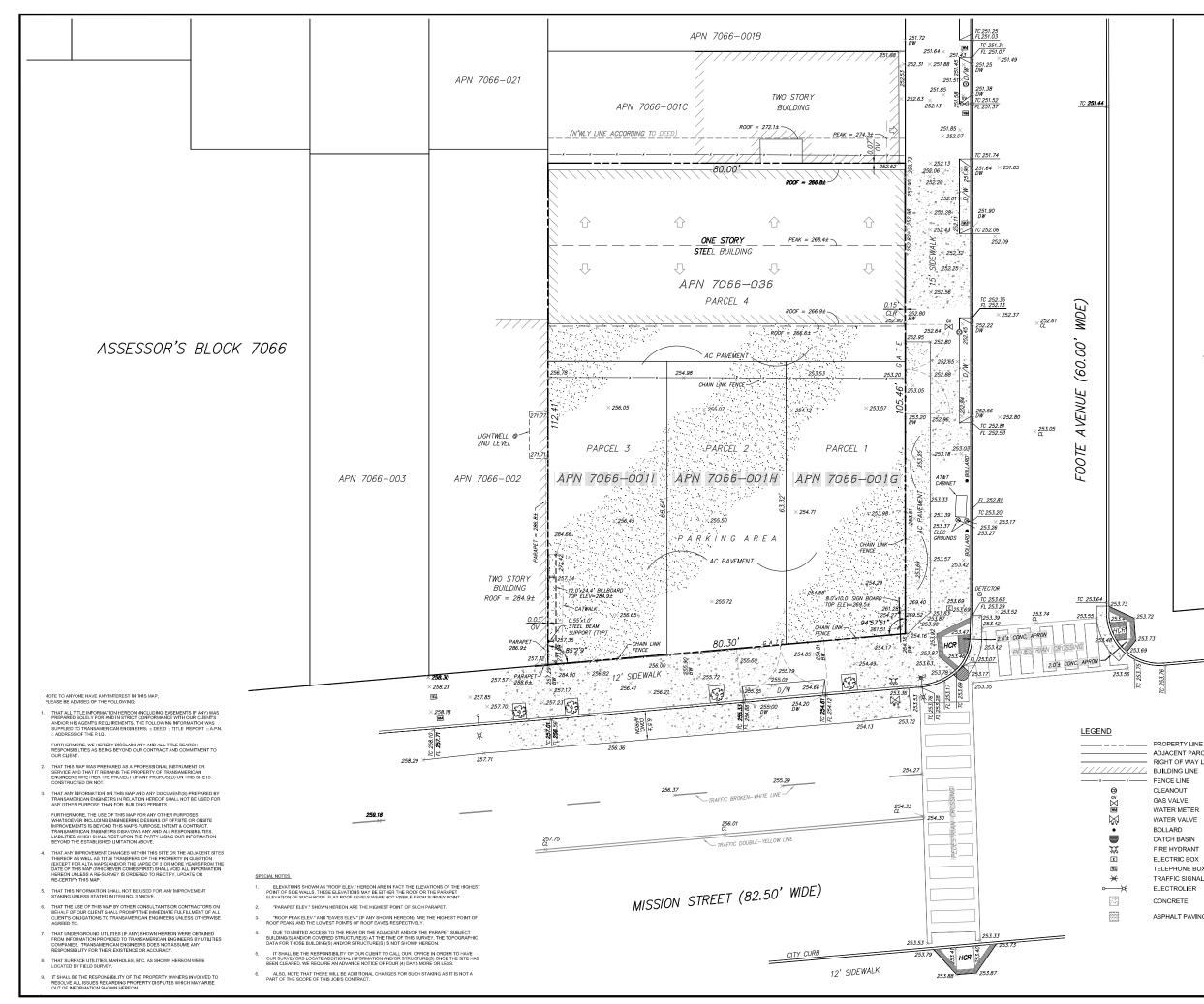
SCHAUB LY ARCHITECTS INC. 1360 9TH AVENUE, SUITE 210 SAN FRANCISCO CA 94122 415-682-8060

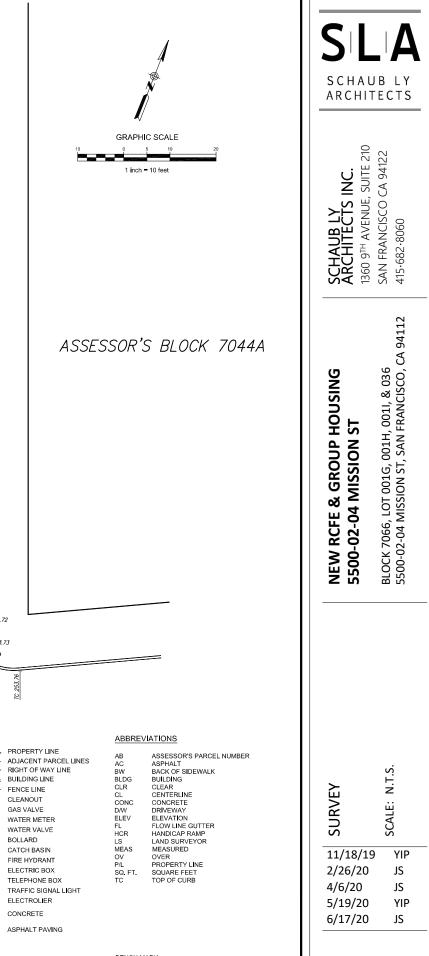
> BLOCK 7066, LOT 001G, 001H, 001I, & 036 5500-02-04 MISSION ST, SAN FRANCISCO, CA 94112

NEW RCFE & GROUP HOUSING 5500-02-04 MISSION ST

CROSS SECTION B	SCALE: 3/32" = 1'-0"
11/18/19	YIP
2/26/20	JS
4/6/20	JS
5/19/20	YIP
6/17/20	JS

A-3.4





BENCH MARK MISSION STREET & NAGLEE AVENUE (N.W. CORNER) "+" CUT LETTER "O" IN MISSION ELEV. = 274.716 (CITY DATUM)

1