

SAN FRANCISCO PLANNING DEPARTMENT

Executive Summary

Condominium Conversion Subdivision

HEARING DATE: MARCH 26, 2015 CONSENT CALENDAR

Date:	March 16, 2015
Case No.:	2015-001475CND
Project Address:	140 DIVISADERO STREET
Zoning:	RH-3 (Residential, House, Three-Family) District
	40-X Height and Bulk District
Block/Lot:	1260/056
Project Sponsor:	Lyssa Kaye Paul
	505 Montgomery Street, 10 th Floor
	San Francisco, CA 94111
Staff Contact:	Laura Ajello – (415) 575-9142
	<u>laura.ajello@sfgov.org</u>
Recommendation:	Approval

Suite 400 San Francisco, CA 94103-2479 Reception:

1650 Mission St.

415.558.6378

Fax: 415.558.6409

Planning Information: **415.558.6377**

PROJECT DESCRIPTION

The project proposes to convert a two-story-over-basement, six-unit building into residential condominiums. No alterations to the building are proposed other than those that result from the Department of Building Inspection's Physical Inspection Report. The Subdivision Code requires that the Planning Commission hold a public hearing to review condominium conversion subdivisions containing five to six residential units for consistency with the General Plan.

Residential Unit Description

Unit No.	Square-Feet	No. of Bedrooms
1	~1,500	2
2	~780	1
3	~780	1
4	~780	2
5	~780	2
6	~1,300	2

Rental History:

- Four of the six dwelling units are owner-occupied.
- There are no households with persons that are aged 62 or older or permanently disabled.

Unit #	Duration	Occupant	Rent	Reason for	Purchaser
				Leaving	
1	10/01/06-present	Julie Costanzo	Own	n/a	Yes
2	12/14/14-present	Vacant	n/a	n/a	n/a
	12/01/12-12/13/14	Roger Reynolds & Barbara	\$3,125	Voluntary	n/a
		Lombardo			
	08/15/10-11/15/12	Britt Hatfield	\$2,595	Voluntary	n/a
	07/15/09-07/31/10	Yasser El-Sheikh & Aida Fahoum	\$2,595	Voluntary	n/a
3	08/01/12-present	Andrea Chean	Own	n/a	Yes
	12/05/06-07/31/12	Sandra Soto & Eddy Ramos	Own	Sold	n/a
4	03/01/08-present	Nina Fletcher	Own	n/a	Yes
5	12/21/06-present	Chad C. Peshak	Own	n/a	Yes
6	08/19/14-present	Cecilia Fletcher	\$6,500	n/a	No
	07/01/13-08/18/14	Jan W. Steglich	Own	Relocated/retained	Yes
		-		ownership	
	12/01/12-06/15/13	Madhu Pannapureddy	\$5,000	Relocated	n/a
	12/05/06-11/30/12	Mike Ferguson	Own	Sold	n/a

Five-Year Rental History

SITE DESCRIPTION AND PRESENT USE

The project site is located at 140 Divisadero Street on the east side between Waller Street and Duboce Avenue on Assessor's Block 1260 Lot 056. The project site is located within a RH-3 (Residential, House, Three-Family) Zoning District, 40-X Height and Bulk District, and is approximately 2,961 square feet in size (ranging from approximately 35 to 38 feet wide by 76 to 89 feet deep). The two-story-over-basement building is occupied by six dwelling units and was constructed circa 1905.

SURROUNDING PROPERTIES AND NEIGHBORHOOD

The project site is located in the Haight Ashbury neighborhood and east of Buena Vista Park. The surrounding development consists mainly of multi-unit buildings and the scale of development in the area consists of two- to three-story residential structures.

The property immediately adjacent to the north at 148 Divisadero Street is a three-story-over-garage building containing three residential units. The property immediately adjacent to the south at 136 Divisadero Street is a two-story-over-garage building containing two residential units.

ENVIRONMENTAL REVIEW STATUS

The project is exempt from the California Environmental Quality Act ("CEQA") as a Class 1 categorical exemption.

HEARING NOTIFICATION REQUIREMENTS

ТҮРЕ	REQUIRED PERIOD	REQUIRED NOTICE DATE	ACTUAL NOTICE DATE	ACTUAL PERIOD
Posted Notice	10 days	March 16, 2015	March 16, 2015	10 days
Mailed Notice	10 days	March 16, 2015	March 16, 2015	10 days

PUBLIC COMMENT

 To date, the Department has not received any letters or phone calls in support of or in opposition to the project.

ISSUES AND OTHER CONSIDERATIONS

- The Subdivision Code requires that the Planning Commission hold a public hearing to review condominium conversion subdivisions containing five to six units, where at least one unit is residential, for consistency with the General Plan. Similar projects with four or fewer units are approved administratively. This provision requiring Planning Commission review for larger projects may be a residual of former rent control regulations.
- In the RH-3 Zoning District, a maximum of three dwelling units per lot can be considered legal and conforming to the Planning Code. The remaining dwelling units must be considered legal, nonconforming dwelling units and will be subject to the limitations under Planning Code Section 181. The proposed project contains three legal, conforming dwelling units and three legal, nonconforming dwelling units.

REQUIRED COMMISSION ACTION

The proposed project requires Planning Commission approval under Section 3.527 of the Charter and Sections 1332 and 1381 of the Subdivision Code to allow the condominium conversion subdivision of five to six residential unit buildings. Findings must be made that the proposal is consistent with the General Plan and the Subdivision Code.

BASIS FOR RECOMMENDATION

• The proposed project is consistent with the Housing Element of the General Plan in that the existing supply of housing will be maintained, the condominium subdivision application is

subject to the restrictions of the Subdivision Code, and the subdivision will allow for home ownership opportunities for San Francisco residents.

- The eight priority planning policies set forth by City Planning Code Section 101.1 are met.
- The project meets the requirements for condominium conversions under the California State Map Act and the San Francisco Subdivision Code.

RECOMMENDATION: Approval

Attachments: Block Book Map Sanborn Map Zoning Map Aerial Photograph Site Photographs

Exhibit Checklist

\square	Executive Summary	Project sponsor submittal
\square	Draft Motion	Drawings: Existing Conditions
	Environmental Determination	Check for legibility
\square	Zoning District Map	Drawings: Proposed Project
	Height & Bulk Map	Check for legibility
\square	Block Book Map	Health Dept. review of RF levels
\square	Sanborn Map	RF Report
\square	Aerial Photos	Community Meeting Notice
	Context Photographs	Public Correspondence
\boxtimes	Site Photographs	

Exhibits above marked with an "X" are included in this packet

LA Planner's Initials

CL: G:\Condo Conversions\2015-001475CND - 140 Divisadero\Condo Executive Summary.doc

This page intentionally left blank.



SAN FRANCISCO PLANNING DEPARTMENT

Subject to: (Select only if applicable)

- $\hfill\square$ Affordable Housing (Sec. 415)
- □ Jobs Housing Linkage Program (Sec. 413)
- □ Downtown Park Fee (Sec. 412)
- $\hfill\square$ First Source Hiring (Admin. Code)
- \Box Child Care Requirement (Sec. 414)
- Other

Planning Commission Draft Motion

HEARING DATE: MARCH 26, 2015

Date:	March 16, 2015		
Case No.:	2015-001475CND		
Project Address:	140 DIVISADERO STREET		
Zoning:	RH-3 (Residential, House, Three-Family) District		
	40-X Height and Bulk District		
Block/Lot:	1260/056		
Project Sponsor:	Lyssa Kaye Paul		
	505 Montgomery Street, 10th Floor		
	San Francisco, CA 94111		
Staff Contact:	Laura Ajello – (415) 575-9142		
	<u>laura.ajello@sfgov.org</u>		

ADOPTING FINDINGS RELATING TO THE REVIEW FOR CONSISTENCY WITH THE GENERAL PLAN TO ALLOW A CONDOMINIUM CONVERSION SUBDIVISION OF A TWO-STORY OVER BASEMENT, SIX-UNIT BUILDING INTO RESIDENTIAL CONDOMINIUMS WITHIN A RH-3 (RESIDENTIAL, HOUSE, THREE-FAMILY) ZONING DISTRICT AND A 40-X HEIGHT AND BULK DISTRICT.

PREAMBLE

On January 26, 2015, Lyssa Kaye Paul (hereinafter "Project Sponsor") filed an application with the Department of Public Works, Bureau of Street Use and Mapping for Planning Department review to allow the Condominium Conversion Subdivision of a two-story-over-basement, six-unit building into residential condominiums within a RH-3 (Residential, House, Three-Family) Zoning District and a 40-X Height and Bulk District. The subject building is considered a legal use as the Report of Residential Building Record indicates that the legal authorized occupancy and use is a six-unit dwelling.

On March 26, 2015, the San Francisco Planning Commission (hereinafter "Commission") conducted a duly noticed public hearing at a regularly scheduled meeting on Condominium Conversion Subdivision Application No. 2015-001475CND.

1650 Mission St. Suite 400 San Francisco, CA 94103-2479

Reception: 415.558.6378

Fax: 415.558.6409

Planning Information: 415.558.6377 Section 1396, Article 9 of the Subdivision Code of the City and County of San Francisco sets forth the following rules and regulations for condominium conversions:

- A. Units may be converted to condominiums so long as they meet the requirements of the Expedited Conversion Program per the Subdivision Code. An exception is provided for two-unit buildings where both units are owner-occupied for one year.
- B. The following categories of buildings may be converted to condominiums:
 - i. Buildings consisting of four units or less in which at least one of the units has been occupied continuously by one of the owners of record for five years prior to the date of application for conversion.
 - ii. Buildings consisting of six units or less in which at least three of the units have been occupied continuously by three of the owners of record for five years prior to the date of application for conversion.

The Subdivision Code requires that the Planning Commission hold a public hearing to review condominium conversion subdivisions containing five to six units for consistency with the General Plan where at least one unit is residential. The Code calls for a sales program which promotes affirmative action in housing, a non-transferable tenant right of first-refusal to purchase the unit occupied by the tenant and various relocation requirements, including the right to a \$1,000 relocation payment.

The Subdivision Code further provides for a lifetime lease for all tenants aged 62 years or older and/or are permanently disabled, and requires that no less than 40 percent of the tenants either have signed Intent to Purchase forms or be in a position of accepting such a lifetime lease. The Code prohibits any increase in rents while the conversion application is pending before the City.

The Project is exempt from the California Environmental Quality Act ("CEQA") as a Class 1 categorical exemption.

The Commission has heard and considered the testimony presented to it at the public hearing and has further considered written materials and oral testimony presented on behalf of the applicant, Department staff and other interested parties.

MOVED, that the Commission hereby approves the Condominium Conversion Subdivision requested in Application No. 2015-001475CND based on the following findings:

FINDINGS

Having reviewed the materials identified in the preamble above, and having heard all testimony and arguments, this Commission finds, concludes, and determines as follows:

1. The above recitals are accurate and constitute findings of this Commission.

- 2. The applicant requests Planning Department review of a Condominium Conversion Subdivision Application to allow for the conversion of the multi-unit building.
- 3. As required by Section 1396 of the San Francisco Subdivision Code, at least three of the units have been owner occupied continuously by one or more of the owners of record for five years prior to the date of application for conversion.
- 4. Tenants in the subject building were notified of their right-of-first refusal to purchase the unit they occupy, as required by the Subdivision Code, and of other rights to which they are entitled under provisions of the same Code.
- 5. A search of the Rent Board database did not show any tenant petitions or eviction notices filed with the Rent Board in the last 5 years.
- 6. On balance, the Project is consistent with the Objectives and Policies of the General Plan, as follows:

HOUSING ELEMENT

Objectives and Policies

OBJECTIVE 2:

RETAIN EXISTING HOUSING UNITS, AND PROMOTE SAFETY AND MAINTENANCE STANDARDS, WITHOUT JEOPARDIZING AFFORDABILITY.

Policy 2.4:

Promote improvements and continued maintenance to existing units to ensure long term habitation and safety.

Property owners are required to correct outstanding code violations identified in a Physical Inspection Report issued by the Department of Building Inspection (DBI). All work must be completed and a DBI Certificate of Final Completion must be issued prior to DPW approval.

OBJECTIVE 3:

PROTECT THE AFFORDABILITY OF THE EXISTING HOUSING STOCK, ESPECIALLY RENTAL UNITS.

Policy 3.3:

Maintain balance in affordability of existing housing stock by supporting affordable moderate ownership opportunities.

Conversions of rental stock to condominiums help achieve affordable homeownership, providing a category of housing stock for moderate income housing needs. Through the Expedited Conversion Program, properties are eligible to convert from rental units to ownership status so long as owner-occupancy requirements are met.

- 7. **Planning Code Section 101.1(b)** establishes eight priority-planning policies and requires review of permits for consistency with said policies. On balance, the project does comply with said policies in that:
 - A. That existing neighborhood-serving retail uses be preserved and enhanced and future opportunities for resident employment in and ownership of such businesses be enhanced.

The proposal would have no adverse effect upon existing neighborhood-serving retail uses as it is a change in form of residential tenure.

B. That existing housing and neighborhood character be conserved and protected in order to preserve the cultural and economic diversity of our neighborhoods.

The proposal is a change in form of residential tenure and would not alter the existing housing and neighborhood character of the vicinity.

C. That the City's supply of affordable housing be preserved and enhanced,

No housing would be removed for this project.

D. That commuter traffic not impede MUNI transit service or overburden our streets or neighborhood parking.

The proposal is a change in form of residential tenure and would not affect public transit or neighborhood parking.

E. That a diverse economic base be maintained by protecting our industrial and service sectors from displacement due to commercial office development, and that future opportunities for resident employment and ownership in these sectors be enhanced.

The proposal is a change in form of residential tenure and would not involve the industrial or service sectors of the City.

F. That the City achieve the greatest possible preparedness to protect against injury and loss of life in an earthquake.

The proposal is subject to inspection by the Department of Building Inspection and will be required to make any code required repairs, including those related to life safety issues, prior to the recordation of the final condominium subdivision map.

G. That landmarks and historic buildings be preserved.

The proposal is a change in form of residential tenure and would not affect landmarks or historic buildings.

H. That our parks and open space and their access to sunlight and vistas be protected from development.

The proposal is a change in form of residential tenure and would not affect public parks or open space.

- 8. The Project is consistent with and would promote the general and specific purposes of the Code provided under Section 101.1(b) in that, as designed, the Project would contribute to the character and stability of the neighborhood and would constitute a beneficial development.
- 9. The Commission hereby finds that approval of the Condominium Conversion Subdivision would promote the health, safety and welfare of the City.

DECISION

That based upon the Record, the submissions by the Applicant, Department staff and other interested parties, the oral testimony presented to this Commission at the public hearings and all other written materials submitted by all parties, the Commission hereby **APPROVES Condominium Conversion Subdivision Application No. 2015-001475CND**.

I hereby certify that the Planning Commission ADOPTED the foregoing Motion on March 26, 2015.

Jonas Ionin Commission Secretary

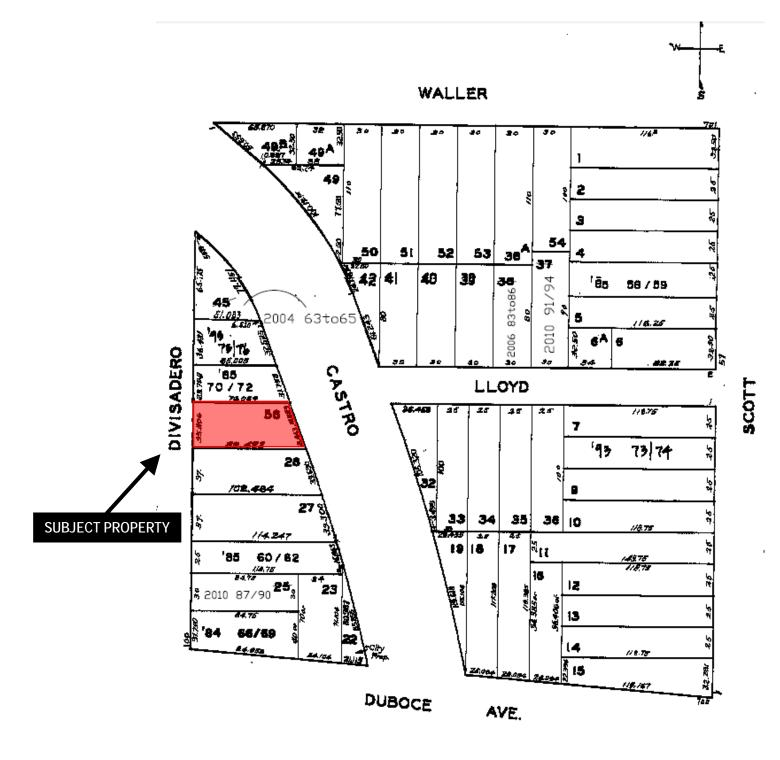
AYES:

NAYS:

ABSENT:

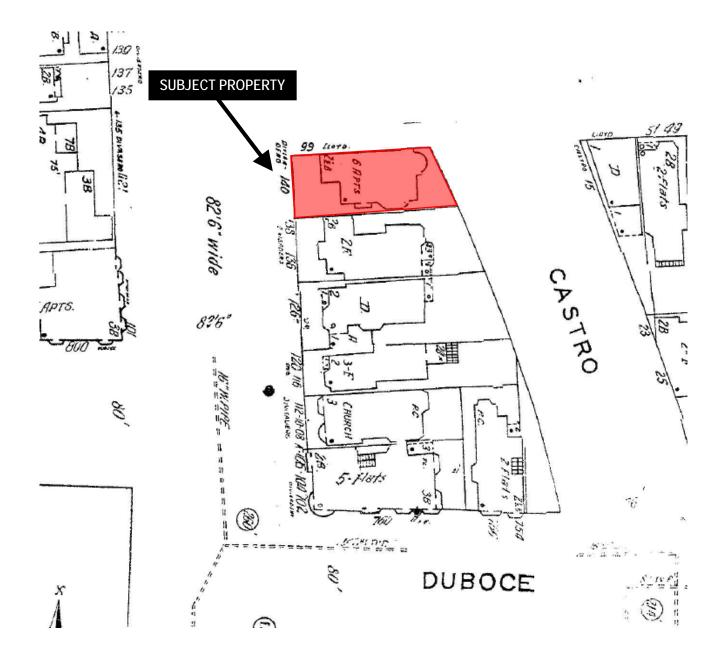
ADOPTED: March 26, 2015

Parcel Map





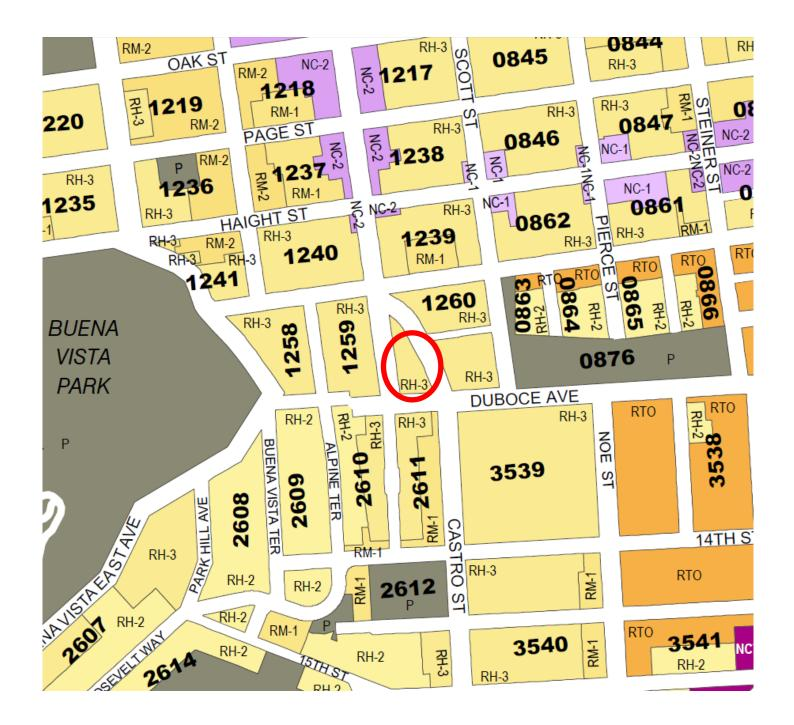
Sanborn Map*



*The Sanborn Maps in San Francisco have not been updated since 1998, and this map may not accurately reflect existing conditions.




Zoning Map



Ø

Aerial Photo (looking east)

SUBJECT PROPERTY



Site Photo



Site Photo 2 (Castro Street frontage)

