

SAN FRANCISCO PLANNING DEPARTMENT

Executive Summary Conditional Use

HEARING DATE: MARCH 19, 2015

Date:	March 12, 2015
Case No.:	2014-001938CUA
Project Address:	3657 Taraval Street
Zoning:	NC-1 (Neighborhood Commercial, Cluster)
	Taraval Street Restaurant Subdistrict
	40-X Height and Bulk District
Block/Lot:	2379/038
Project Sponsor:	Suheil Shatara
	Shatara Architecture, Inc.
	26 Lakeview Drive
	Daly City, CA 94015
Staff Contact:	Andrew Perry – (415) 575-9017
	<u>andrew.perry@sfgov.org</u>
Recommendation:	Approval with Conditions

1650 Mission St. Suite 400 San Francisco, CA 94103-2479

Reception: 415.558.6378

Fax: 415.558.6409

Planning Information: **415.558.6377**

PROJECT DESCRIPTION

The project sponsor seeks a Conditional Use Authorization pursuant to Planning Code Sections 303, 781.1(a), and 710.27 to allow a change of use from a vacant ground-floor Retail store to a Restaurant. The previous retail establishment sold windows and doors, however has been vacant for a few years. The proposed Restaurant would serve typical gastropub fare – burgers, sandwiches, salads, and some pasta dishes. The owner of the proposed business also owns and operates the nearby bar at 3639 Taraval St. (d.b.a. The Riptide). This bar has been permitted to operate until 2 a.m. as a continuation of a non-conforming use, and the owner also seeks Conditional Use Authorization for the subject Restaurant to operate until 2 a.m. The proposed Restaurant business is an independent neighborhood-serving use that is locally owned, which is encouraged throughout San Francisco.

The project also includes interior tenant improvements and minor alterations to the existing storefront, in keeping with Department standards. Additional windows will be added along the western façade (47th Ave.) to promote the transparency of active use areas, pursuant to Planning Code Section 145.1. The style of window will remain fixed, however new operable transom windows are proposed above, in keeping with the architectural language of the existing entry door and transom. The existing tenant space measures approximately 1,250 square feet, and the size would not change as part of the project. Except for the extension of operating hours, this proposed project would have otherwise qualified for the Community Business Priority Processing Program (CB3P), and placement on the Commission consent calendar.

SITE DESCRIPTION AND PRESENT USE

The project is located on the southeast corner of the intersection at Taraval Street and 47th Avenue, Block 2379, Lot 038. The subject property is located within the NC-1 (Neighborhood Commercial Cluster)

Executive Summary Hearing Date: March 19, 2015

District, the Taraval Street Restaurant Subdistrict, and the 40-X Height and Bulk District. The property is developed with a two-story mixed use building, with two residential units over two commercial storefronts. The current commercial space where the proposed project will locate is vacant, but was previously occupied by a retail store selling windows and doors; the other commercial space in the building is occupied by the "San Francisco Bay Asian Builders Association". Located on a corner parcel, the property has 52.5 feet of lot frontage along Taraval Street and 46 feet of frontage along 47th Avenue. The frontage of the project site is approximately 31.5 feet along Taraval St., and approximately 40.5 feet along 47th Ave.

SURROUNDING PROPERTIES AND NEIGHBORHOOD

The property is located within the Taraval Street Restaurant Subdistrict (RSUD), which is comprised of three distinct segments – the longest stretch located between 12th and 36th Avenues, with two smaller portions to the west. The farthest west segment of the Taraval Street RSUD is located in the Parkside neighborhood, and includes the commercial, residential and mixed-use properties fronting both sides of Taraval Street from 45th through 47th Avenues that are zoned Neighborhood Commercial Cluster (NC-1). NC-1 Districts are intended to serve as local neighborhood shopping districts, providing convenience retail goods and services for the immediately surrounding neighborhoods primarily during daytime hours. NC-1 commercial use provisions encourage the full range of neighborhood-serving convenience retail sales and services at the first story, however eating and drinking establishments are restricted, depending upon the intensity of such uses in nearby commercial districts.

The neighboring properties to the north and south of Taraval Street are primarily zoned for one- and twofamily houses, although there are also some areas of Residential Mixed, Low Density Zoning, which also contain some apartment buildings, though mostly scaled to low heights and moderate lot coverage. Great Highway and Ocean Beach are only a little more than a block away, to the west.

The immediate area around the subject property does appear to contain a concentration of eating and drinking uses within commercial frontages, pursuant to Planning Code Section 303(o). Currently, there is approximately 480 linear feet of commercial frontage within 300 linear feet of the Subject Property. Of this commercial frontage, 5 existing eating/drinking establishments occupy 230 linear feet, or approximately 48% of the commercial frontage. These establishments include one Limited Restaurant boba tea shop, two Restaurants ("Brother's Pizza" and a diner "Bashful Bull Too"), a retail grocery store with accessory sandwich shop, and a bar. The proposed Restaurant, due to its corner location, would increase the eating and drinking frontage by 72 linear feet bringing the percentage up to approximately 63% of the commercial frontage.

However, when considering total frontage (including non-commercial frontage) within the NC-1/Taraval Street RSUD district and within 300 feet, the existing and proposed percentage of eating and drinking uses is only 19.3 and 25.3%, respectively. Furthermore, when looking at the entirety of the Taraval Street RSUD, the existing percentage of eating/drinking frontage within commercial frontages is approximately 17.0%, and this proposal would only raise it to 17.5%.

ENVIRONMENTAL REVIEW

The Project is exempt from the California Environmental Quality Act ("CEQA") as a Class 1 categorical exemption.

Executive Summary Hearing Date: March 19, 2015

HEARING NOTIFICATION

ТҮРЕ	REQUIRED PERIOD	REQUIRED NOTICE DATE	ACTUAL NOTICE DATE	ACTUAL PERIOD
Classified News Ad	20 days	February 27, 2015	February 25, 2015	22 days
Posted Notice	20 days	February 27, 2015	February 27, 2015	20 days
Mailed Notice	20 days	February 27, 2015	February 24, 2015	23 days

The proposal requires a Section 312-neighborhood notification, which was conducted in conjunction with the conditional use authorization process.

PUBLIC COMMENT

- To date, the Department has received two communications in opposition to the proposal. These individuals expressed concerns regarding the late hours of the establishment and that this neighborhood did not need another restaurant bringing people into the area, nor the noise, trash, and traffic that accompanies it.
- The Department also received numerous communications in favor of the project, including 64 letters from residents of the neighborhood, and a petition of support signed by 84 individuals. One phone call was also received that supported the Restaurant overall, but was opposed to the extension of hours.
- Jorge Rivas, from the Mayor's Office of Economic and Workforce Development, and Katy Tang, District 4 Supervisor, have both submitted letters in support of the project.

ISSUES AND OTHER CONSIDERATIONS

- Per Planning Code Section 303(o), the Planning Commission shall consider the existing concentration of eating and drinking uses in the area. A recent field survey estimated that approximately 48% of commercial frontage zoned NC-1/Taraval Street RSUD and within 300 linear feet of the subject property is devoted to eating and drinking uses. The proposal would bring this percentage to 63%, which is above the threshold of 25% stated in Section 303(o). However, when considering total frontage (non-commercial included) within this zoning district and 300 feet radius, the existing and proposed percentages of eating and drinking uses are approximately 19.3 and 25.3% respectively.
- The subject commercial space has been vacant for a few years, and other retail establishments have not attempted to establish in this location. While vacant, this site has been the source of several nuisances in the neighborhood, with reports of housing squatters, illegal drug activity and gambling. There have been increased reports of vandalism in the neighborhood, and a need for heightened police presence based on information provided by the Taraval Police Station.
- The Restaurant is an independent neighborhood-serving use that is locally owned. The owners have established a good track record, and been heavily involved and invested in the community.
- The project will be subject to the standard Conditions of Approval for eating and drinking establishments including those pertaining to trash removal and general cleanliness.

• With the exception of the extension of hours, this project would otherwise have qualified for placement on the Commission's consent calendar, through the Community Business Priority Processing Program (CB3P).

REQUIRED COMMISSION ACTION

In order for the project to proceed, the Commission must grant conditional use authorization to allow the establishment of a Restaurant within the NC-1 area of the Taraval Street Restaurant Subdistrict, pursuant to Planning Code Sections 303 and 781.1(a). In addition, the Commission would need to grant conditional use authorization for the extension of operating hours until 2 a.m. within an NC-1 district, pursuant to Planning Code Section 710.27.

BASIS FOR RECOMMENDATION

- The project meets all applicable requirements of the Planning Code.
- The project is necessary and desirable because it contributes to the economic vitality of the neighborhood.
- The project is an independently owned and operated business, which will create new job opportunities in the neighborhood.
- The project would fill a vacant commercial storefront, and the previous retail tenant did not provide convenience goods and services to the neighborhood, but instead specialty goods to a broader market.
- Another retail establishment has not pursued moving into the vacant storefront, which has become a nuisance in the neighborhood, so the Restaurant represents a needed improvement.
- The project is within close access to public transit, specifically the L-Taraval Muni metro line, therefore customers should not adversely affect traffic.
- The business owner has cultivated a positive relationship with the neighborhood through operation of the nearby bar, The Riptide.
- The business is not a Formula Retail use and would serve the immediate neighborhood.
- The extension of hours has generated some contention among the neighborhood, and with very few exceptions, most of the establishments in the two western portions of the Taraval Street Restaurant Subdistrict are closed by 11pm.

RECOMMENDATION:	Approval with Conditions	

Attachments:

Parcel Map Sanborn Map Zoning Map Aerial Photographs Site Photographs Letters of Support from MOEWD and District 4 Supervisor Reduced Plans

\square	Executive Summary	\square	Project sponsor submittal
\square	Draft Motion		Drawings: Existing Conditions
	Environmental Determination		Check for legibility
\square	Zoning District Map		Drawings: Proposed Project
	Height & Bulk Map		Check for legibility
\boxtimes	Parcel Map		3-D Renderings (new construction or significant addition)
\square	Sanborn Map		Check for legibility
\square	Aerial Photo		Wireless Telecommunications Materials
	Context Photos		Health Dept. review of RF levels
\square	Site Photos		RF Report
			Community Meeting Notice
			Housing Documents
			Inclusionary Affordable Housing Program: Affidavit for Compliance

Exhibits above marked with an "X" are included in this packet

_____AWP _____

Planner's Initials

AP: G:\Documents\CUs\2014-001938CUA - 3657 Taraval\Report\3657 Taraval_ExecutiveSummary.doc



SAN FRANCISCO PLANNING DEPARTMENT

Subject to: (Select only if applicable)

- $\hfill\square$ Affordable Housing (Sec. 415)
- □ Jobs Housing Linkage Program (Sec. 413)
- □ Downtown Park Fee (Sec. 412)
- $\hfill\square$ First Source Hiring (Admin. Code)
- \Box Child Care Requirement (Sec. 414)
- Other

Planning Commission Draft Motion

HEARING DATE: MARCH 19, 2015

Date:	March 12, 2015
Case No.:	2014-001938CUA
Project Address:	3657 TARAVAL STREET
Zoning:	NC-1 (Neighborhood Commercial, Cluster)
	Taraval Street Restaurant Subdistrict
	40-X Height and Bulk District
Block/Lot:	2379/038
Project Sponsor:	Suheil Shatara
	Shatara Architecture, Inc.
	26 Lakeview Drive
	Daly City, CA 94015
Staff Contact:	Andrew Perry – (415) 575-9017
	andrew.perry@sfgov.org

1650 Mission St. Suite 400 San Francisco, CA 94103-2479

Reception: 415.558.6378

Fax: 415.558.6409

Planning Information: 415.558.6377

ADOPTING FINDINGS RELATING TO THE APPROVAL OF CONDITIONAL USE AUTHORIZATION PURSUANT TO SECTIONS 303, 781.1(a), and 710.27 OF THE PLANNING CODE FOR A CHANGE OF USE TO ESTABLISH A RESTAURANT WITHIN THE NC-1 (CLUSTER, NEIGHBORHOOD COMMERCIAL) DISTRICT, THE TARAVAL STREET RESTAURANT SUBDISTRICT, AND A 40-X HEIGHT AND BULK DISTRICT.

PREAMBLE

On November 21, 2014 Suheil Shatara (hereinafter "Project Sponsor") filed an application with the Planning Department (hereinafter "Department") for Conditional Use Authorization under Planning Code Section(s) 303, 781.1(a), and 710.27 for a change of use to establish a Restaurant with extended hours of operation within the NC-1 (Cluster, Neighborhood Commercial) District, the Taraval Street Restaurant Subdistrict, and a 40-X Height and Bulk District.

On March 19, 2015, the San Francisco Planning Commission (hereinafter "Commission") conducted a duly noticed public hearing at a regularly scheduled meeting on Conditional Use Application No. 2014-001938CUA.

The Project is exempt from the California Environmental Quality Act ("CEQA") as a Class 1 categorical exemption under CEQA.

The Commission has heard and considered the testimony presented to it at the public hearing and has further considered written materials and oral testimony presented on behalf of the applicant, Department staff, and other interested parties.

MOVED, that the Commission hereby authorizes the Conditional Use requested in Application No. 2014-001938CUA, subject to the conditions contained in "EXHIBIT A" of this motion, based on the following findings:

FINDINGS

Having reviewed the materials identified in the preamble above, and having heard all testimony and arguments, this Commission finds, concludes, and determines as follows:

- 1. The above recitals are accurate and constitute findings of this Commission.
- 2. Site Description and Present Use. The project is located on the southeast corner of the intersection at Taraval Street and 47th Avenue, Block 2379, Lot 038. The subject property is located within the NC-1 (Neighborhood Commercial Cluster) District, the Taraval Street Restaurant Subdistrict, and the 40-X Height and Bulk District. The property is developed with a two-story mixed use building, with three residential units over two commercial storefronts. The current commercial space where the proposed project will locate is vacant, but was previously occupied by a retail store selling windows and doors; the other commercial space in the building is occupied by the "San Francisco Bay Asian Builders Association". The subject commercial space has been vacant for a few years, and other retail establishments have not attempted to establish in this location. While vacant, this site has been the source of several nuisances in the neighborhood, with reports of housing squatters, illegal drug activity and gambling. There have been increased reports of vandalism in the neighborhood, and a need for heightened police presence based on information provided by the Taraval Police Station. Located on a corner parcel, the property has 52.5 feet of lot frontage along Taraval Street and 46 feet of frontage along 47th Avenue, with 100% lot coverage by the building. The frontage of the project site is approximately 31.5 feet along Taraval St., and approximately 40.5 feet along 47th Ave.
- 3. **Surrounding Properties and Neighborhood.** The property is located within the Taraval Street Restaurant Subdistrict (RSUD), which is comprised of three distinct segments the longest stretch between 12th and 36th Avenues, with two smaller portions to the west. The farthest west segment of the Taraval Street RSUD is located in the Parkside neighborhood, and includes the commercial, residential and mixed-use properties fronting both sides of Taraval Street from 45th through 47th Avenues that are zoned Neighborhood Commercial Cluster (NC-1). NC-1 Districts are intended to serve as local neighborhood shopping districts, providing convenience retail goods and services for the immediately surrounding neighborhoods primarily during daytime hours. NC-1 commercial use provisions encourage the full range of neighborhood-serving convenience retail sales and services at the first story, however eating and drinking

establishments are restricted, depending upon the intensity of such uses in nearby commercial districts.

The neighboring properties to the north and south of Taraval Street are primarily zoned for oneand two-family houses, although there are also some areas of Residential Mixed, Low Density Zoning, which also contain some apartment buildings, though mostly scaled to low heights and moderate lot coverage. Great Highway and Ocean Beach are a little more than a block away to the west.

The immediate area around the subject property does appear to contain a concentration of eating and drinking uses within commercial frontages, pursuant to Planning Code Section 303(o). Currently, there is approximately 480 linear feet of commercial frontage within 300 linear feet of the subject property. Of this commercial frontage, 5 existing eating/drinking establishments occupy 230 linear feet, or approximately 48% of the commercial frontage. These establishments include one Limited Restaurant boba tea shop, two Restaurants ("Brother's Pizza" and a diner "Bashful Bull Too"), a retail grocery store with accessory sandwich shop, and a bar. The proposed Restaurant, due to its corner location, would increase the eating and drinking frontage by 72 linear feet bringing the percentage up to approximately 63% of the commercial frontage.

However, when considering total frontage (including non-commercial frontage) within the NC-1/Taraval Street RSUD district and within 300 feet, the existing and proposed percentage of eating and drinking uses is only 19.3 and 25.3%, respectively. Furthermore, when looking at the entirety of the Taraval Street RSUD, the existing percentage of eating/drinking frontage within commercial frontages is approximately 17%, and this proposal would only raise it to 17.5%.

4. **Project Description.** The project sponsor seeks a Conditional Use Authorization pursuant to Planning Code Sections 303, 781.1(a), and 710.27 to allow a change of use from a vacant ground-floor Retail store to a Restaurant. The proposed Restaurant would serve typical gastropub fare – burgers, sandwiches, salads, and some pasta dishes. The owner of the proposed business also owns and operates the nearby bar at 3639 Taraval St. (d.b.a. The Riptide). This bar has been permitted to operate until 2 a.m. as a continuation of a non-conforming use, and the owner also seeks Conditional Use Authorization for the subject Restaurant to operate until 2 a.m. The proposed Restaurant business is an independent neighborhood-serving use that is locally owned, which is encouraged throughout San Francisco.

This operation will be relatively small with a cook, manager, and only a couple of servers; the employees will largely come from the immediate neighborhood, and so will be able to walk, bike, skateboard, or take public transit into work. There will be few deliveries to the Restaurant, as most of the food will be picked up by the owner or a business partner from farmer's markets, or other small distributors in the area. Any other deliveries will occur once a week, and would be small, coinciding with the market that is located up the street. The Restaurant would primarily cater to those dining-in, and does not anticipate large volumes coming into the neighborhood for carry-out purposes.

The project also includes interior tenant improvements and minor alterations to the existing storefront, in keeping with Department standards. Additional windows will be added along the western façade to promote the transparency of active use areas, pursuant to Planning Code Section 145.1. The style of window will remain fixed, however new operable transom windows are proposed above, in keeping with the architectural language of the existing entry door and transom. The existing tenant space measures approximately 1,250 square feet, and the size would not change as part of the project. Except for the extension of operating hours, this proposed project would have otherwise qualified for the Community Business Priority Processing Program (CB3P), and placement on the Commission consent calendar.

5. **Public Comment**. To date, the Department has received two communications in opposition to the proposal. These individuals expressed concerns regarding the late hours of the establishment and that this neighborhood did not need another restaurant bringing people into the area, nor the noise, trash, and traffic that accompanies it.

The Department also received numerous communications in favor of the project, including 64 letters from residents of the neighborhood, and a petition of support signed by 84 individuals. One phone call was also received that supported the Restaurant overall, but was opposed to the extension of hours.

Jorge Rivas, from the Mayor's Office of Economic and Workforce Development, and Katy Tang, District 4 Supervisor, have both submitted letters in support of the project.

- 6. **Planning Code Compliance:** The Commission finds that the Project is consistent with the relevant provisions of the Planning Code in the following manner:
 - A. **Taraval Street Restaurant Subdistrict.** Planning Code Section 781.1(a) states that Restaurants, as defined in Section 790.91 of the Planning Code, are permitted as conditional uses on the first story and below.

The proposed Restaurant is located on the first story only.

B. **Hours of Operation.** Planning Code Section 710.27 states that a Conditional Use Authorization is required for maintaining hours of operation from 11p.m. to 2 a.m, as defined by Planning Code Section 790.48.

The desired hours of operation for the proposed Restaurant are 11 a.m. to 2 a.m. everyday. There is only one other use in the immediate area which is open until 2 a.m, and that is the bar at the adjacent parcel (d.b.a. The Riptide), which is under the same ownership as the proposed Restaurant. The owner seeks this extension of hours to simplify staffing and management needs between the two establishments. Aside from the bar and with only a few other exceptions, almost all other establishments in the two western portions of the Taraval Street Restaurant Subdistrict are closed by 11pm, though some are permitted to extend hours around weekends. C. **Rear Yard Requirement in the NC-1 District.** Planning Code Section 134 states that the minimum rear yard depth shall be equal to 25 percent of the total depth of a lot in which it is situated, but in no case less than 15 feet.

The existing building is a noncomplying structure with respect to the rear yard, in that there is 100% lot coverage. The proposal does not include any structural expansion, and therefore won't increase the discrepancy of the nonconformity.

D. **Parking**. Planning Section 151 of the Planning Code requires off-street parking for every 200 square-feet of occupied floor area, where the occupied floor area exceeds 5,000 square-feet.

The Subject Property contains approximately 1,250 square-feet of occupied floor area and thus does not require any off-street parking.

E. Street Frontage in Neighborhood Commercial Districts. Section 145.1 of the Planning Code requires that within NC Districts, space for active uses shall be provided within the first 25 feet of building depth on the ground floor and 15 feet on floors above from any facade facing a street at least 30 feet in width. In addition, the floors of street-fronting interior spaces housing non-residential active uses and lobbies shall be as close as possible to the level of the adjacent sidewalk at the principal entrance to these spaces. Frontages with active uses that must be fenestrated with transparent windows and doorways for no less than 60 percent of the street frontage at the ground level and allow visibility to the inside of the building. The use of dark or mirrored glass shall not count towards the required transparent area. Any decorative railings or grillwork, other than wire mesh, which is placed in front of or behind ground floor windows, shall be at least 75 percent open to perpendicular view. Rolling or sliding security gates shall consist of open grillwork rather than solid material, so as to provide visual interest to pedestrians when the gates are closed, and to permit light to pass through mostly unobstructed. Gates, when both open and folded or rolled as well as the gate mechanism, shall be recessed within, or laid flush with, the building facade.

The subject commercial space has approximately 28 feet of frontage along Taraval Street with approximately 23 feet devoted to either the restaurant entrance or window space. Along 47th Avenue, there is approximately 41 feet of frontage, with 18 feet devoted to window space after Project modifications. The windows are clear and unobstructed. There are minimal changes proposed to the commercial frontage, and would generally improve upon existing conditions. Fixed windows with additional operable transom windows above will be used, drawing from the existing language of the transom over the entry doorway. The existing brick bulkhead will be restored and extended along the 47th Ave. façade along the full window length.

F. **Signage**. Currently, there is not a proposed sign program on file with the Planning Department. The proposed business does not have a name as of this writing. Any proposed signage will be subject to the review and approval of the Planning Department.

- 7. **Planning Code Section 303** establishes criteria for the Planning Commission to consider when reviewing applications for Conditional Use approval. On balance, the project does comply with said criteria in that:
 - A. The proposed new uses and building, at the size and intensity contemplated and at the proposed location, will provide a development that is necessary or desirable, and compatible with, the neighborhood or the community.

The size of the proposed Restaurant is in keeping with other storefronts on the block face. The proposed Restaurant will not impact traffic or parking in the District because it is both neighborhood-serving and is well served by public transit. Furthermore, by occupying a vacant storefront the Project will create new service-sector employment opportunities for local residents, and contribute to the economic vitality of the neighborhood.

While this Project would further exacerbate the concentration of eating/drinking establishments in the nearby vicinity, this is in part due to the limited number of commercial storefronts that exist here. Even small frontages would greatly increase the overall concentration percentage, and with a corner location, this Project results in an even greater increase. However, given the support of nearby residents, the District Supervisor's Office, and the Mayor's Office of Economic and Workforce Development, this Restaurant is significantly more desirable than the existing vacant storefront, which attracted squatters, generated numerous complaints, and required increased police attention.

- B. The proposed project will not be detrimental to the health, safety, convenience or general welfare of persons residing or working in the vicinity. There are no features of the project that could be detrimental to the health, safety or convenience of those residing or working the area, in that:
 - i. Nature of proposed site, including its size and shape, and the proposed size, shape and arrangement of structures;

The height and bulk of the existing building will remain the same and will not alter the existing appearance or character of the project vicinity.

ii. The accessibility and traffic patterns for persons and vehicles, the type and volume of such traffic, and the adequacy of proposed off-street parking and loading;

The Planning Code does not require parking or loading for an approximately 1,250 square-foot Restaurant. The proposed use is designed to meet the needs of the immediate neighborhood and should not generate significant amounts of vehicular trips from the immediate neighborhood or citywide, especially given its location off a prominent MUNI line.

iii. The safeguards afforded to prevent noxious or offensive emissions such as noise, glare, dust and odor;

The proposed use is subject to the standard conditions of approval for Restaurants and outlined in *Exhibit A. Conditions 12 and 13 specifically obligates the project sponsor to mitigate odor and noise generated by the restaurant use.*

iv. Treatment given, as appropriate, to such aspects as landscaping, screening, open spaces, parking and loading areas, service areas, lighting and signs;

The proposed Restaurant does not require any additional landscaping, and screening shall be in accordance with Condition 6 of Exhibit A. Any proposed signage shall be subject to review by the Planning Department and required to meet all applicable provisions set forth in Article 6, and specified in Condition 7.

C. That the use as proposed will comply with the applicable provisions of the Planning Code and will not adversely affect the General Plan.

The Project complies with all relevant requirements and standards of the Planning Code and is consistent with objectives and policies of the General Plan as detailed below.

D. That the use as proposed would provide development that is in conformity with the purpose of the applicable Neighborhood Commercial District.

The proposed project is consistent with the stated purposed of NC-1 Districts in that the intended use is located at the ground floor, and will provide a compatible neighborhood-serving use for the immediately surrounding neighborhoods during permitted hours.

E. That the existing concentration of eating and drinking uses in the area should not exceed 25% of the total commercial frontage as measured in linear feet within the immediate area of the subject site. For the puposes of Section 303(o) of the Code, the immediate area shall be defined as all properties located within 300' of the subject property and also located within the same zoning district.

The existing total commercial frontage within 300 feet of the Subject Property is approximately 480 linear feet (including the subject property and the existing vacant storefront), and the existing concentration of eating and drinking uses within 300 feet is approximately 230 linear feet, or roughly 48%. The Project would bring the eating and drinking use total frontage to approximately 305 linear feet, or roughly 63.5%. Both existing and proposed concentrations exceed the 25% threshold.

8. **General Plan Compliance.** The Project is, on balance, consistent with the following Objectives and Policies of the General Plan:

NEIGHBORHOOD COMMERCE

Objectives and Policies

OBJECTIVE 1:

MANAGE ECONOMIC GROWTH AND CHANGE TO ENSURE ENHANCEMENT OF THE TOTAL CITY LIVING AND WORKINIG ENVIRONMENT.

Policy 1.1:

Encourage development which provides substantial net benefits and minimizes undesirable consequences. Discourage development that has substantial undesirable consequences that cannot be mitigated.

Policy 1.2:

Assure that all commercial and industrial uses meet minimum, reasonable performance standards.

Policy 1.3:

Locate commercial and industrial activities according to a generalized commercial and industrial land use plan.

The proposed development will utilize an existing vacant commercial storefront to provide desirable goods and services to the neighborhood. It is independently owned and operated and will provide resident employment opportunities to those in the community. Furthermore, the Project Site is located within a Neighborhood Commercial, Cluster (NC-1) District and is thus consistent with activities in this neighborhood and within the commercial land use plan.

OBJECTIVE 2:

MAINTAIN AND ENHANCE A SOUND AND DIVERSE ECONOMIC BASE AND FISCAL STRUCTURE FOR THE CITY.

Policy 2.1:

Seek to retain existing commercial and industrial activity and to attract new such activity to the City.

The Project will establish a new Restaurant in an existing vacant commercial storefront that could generate additional pedestrian activity to the area. This will contribute to the diverse economic base of the City.

OBJECTIVE 6:

MAINTAIN AND STRENGTHEN VIABLE NEIGHBORHOOD COMMERCIAL AREAS EASILY ACCESSIBLE TO CITY RESIDENTS.

Policy 6.1:

Ensure and encourage the retention and provision of neighborhood-serving goods and services in the city's neighborhood commercial districts, while recognizing and encouraging diversity among the districts.

No commercial tenant would be displaced, as the storefront is vacant, and the project would not prevent the district from achieving optimal diversity in the types of goods and services available in the neighborhood.

The following guidelines, in addition to others in this objective for neighborhood commercial districts, should be employed in the development of overall district zoning controls as well as in the review of individual permit applications, which require case-by-case review and City Planning Commission approval. Pertinent guidelines may be applied as conditions of approval of individual permit applications. In general, uses should be encouraged which meet the guidelines; conversely, uses should be discouraged which do not.

Eating and Drinking Establishments

Eating and drinking establishments include bars, sit-down restaurants, fast food restaurants, selfservice restaurants, and take-out food. Associated uses, which can serve similar functions and create similar land use impacts, include ice cream stores, bakeries and cookie stores. Guidelines for eating and drinking establishments are needed to achieve the following purposes:

- Regulate the distribution and proliferation of eating and drinking establishments, especially in districts experiencing increased commercial activity;
- Control nuisances associated with their proliferation;
- Preserve storefronts for other types of local-serving businesses; and
- Maintain a balanced mix of commercial goods and services.
- The regulation of eating and drinking establishments should consider the following:
- Balance of retail sales and services;
- Current inventory and composition of eating and drinking establishments;
- Total occupied commercial linear frontage, relative to the total district frontage;
- Uses on surrounding properties;
- Available parking facilities, both existing and proposed;
- Existing traffic and parking congestion; and
- Potential impacts on the surrounding community.

There is a concern with the potential over-concentration of food-service establishments. The Commerce and Industry Element of the General Plan contains Guidelines for Specific Uses. For eating and drinking establishments, the Guidelines state, "the balance of commercial uses may be threatened when eating and drinking establishments occupy more than 20% of the total occupied commercial frontage." Planning staff has performed a site survey of the NC-1 District which contains the proposed building. With the proposed Restaurant use, approximately 63% of the frontage of this NC-1 District is attributed to eating and drinking establishments. While this is over the concentration, the neighborhood has overwhelmingly come out in support of the Project.

Policy 6.2:

Promote economically vital neighborhood commercial districts which foster small business enterprises and entrepreneurship and which are responsive to the economic and technological innovation in the marketplace and society.

An independent entrepreneur is sponsoring the proposal. The proposed use is a neighborhood serving use. This is not a Formula Retail use.

TRANSPORTATION ELEMENT

Objectives and Policies

OBJECTIVE 1:

MEET THE NEEDS OF ALL RESIDENTS AND VISITORS FOR SAFE, CONVENIENT AND INEXPENSIVE TRAVEL WITHIN SAN FRANCISCO AND BETWEEN THE CITY AND OTHER PARTS OF THE REGION WHILE MAINTAINING THE HIGH QUALITY LIVING ENVIRONMENT OF THE BAY AREA.

Policy 1.3:

Give priority to public transit and other alternatives to the private automobile as the means of meeting San Francisco's transportation needs, particularly those of commuters.

The Project is located in an area well-served by public transit, minimizing the need for private automobiles.

- 9. **Planning Code Section 101.1(b)** establishes eight priority-planning policies and requires review of permits for consistency with said policies. On balance, the project does comply with said policies in that:
 - A. That existing neighborhood-serving retail uses be preserved and enhanced and future opportunities for resident employment in and ownership of such businesses be enhanced.

The Project enhances the neighborhood by having occupied a vacant commercial space with a locallyowned Restaurant use that will provide new job opportunities for community residents.

B. That existing housing and neighborhood character be conserved and protected in order to preserve the cultural and economic diversity of our neighborhoods.

The Project will occupy an existing space for a commercial use and will preserve the existing housing and neighborhood character. The residential units above the tenant space will not be affected.

C. That the City's supply of affordable housing be preserved and enhanced,

No housing will be removed for this Project.

D. That commuter traffic not impede MUNI transit service or overburden our streets or neighborhood parking.

Traffic conditions will remain substantially unaltered by the Project because the use is a neighborhoodserving business that can easily be frequented by foot, bicycle, or public transportation. Additionally, the Project is served by public transit with the MUNI L-Taraval streetcar line, so it should not overburden the City's streets or neighborhood parking. MUNI transit should also not be overburdened as it is a reasonably sized use for the district.

E. That a diverse economic base be maintained by protecting our industrial and service sectors from displacement due to commercial office development, and that future opportunities for resident employment and ownership in these sectors be enhanced.

The Project will not displace any service or industry establishment. The project will not affect industrial or service sector uses or related employment opportunities. Ownership of industrial or service sector businesses will not be affected by this project.

F. That the City achieve the greatest possible preparedness to protect against injury and loss of life in an earthquake.

The Project is designed and will be constructed to conform to the structural and seismic safety requirements of the City Building Code, upgrading from the existing conditions. This proposal will not impact the property's ability to withstand an earthquake.

G. That landmarks and historic buildings be preserved.

A landmark or historic building does not occupy the Project site.

H. That our parks and open space and their access to sunlight and vistas be protected from development.

The project will have no negative impact on existing parks and open spaces, and will not include any changes to the existing building envelope.

- 10. The Project is consistent with and would promote the general and specific purposes of the Code provided under Section 101.1(b) in that, as designed, the Project would contribute to the character and stability of the neighborhood and would constitute a beneficial development.
- 11. The Commission hereby finds that approval of the Conditional Use authorization would promote the health, safety and welfare of the City.

DECISION

That based upon the Record, the submissions by the Applicant, the staff of the Department and other interested parties, the oral testimony presented to this Commission at the public hearings, and all other written materials submitted by all parties, the Commission hereby **APPROVES Conditional Use Application No. 2014-001938CUA** subject to the following conditions attached hereto as "EXHIBIT A" in general conformance with plans on file, dated October 27, 2014, and stamped "EXHIBIT B", which is incorporated herein by reference as though fully set forth.

APPEAL AND EFFECTIVE DATE OF MOTION: Any aggrieved person may appeal this Conditional Use Authorization to the Board of Supervisors within thirty (30) days after the date of this Motion No. XXXXX. The effective date of this Motion shall be the date of this Motion if not appealed (After the 30-day period has expired) OR the date of the decision of the Board of Supervisors if appealed to the Board of Supervisors. For further information, please contact the Board of Supervisors at (415) 554-5184, City Hall, Room 244, 1 Dr. Carlton B. Goodlett Place, San Francisco, CA 94102.

Protest of Fee or Exaction: You may protest any fee or exaction subject to Government Code Section 66000 that is imposed as a condition of approval by following the procedures set forth in Government Code Section 66020. The protest must satisfy the requirements of Government Code Section 66020(a) and must be filed within 90 days of the date of the first approval or conditional approval of the development referencing the challenged fee or exaction. For purposes of Government Code Section 66020, the date of imposition of the fee shall be the date of the earliest discretionary approval by the City of the subject development.

If the City has not previously given Notice of an earlier discretionary approval of the project, the Planning Commission's adoption of this Motion, Resolution, Discretionary Review Action or the Zoning Administrator's Variance Decision Letter constitutes the approval or conditional approval of the development and the City hereby gives **NOTICE** that the 90-day protest period under Government Code Section 66020 has begun. If the City has already given Notice that the 90-day approval period has begun for the subject development, then this document does not re-commence the 90-day approval period.

I hereby certify that the Planning Commission ADOPTED the foregoing Motion on March 19, 2015.

Jonas P. Ionin Commission Secretary

AYES:

NAYS:

ABSENT:

ADOPTED: March 19, 2015

EXHIBIT A

AUTHORIZATION

This authorization is for a conditional use to allow a Restaurant located at 3657 Taraval Street, Block 2379, and Lot 038, pursuant to Planning Code Section(s) 303 and 781.1(a) within the Taraval Street Restaurant Subdistrict in a Neighborhood Commercial, Cluster (NC-1) and a 40-X Height and Bulk District; in general conformance with plans, dated October 27, 2014, and stamped "EXHIBIT B" included in the docket for Case No. 2014-001938CUA and subject to conditions of approval reviewed and approved by the Commission on March 19, 2015 under Motion No **XXXXXX**. This authorization and the conditions contained herein run with the property and not with a particular Project Sponsor, business, or operator.

RECORDATION OF CONDITIONS OF APPROVAL

Prior to the issuance of the building permit or commencement of use for the Project the Zoning Administrator shall approve and order the recordation of a Notice in the Official Records of the Recorder of the City and County of San Francisco for the subject property. This Notice shall state that the project is subject to the conditions of approval contained herein and reviewed and approved by the Planning Commission on March 19, 2015 under Motion No **XXXXXX**.

PRINTING OF CONDITIONS OF APPROVAL ON PLANS

The conditions of approval under the 'Exhibit A' of this Planning Commission Motion No. **XXXXXX** shall be reproduced on the Index Sheet of construction plans submitted with the Site or Building permit application for the Project. The Index Sheet of the construction plans shall reference to the Conditional Use authorization and any subsequent amendments or modifications.

SEVERABILITY

The Project shall comply with all applicable City codes and requirements. If any clause, sentence, section or any part of these conditions of approval is for any reason held to be invalid, such invalidity shall not affect or impair other remaining clauses, sentences, or sections of these conditions. This decision conveys no right to construct, or to receive a building permit. "Project Sponsor" shall include any subsequent responsible party.

CHANGES AND MODIFICATIONS

Changes to the approved plans may be approved administratively by the Zoning Administrator. Significant changes and modifications of conditions shall require Planning Commission approval of a new Conditional Use authorization.

Conditions of Approval, Compliance, Monitoring, and Reporting

PERFORMANCE

1. **Validity.** The authorization and right vested by virtue of this action is valid for three (3) years from the effective date of the Motion. The Department of Building Inspection shall have issued a Building Permit or Site Permit to construct the project and/or commence the approved use within this three-year period.

For information about compliance, contact Code Enforcement, Planning Department at 415-575-6863, <u>www.sf-planning.org</u>

2. **Expiration and Renewal.** Should a Building or Site Permit be sought after the three (3) year period has lapsed, the project sponsor must seek a renewal of this Authorization by filing an application for an amendment to the original Authorization or a new application for Authorization. Should the project sponsor decline to so file, and decline to withdraw the permit application, the Commission shall conduct a public hearing in order to consider the revocation of the Authorization. Should the Commission not revoke the Authorization following the closure of the public hearing, the Commission shall determine the extension of time for the continued validity of the Authorization.

For information about compliance, contact Code Enforcement, Planning Department at 415-575-6863, <u>www.sf-planning.org</u>

3. **Diligent pursuit.** Once a site or Building Permit has been issued, construction must commence within the timeframe required by the Department of Building Inspection and be continued diligently to completion. Failure to do so shall be grounds for the Commission to consider revoking the approval if more than three (3) years have passed since this Authorization was approved.

For information about compliance, contact Code Enforcement, Planning Department at 415-575-6863, <u>www.sf-planning.org</u>

4. **Extension.** All time limits in the preceding three paragraphs may be extended at the discretion of the Zoning Administrator where implementation of the project is delayed by a public agency, an appeal or a legal challenge and only by the length of time for which such public agency, appeal or challenge has caused delay.

For information about compliance, contact Code Enforcement, Planning Department at 415-575-6863, <u>www.sf-planning.org</u>

5. **Conformity with Current Law.** No application for Building Permit, Site Permit, or other entitlement shall be approved unless it complies with all applicable provisions of City Codes in effect at the time of such approval.

For information about compliance, contact Code Enforcement, Planning Department at 415-575-6863, <u>www.sf-planning.org</u>

DESIGN

6. **Rooftop Mechanical Equipment.** Pursuant to Planning Code 141, the Project Sponsor shall submit a roof plan to the Planning Department prior to Planning approval of the building permit application. Rooftop mechanical equipment, if any is proposed as part of the Project, is required to be screened so as not to be visible from any point at or below the roof level of the subject building.

For information about compliance, contact the Case Planner, Planning Department at 415-558-6378, <u>www.sf-planning.org</u>

7. **Signage.** Any signs on the property shall be made to comply with the requirements of Article 6 of the Planning Code.

MONITORING

- 8. Enforcement. Violation of any of the Planning Department conditions of approval contained in this Motion or of any other provisions of Planning Code applicable to this Project shall be subject to the enforcement procedures and administrative penalties set forth under Planning Code Section 176 or Section 176.1. The Planning Department may also refer the violation complaints to other city departments and agencies for appropriate enforcement action under their jurisdiction. *For information about compliance, contact Code Enforcement, Planning Department at 415-575-6863, www.sf-planning.org*
- 9. **Revocation due to Violation of Conditions.** Should implementation of this Project result in complaints from interested property owners, residents, or commercial lessees which are not resolved by the Project Sponsor and found to be in violation of the Planning Code and/or the specific conditions of approval for the Project as set forth in Exhibit A of this Motion, the Zoning Administrator shall refer such complaints to the Commission, after which it may hold a public hearing on the matter to consider revocation of this authorization.

For information about compliance, contact Code Enforcement, Planning Department at 415-575-6863, <u>www.sf-planning.org</u>

OPERATION

- 10. **Garbage, Recycling, and Composting Receptacles.** Garbage, recycling, and compost containers shall be kept within the premises and hidden from public view, and placed outside only when being serviced by the disposal company. Trash shall be contained and disposed of pursuant to garbage and recycling receptacles guidelines set forth by the Department of Public Works. *For information about compliance, contact Bureau of Street Use and Mapping, Department of Public Works at* 415-554-.5810, <u>http://sfdpw.org</u>
- 11. **Sidewalk Maintenance.** The Project Sponsor shall maintain the main entrance to the building and all sidewalks abutting the subject property in a clean and sanitary condition in compliance with the Department of Public Works Streets and Sidewalk Maintenance Standards. *For information about compliance, contact Bureau of Street Use and Mapping, Department of Public Works,* 415-695-2017, <u>http://sfdpw.org</u>

12. **Noise Control.** The premises shall be adequately soundproofed or insulated for noise and operated so that incidental noise shall not be audible beyond the premises or in other sections of the building and fixed-source equipment noise shall not exceed the decibel levels specified in the San Francisco Noise Control Ordinance.

For information about compliance with the fixed mechanical objects such as rooftop air conditioning, restaurant ventilation systems, and motors and compressors with acceptable noise levels, contact the Environmental Health Section, Department of Public Health at (415) 252-3800, <u>www.sfdph.org</u>

For information about compliance with the construction noise, contact the Department of Building Inspection, 415-558-6570, <u>www.sfdbi.org</u>

For information about compliance with the amplified sound including music and television contact the Police Department at 415-553-0123, <u>www.sf-police.org</u>

13. **Odor Control.** While it is inevitable that some low level of odor may be detectable to nearby residents and passersby, appropriate odor control equipment shall be installed in conformance with the approved plans and maintained to prevent any significant noxious or offensive odors from escaping the premises.

For information about compliance with odor or other chemical air pollutants standards, contact the Bay Area Air Quality Management District, (BAAQMD), 1-800-334-ODOR (6367), <u>www.baaqmd.gov</u> and Code Enforcement, Planning Department at 415-575-6863, <u>www.sf-planning.org</u>

14. **Community Liaison.** Prior to issuance of a building permit to construct the project and implement the approved use, the Project Sponsor shall appoint a community liaison officer to deal with the issues of concern to owners and occupants of nearby properties. The Project Sponsor shall provide the Zoning Administrator with written notice of the name, business address, and telephone number of the community liaison. Should the contact information change, the Zoning Administrator shall be made aware of such change. The community liaison shall report to the Zoning Administrator what issues, if any, are of concern to the community and what issues have not been resolved by the Project Sponsor.

For information about compliance, contact Code Enforcement, Planning Department at 415-575-6863, <u>www.sf-planning.org</u>

15. **Hours of Operation.** The subject establishment is limited to the following hours of operation: Sunday through Saturday from 6:00a.m. to 11:00p.m.

For information about compliance, contact Code Enforcement, Planning Department at 415-575-6863, <u>www.sf-planning.org</u>

Exhibits

SAN FRANCISCO PLANNING DEPARTMENT

Block Book Map

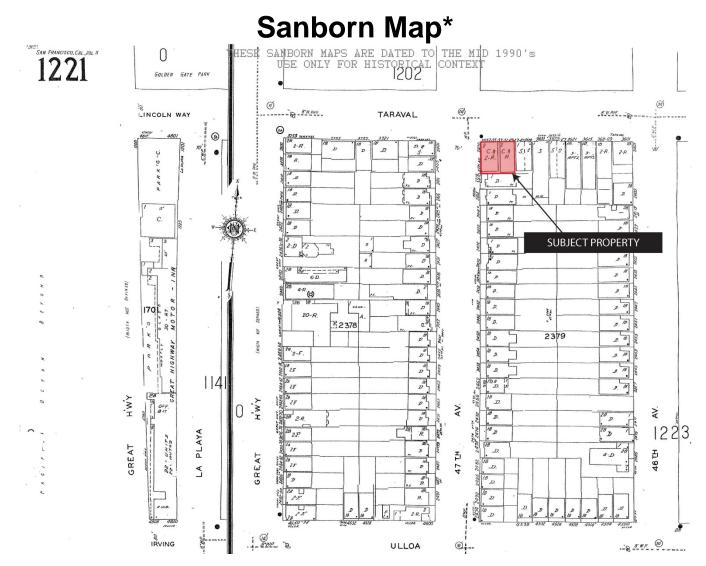
ULLOA

SAN FRANCISCO PLANNING DEPARTMENT

© COPYRIGHT SAN FRANCISCO CITY & COUNTY ASSESSOR 1995

> Conditional Use Authorization Hearing Case Number 2014-001938CUA 3657 Taraval Street Block 2379 Lot 038

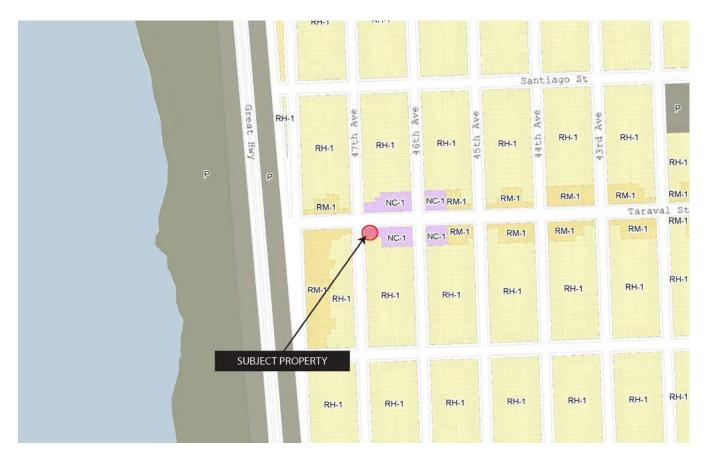
SUNSET BLK 1151 REVISED 1957



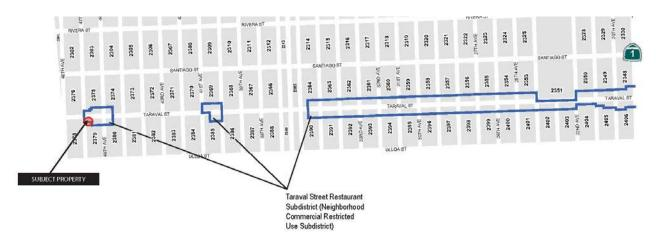
* The Sanborn Maps in San Francisco hae not been updated since 1998, and this map may not accurately reflect existing conditions.

SAN FRANCISCO PLANNING DEPARTMENT

Zoning Map



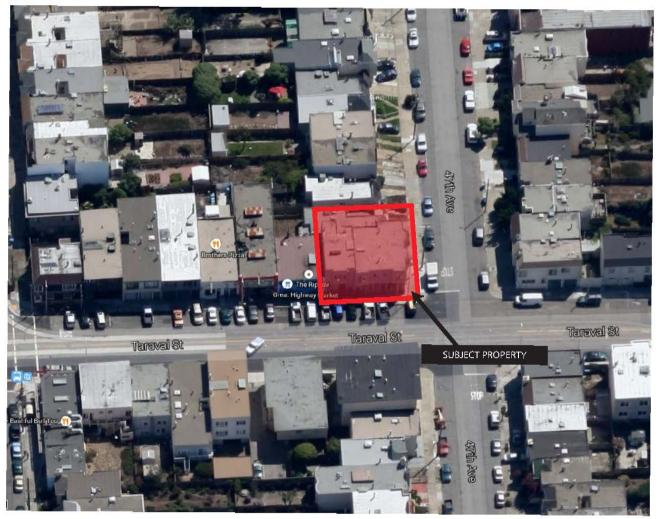
Taraval St. Restaurant Subdistrict Map



Conditional Use Authorization Hearing Case Number 2014-001938CUA 3657 Taraval Street Block 2379 Lot 038

SAN FRANCISCO PLANNING DEPARTMENT

Aerial Photo (looking south)



SAN FRANCISCO PLANNING DEPARTMENT

Site Photo (from Taraval Street)



SAN FRANCISCO PLANNING DEPARTMENT

(from 47th Avenue)



SAN FRANCISCO PLANNING DEPARTMENT



City and County of San Francisco :: Edwin M. Lee, Mayor Economic and Workforce Development :: Todd Rufo, Director

March 6, 2015

San Francisco Planning Commission Attn: Andrew Perry 1650 Mission Street #400 San Francisco, CA 94103

Dear Planning Commissioners,

I am pleased to express my support for David Quinby and James Mobley's change of use application from Retail to Limited Restaurant at 3657 Taraval. Mr. Quinby and Mr. Mobley are proven business owners invested in San Francisco and in the Taraval neighborhood. 3657 Taraval is along one of Mayor Ed Lee's Invest in Neighborhoods (IIN) Initiative commercial districts. The IIN Initiative is part of Mayor Lee's plan for jobs and economic opportunity, providing focused, customized assistance to meet the specific needs of San Francisco's neighborhood commercial corridors.

Mr. Quinby and Mr. Mobley operate the Riptide, located near 3657 Taraval, which has become a neighborhood destination. Mayor Lee has visited Riptide and it is often an attraction for visitors and various productions. The Riptide activates and brings nighttime foot traffic to the Outer Sunset neighborhood contributing to the community and economic vitality of the commercial corridor.

Mr. Quinby and Mr. Mobley are committed to the improvement of the Taraval neighborhood. They have been supporters of the Taraval Streetscape Project and members of People of Parkside Sunset (POPS). I admire Mr. Quinby and Mr. Mobley continued commitment to stay and grow in San Francisco.

If there are any questions please feel free to contact met at <u>jorge.rivas@sfgov.org</u>. or 415-554-7613. Thank you very much for your time and consideration.

Sincerely,

Jorge Rivas Project Manager Office of Economic and Workforce Development\ City and County of San Francisco Member, Board of Supervisors District 4



City and County of San Francisco

KATY TANG

March 9, 2015

Andrew Perry San Francisco Planning Department 1650 Mission Street, Suite 400 San Francisco, CA 94103

Dear Andrew,

I am writing in full support of David Quinby and Les James in their efforts to open an eating establishment at 3657 Taraval Street. David and Les are outstanding Sunset District business owners and demonstrate an incredible willingness to invest in our community.

David and Les are owners of the Riptide bar, located on the same block as the subject property, and are celebrating 11 years of being open. They transformed this bar over the years into a well-liked community gathering place. Additionally, they have helped to increase public safety in the area. Over the years they have reported suspicious criminal activities happening in the nearby public restrooms, and they cooperated with local police and the property owner of 3657 Taraval Street to address the major criminal and drug-related activities going on at the site. Without David and Les, we do not believe such a wonderful opportunity to improve this place would exist.

The San Francisco Planning Code sets a criteria for conditional use authorization in Neighborhood Commercial Districts that the concentration of eating and drinking establishments not exceed 25%. However, this area has a variety of establishments that complement each other, and do not compete with each other. The days and times they are open vary, and the types of food and drinks they provide are also different. The type of eating establishment David and Les would like to create will only add to the variety of options for the neighbors in the Sunset District, and especially those close by. We have heard from many nearby neighbors that they would like to have more options within walking distance, and are excited about the potential that this space offers. We also believe their restaurant would attract more visitors to the area, and would benefit the other businesses nearby.

Member, Board of Supervisors District 4



City and County of San Francisco

KATY TANG

Our office is also pleased that the Taraval Streetscape Improvement Project will soon be complete. Improvements include new sidewalks, landscaping, crosswalk treatments, a parklet, and a newly resurfaced roadway. The proposed restaurant will add to these improvements and help us to realize our goal of a beautiful and well-liked corridor that highlights the great assets our neighborhood has to offer, including its proximity to Ocean Beach and public transportation.

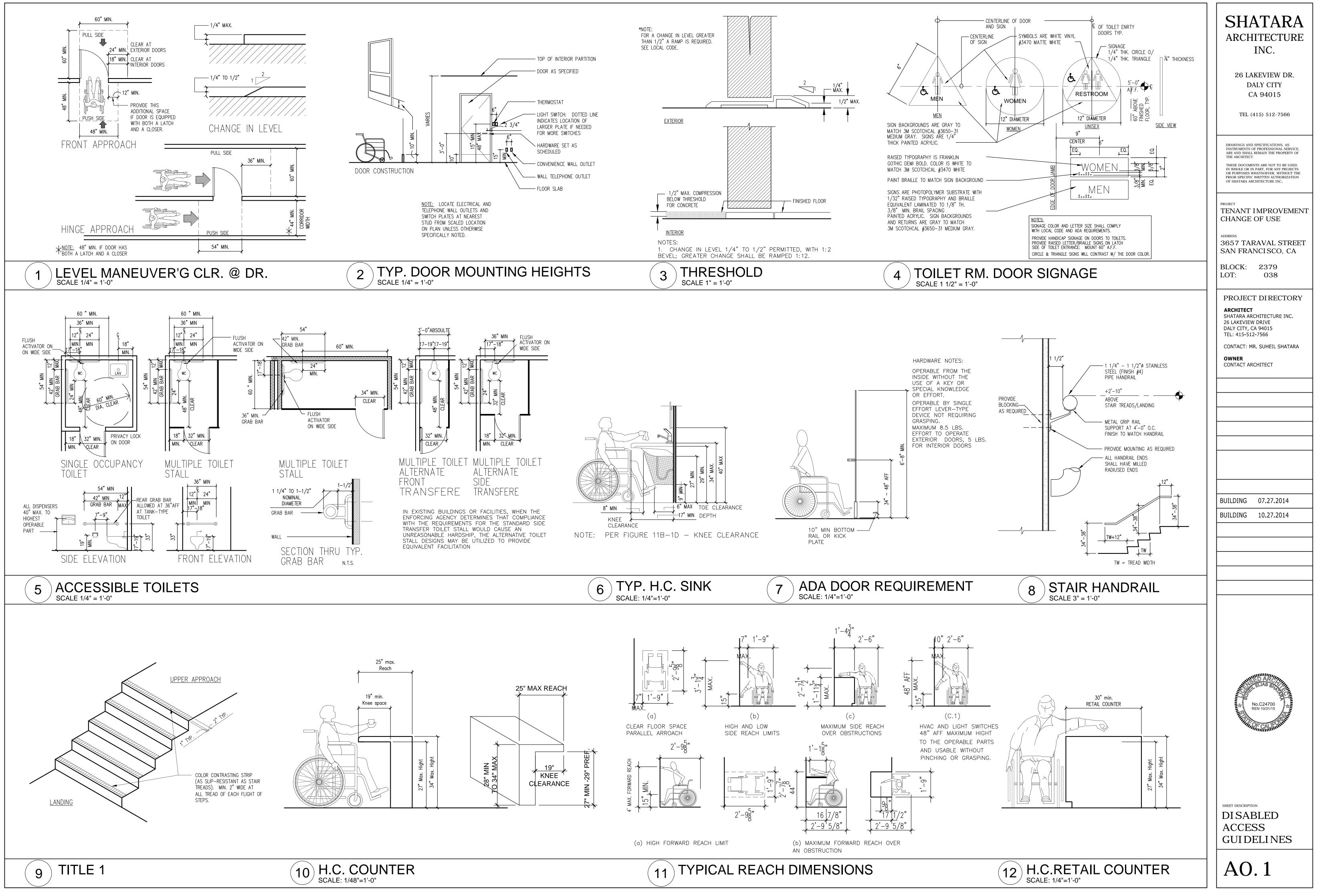
David and Les have demonstrated a great deal of community support, and a tremendous willingness to invest in the Sunset District and Taraval Street. We applaud their efforts and echo the support of the local community. I understand that in providing this letter of support, I will need to recuse myself from a vote if there is an appeal of the Conditional Use permit that is heard before the Board of Supervisors. Thank you for your consideration.

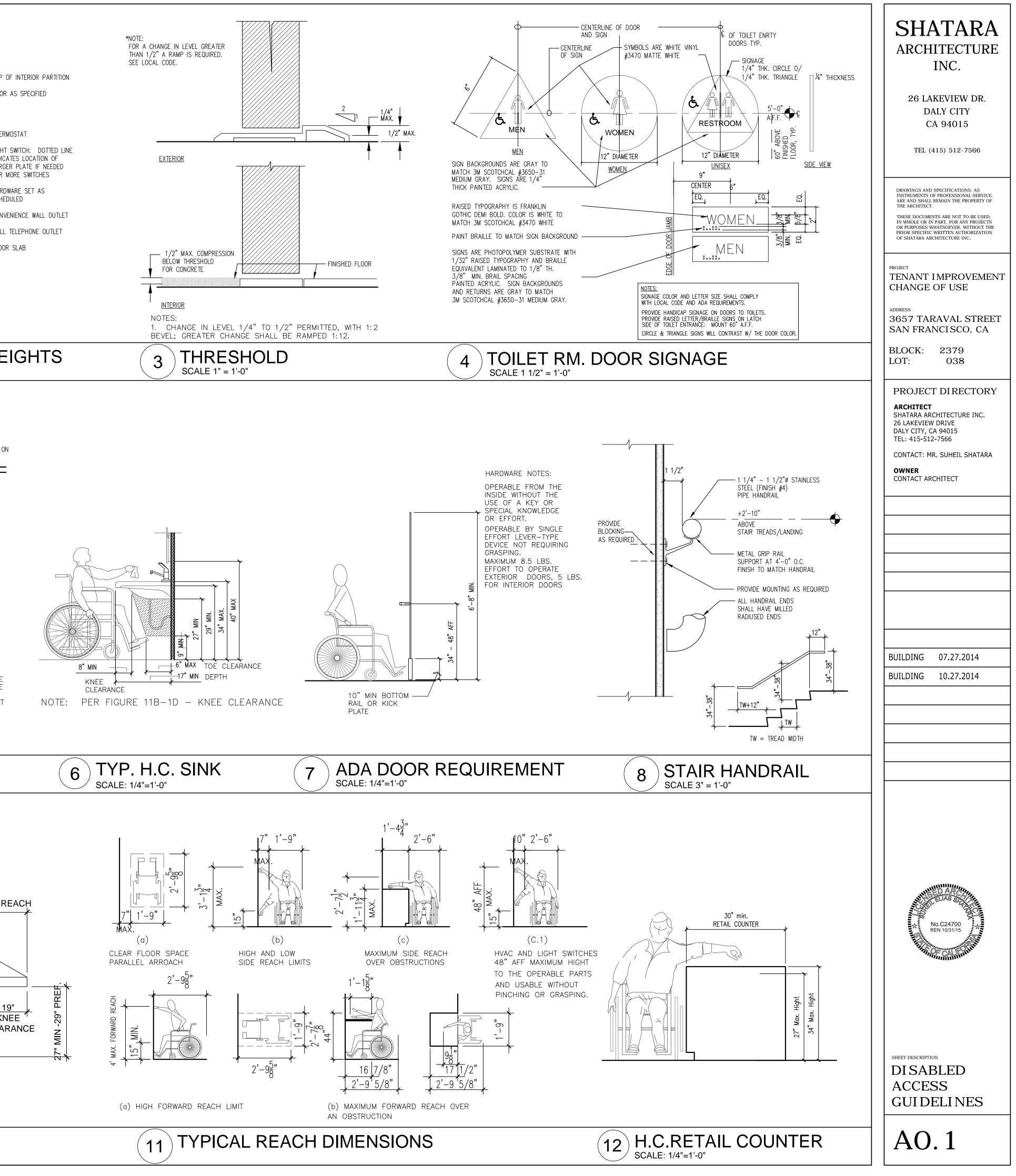
Sincerely,

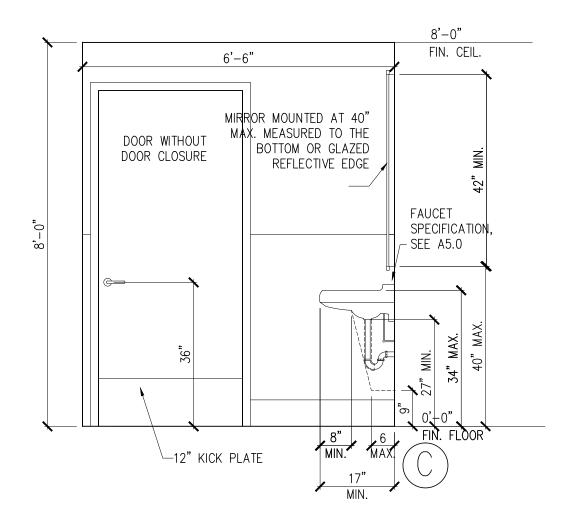
Katy Tang Supervisor, District 4 City and County of San Francisco

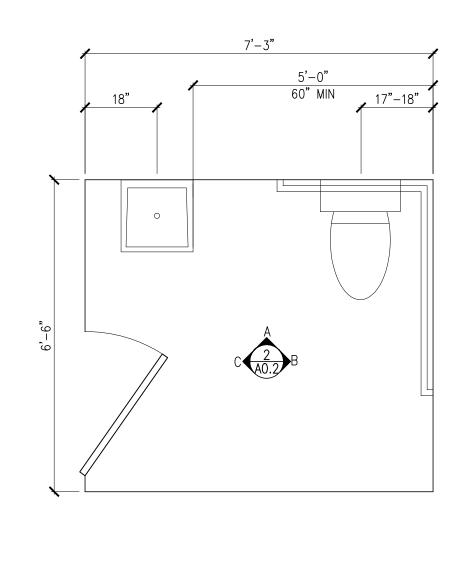
	GENERAL NOTES	DRAWING INDEX
1.	CONTRACTOR SHALL ADHERE TO ALL CODES, RULES, AND REGULATIONS GOVERNING CONSTRUCTION, BUILDING ACCESS AND THE USE OF FACILITIES AS SET BY LOCAL BUILDING DEPARTMENT AGENCY AND THE BUILDING OWNERS. TITLE 24 C.A.C ESPECIALLY THOSE ABSTRACTS DEALING WITH ENERGY AND HANDICAPPED ACCESS REQUIREMENTS. ANYTHING SHOWN ON THESE DRAWINGS, NOT IN ACCORDANCE WITH THESE RULES AND REGULATIONS, SHALL BE BROUGHT TO THE ATTENTION OF THE DESIGNER BEFORE PROCEEDING WITH ANY WORK.	A0.0COVER SHEETA0.1DISABLED ACCESS GA0.2ADA REQUIREMENTSA1.0EXISTING AND PROPORTA1.1EXISTING PLANSA2.1DRODOSED DLANS
2.	DRAWINGS SHALL NOT BE SCALED FOR DIMENSIONAL INFORMATION.	A2.1PROPOSEDPLANSA2.2PROPOSEDPLANS
3.	THE CONTRACTOR AND SUBCONTRACTORS SHALL VERIFY ALL CONDITIONS AND DIMENSIONS IN THE FIELD. IT SHALL BE THE RESPONSIBILITY OF THE CONTRACTOR TO NOTIFY THE DESIGNER OF ANY CONFLICTS HEREIN, EITHER APPARENT OR OBVIOUS PRIOR TO START OF WORK ON THAT ITEM OR BEAR THE RESPONSIBILITY OF CORRECTING SUCH WORK AS DIRECTED BY THE ARCHITECT.	A3.1PROPOSED ELEVATIOA3.2PROPOSED ELEVATIOA3.3PROPOSED SECTIONA4.1EXISTING/PROPOSED
	ALL WORK SHALL BE DONE IN A FIRST CLASS WORKMANLIKE MANNER BY MECHANICS SKILLED IN THEIR RESPECTIVE TRADES.	
•	THE CONTRACTOR SHALL REVIEW PLANS AND THE AREA OF CONSTRUCTION CAREFULLY TO INSURE FULL UNDERSTANDING OF EXACT SCOPE OF WORK. THE ARCHITECT WILL BE AVAILABLE TO REVIEW ALL WORK ON SITE AND RESOLVE ANY UNCLEAR ITEMS	
) .	THE CONTRACTOR SHALL CONTACT THE BUILDING MANAGEMENT TO BE ADVISED OF THE RULES OF THE BUILDING WITH RESPECT TO CONSTRUCTION, WHEN AND HOW DELIVERIES AND/OR REMOVALS CAN BE DONE ON REGULAR OR OVERTIME AND IN GENERAL, ANY BUILDING REQUIREMENTS WHICH WILL AFFECT THEIR WORK.	SCOPE OF WORK
7.	THE CONTRACTOR SHALL SUBMIT TO THE ARCHITECT ALL FABRICATION SHOP DWGS. AND FIXTURE CUTS FOR APPROVAL AFTER HAVING CHECKED AND APPROVED THEM FIRST, WHERE APPLICABLE	TO CONVERT RETAIL AT FIRST F
3.	THE CONTRACTOR SHALL FURNISH A SYSTEM OF TEMPORARY LIGHTS AND WATER THROUGHOUT THE SPACE UNDER CONSTRUCTION, IF REQUIRED.	
9.	THE CONTRACTOR SHALL REMOVE FROM THE BUILDING ALL RUBBISH AND WASTE MATERIALS, FOR HIS OWN SUBCONTRACTING. IF REQUIRED.	
10.	NO WORK DEPENDING ON PARTITION LOCATIONS SHALL BE DONE UNTIL THE CONTRACTOR HAS MARKED PARTITION LOCATIONS ON THE FLOOR SLAB IN THE FIELD AND THE	BUILDING INFORMATIO
1.	ARCHITECT HAS APPROVED THEM. THE CONTRACTOR SHALL LEAVE THE PREMISES IN A CLEAN AND ORDERLY MANNER.	BUILDING DESCRIPTION: EXIST PROF
12.		(E) OCCUPANCY CLASS.: R-2, PROPOSED OCCUP. CLASS.: R-2
3.	ALL MATERIALS AND INSTALLATIONS SHALL BE IN ACCORDANCE WITH MANUFACTURER'S	RESTURANT GROSS FLOOR AREA:
14.	LATEST PRINTED SPECIFICATIONS AND WITH CODE REQUIREMENTS. THE WORK INCLUDED UNDER THIS CONTRACT SHALL BE DONE IN ACCORDANCE WITH AIA GENERAL CONDITIONS DOCUMENT A-201, 1991 EDITION.	(E) # OF DWELLING UNITS: 3
5.	CONTRACTORS, SUBCONTRACTORS AND SUPPLIERS SHALL GUARANTEE THAT THE WORK IS	(N) # OF DWELLING UNITS: 3 –
	FREE FROM ANY DEFECTS IN WORKMANSHIP AND MATERIALS FOR A PERIOD OF ONE YEAR FROM DATE OF COMPLETION AND BE RESPONSIBLE FOR REPAIR OR REPLACEMENT AT NO ADDITIONAL CHARGE.	ZONING: NC-1 (NEIGHBORHOOD CON
16.	CONTRACTORS TO CARRY EMPLOYER'S LIABILITY INSURANCE OF NOT LESS THAN \$1,000,000 PER OCCURRENCE, AND COMPREHENSIVE GENERAL LIABILITY OF AT LEAST \$2,000,000 COMBINED SINGLE LIMIT FOR BODILY INJURY, DEATH, OR PROPERTY DAMAGE THE POLICIES TO ALSO COVER LANDLORD AND TENANT AS ADDITIONAL INSURED.	TARAVAL STREET RESTAURANT SUB HEIGHT LIMIT: 40–X EXISTING NUMBER OF UNITS: 6 PROPOSED NUMBER OF UNITS: 6
S	SYMBOLS	ABBREVIATIONS
	SECTION DRAWING A4 SECTION DRAWING EQUIPMENT SYMBOL EQUIPMENT TYPE	& AND CTR L ANGLE DBL @ AT DEP
	Image: Normal state Sheet number EQUIPMENT GROUP 1 ELEVATION DRAWING SHEET NUMBER Image: Normal state Image: Normal state 1 DETAIL DRAWING SHEET NUMBER Image: Normal state Image: Normal state 1 DETAIL DRAWING SHEET NUMBER Image: Normal state Image: Normal state UP Image: Normal state Image: Normal state Image: Normal state UP Image: Normal state Image: Normal state Image: Normal state	(E)EXISTINGDET.ACOUS.ACOUSTICALDIA.A.D.AERA DRAINDIM.ADJ.ADJUSTABLEDISFAGGR.AGGREGATEDN.AL.ALUMINUMD.O.APPROX.APPROXIMATEDR.ARCH.ARCHITECTURALDWRASB.ASBESTOSDS.ASPH.ASPHALTD.S.BD.BOARDDWGBITUM.BITUMINOUSE.BLG.BUILDINGEA.BLKG.BLOCKINGEL.BM.BEAMELEGBOT.BottomELEG
Ĺ	Image: Sheet number Sheet number Image: Sheet number	AL.ALUMINUMD.0.APPROX.APPROXIMATEDR.ARCH.ARCHITECTURALDWRASB.ASBESTOSDS.ASPH.ASPHALTD.S.BD.BOARDDWGBITUM.BITUMINOUSE.BLDG.BUILDINGEA.BLK.BLOCKE.J.BM.BEAMELEBOT.BottomELE
L	Image: Normal state of the	AL.ALUMINUMD.O.APPROX.APPROXIMATEDR.ARCH.ARCHITECTURALDWRASB.ASBESTOSDS.ASPH.ASPHALTD.S.BD.BOARDDWGBITUM.BITUMINOUSE.BLDG.BUILDINGEA.BLK.BLOCKE.J.BM.BEAMELEBOT.BottomELECAB.CabinetEMEC.B.Catch BasinENCCER.CeramicEQPC.I.Cast iron(E)C.G.Corner GuardEXPCLG.CalkingEXT
	$\begin{array}{c c c c c c c c c c c c c c c c c c c $	AL.ALUMINUMD.O.APPROX.APPROXIMATEDR.ARCH.ARCHITECTURALDWRASB.ASBESTOSDS.ASPH.ASPHALTD.S.BD.BOARDDWGBITUM.BITUMINOUSE.BLDG.BUILDINGEA.BLK.BLOCKE.J.BLKG.BLOCKINGEL.BM.BEAMELECAB.CabinetEMEC.B.Catch BasinENCCER.CeramicEQPCICast iron(E)

	D.A. CHECKLIST									SHATARA
GUIDELINES TS & ENLARGED PLANS OPOSED SITE PLANS	THE ADDRESS OF THE PROJECT IS <u>365</u> FOR ALL TENANT IMPROVEMENT PROJEC 1. THE PROPOSED USE OF THE PROJEC 2. DESCRIBE THE AREA OF THE REMOD 3. THE CONSTRUCTION COST OF THE PI (CHECK ONE) □ <u>MORE THAN</u> / X	TS IN COMM T FULL RE EL, INCLUDIN ROJECT EXCI <u>LESS THAN</u>	IERCIAL USE SPACES STAURANT IG WHICH FLOOR LUDING DISABLED AC <u>I</u> THE ACCESSIBILITY	FIRST FLC CCESS UPG THRESHOL	DOR REMODEL RADES IS TO .D AMOUNT OF	(E.G. RETAIL FROM RETAIL TO F THE PATH OF TRAN \$143.303.00	., OFFICE, RESTAU F ULL RESTAURAN /EL IS \$30,000.	JRANT, ETC.) <u>T</u> 00) SIGNED , WHICH IS	ARCHITECTURE INC.
	 "2013"ENR CONSTRUCTION COST INDE 4. IS THIS A CITY PROJECT AND/OR DO NOTE: IF YES, THEN SEE STEP 3 	X"(THE COS DES IT RECE DN THE INST	T INDEX & THRESH IVE ANY FORM OF I TRUCTIONS PAGE FO	IOLD ARE U PUBLIC FUN DR ADDITION	IPDATED ANNU NDING? CHECK	ally). ○ one: □ <u>yes</u> / ⊠				26 LAKEVIEW DR. DALY CITY CA 94015
TIONS	CONDITIONS BELOW MUST BE FULLY DOO 5. READ "A" THROUGH "D" BELLOW CAP				E BOX (ONE	BOX ONLY)				TEL (415) 512-7566
TIONS/SECTION	A: ALL EXISTING CONDITIONS SERVI		A OF REMODEL FUL	LY COMPLY	WITH ACCESS	S REQUIREMENTS. N	NO FURTHER UPG	GRADES ARE REQU	JIRED.	
ED WINDOW DETAILS	B: PROJECTS ADJUSTED COST OF FILL OUT AND ATTACH PAGE 2									DRAWINGS AND SPECIFICATIONS, AS INSTRUMENTS OF PROFESSIONAL SERVICE, ARE AND SHALL REMAIN THE PROPERTY OF THE ARCHITECT.
	C: Project adjusted cost of constr checked on page 2 of the D.A	uction is le Checklist	ss than or equal to in the "Not required	o the curre d by code"	ent valuation column.	threshold: List item	ns that will be u	pgraded on Form	n C. All other items shall be	THESE DOCUMENTS ARE NOT TO BE USED, IN WHOLE OR IN PART, FOR ANY PROJECTS OR PURPOSES WHATSOEVER, WITHOUT THE PRIOR SPECIFIC WRITTEN AUTHORIZATION OF SHATARA ARCHITECTURE INC.
	D: PROPOSED PROJECT CONSISTS			•						OF SHATARA ARCHITECTURE INC,
	E: PROPOSED PROJECT IS MINOR F (NOTE: THIS SHALL NOT BE USE					Y APPROVED PERM	IT APPLICATION H	IERE:		PROJECT TENANT I MPROVEMENT CHANGE OF USE
	DESCRIPTION OF REVISION:	Cł	HECK ALL APPLICAB	BLE BOXES	AND SPECIFY	WHERE ON THE DF	RAWINGS THE DET	TAILS ARE SHOWN		ADDRESS
FLOOR TO FULL RESTAURANT	NOTE: UPGRADES BELOW ARE LISTED IN PRIORITY BASED ON CBC-11B-202.4 Ex 8	EXISTING FULLY COMPLYING	UPGRADE TO FAG	CILITATION L PROVIDE	TECHNICALLY	COMPLIANCE	BY CODE AND/OR NONE EXISTING	IKEQUESI	LOCATION OF DETAIL(S)-INCLUDE DETAIL NO.& DRAWING SHEET (<u>DO NOT LEAVE THIS PART BLANK</u>). ALSO CLARIFICATION COMMENTS CAN BE WRITTEN HERE	3657 TARAVAL STREET SAN FRANCISCO, CA BLOCK: 2379 LOT: 038
	A. ONE ACCESSIBLE ENTRANCE INCLUDING: APPROACH WALK, VERTICAL ACCESS, PLATFORM (LANDING), DOOR/GATE AND HARDWARE FOR DOOR/GATE								A0.1 & A0.2	PROJECT DI RECTORY ARCHITECT SHATARA ARCHITECTURE INC. 26 LAKEVIEW DRIVE DALY CITY, CA 94015
	B. AN ACCESSIBLE ROUTE TO THE AREA OF REMODEL INCLUDING									TEL: 415-512-7566 CONTACT: MR. SUHEIL SHATARA
ION	PARKING/ACCESS AISLES AND CURB RAMPS									OWNER CONTACT ARCHITECT
KISTING: 2 STORIES TYPE V . ROPOSED: 2 STORIES – NO CHANGE	CURB RAMPS AND WALKS CORRIDORS, HALLWAYS, FLOORS RAMPS ELEVATORS, LIFTS									
-2/M	C. AT LEAST ONE ACCESSIBLE RESTROOM FOR EACH SEX OR A SINGLE	-								
-2/M/B	UNISEX RESTROOM SERVING THE AREA OF REMODEL									
EA: 1257 SQ FT	D. ACCESSIBLE PUBLIC PAY PHONE.						[X]			
	E. ACCESSIBLE DRINKING FOUNTAINS(HI-LOW).						[X]			
- NO CHANGE	F. SIGNAGE.G. VISUAL ALARM, STORAGE, STORAGE									
ION	AND ADDITIONAL PARKING SEE THE REQUIREMENTS FOR									BUILDING 07.27.2014
COMMERCIAL, CLUSTER)	ADDITIONAL FORMS LISTED BELOW 1. NO ADDITIONAL FORMS REQUIRED.	1.	2.	3.	4.	5.	б.	/.	V	BUILDING 10.27.2014
UBDISTRICT	 NO ADDITIONAL FORMS REQUIRED. FILL OUT REQUEST FOR APPROVAL (FILL OUT REQUEST FOR APPROVAL (PROVIDE DETAILS FROM A SET OF C NO ADDITIONAL FORMS REQUIRED FILL OUT REQUEST FOR AN UNREASI (SEE UHR FORM FOR DETAILS))F TECHNICA ITY APPROV	AL INFEASIBILITY FOR ED REFERENCE DRA	RM FOR EA WINGS, PRO	CH ITEM CHE(DVIDE ITS PER	CKED AND ATTACH MIT APPLICATION N	TO PLAN. IUMBER HERE: 	BE RATIFIED BY	AND LIST REFERENCE DRAWING NUMBER ON PLANS THE ACCESS APEALS COMMISSION	
				F	orm C: I	DISABLED A	CCESS 20	% RULE		
CTR. Center F.O.S. DBL. Double FPRF.	Face of Studs M.O. Masonry Oper Fireproof MTD. Mounted Full Size MUL. Mullion Foot or Feet (N) New	ning SHT SIM SPE	. Similar	iter for	mized list of	the estimated cost	s for the expend	ditures used for a	Checklist and is for providing an disabled access upgrades for this project. Reproduce this Request form(s) on the plans.	
DET. Detail FT. DIA. Diameter FTG. DIM. Dimension FURR. DISP. Dispenser FUT. DN. Down GA.	Footing N. North Furring N.I.C. Not In Contro Future NO. /# Number Gauge NO. Nominal	s.S act S.SI STA STD	Square T. Stainless Ster K. Service Sink S. Station J. Standard . Steel	el Bas Cor to	nstruction Cos 20% of the c	st Index Amount) o ost of construction	are eligible for th n in the required	ne 20% rule, wher priority as listed	etion cost less than the valuation threshold (current ENR re the project must provide disabled access upgrades up d on p. 2 of the D.A. Checklist. In general, projects valued 2.1 Exception 2 for a possible exception).	ARCHINA COM
DR. Door G.B. DWR. Drawer GL. DS. Downspout GND. D.S.P Dry Standpipe GR. DWG. Drawing GYP.	Grab Bar O.C. On Center Glass OPP. Opposite Ground PRCST. Pre-cast Grade Pl Plate	Ţ.B.	Towel Bar	with Exc of	hout elevators ception 1, eve buildings & fo	s, areas above & t	pelow the ground he project excee es for this 20%	floor are subjecteds the valuation	lving buildings & facilities previously approved & built t to the 20% disproportionality provisions described in threshold in Exception 1. Refer to the Code for the types provisions	No.C24700 REN 10/31/15
A. East H.B. A. Each H.C. J. Expansion Joint HDWD. L. Elevation H.M. LEC. Electrical HORIZ. LEV. Elevator HR. MER. Emergency HGT.	Hardwood PR. Piywood Hardwood PR. Pair Hollow Metal PT. Point Horizontal PTN. Partition Hour Q.T. Quarry Tile	ate T.C. TEL TER T.& T.& THK T.P.	G. Tongue And Groove K. Thick Top Of	A)(Cost of consti				\$ \$ \$	
Q. Equal INSUL. QPT. Equipment INT. E) Existing JAN. XPO. Exposed JT.	Insulation R. Riser Interior RAD. Radius Janitor REF. Refrence	T.V. T.W. TYP UNF	. Top Of Wall 2. Typical 5. Unfinished	<u>1.</u> <u>2.</u>	t the Upgrade	e Expenditures and	their respective	construction cos	t below: <u>\$</u> <u>\$</u> <u>\$</u> <u>\$</u> <u>\$</u> <u>\$</u> <u>\$</u> <u>\$</u> <u>\$</u> <u>\$</u>	
XP. Expansion KIT. XT. Exterior LAB. .A. Fire Alarm LAM.	Kitchen RGTR. Register Labotory RFINF. Reinforced	U.O UR. VER	Noted Urinal	$\begin{vmatrix} \underline{3} \\ \underline{4} \\ \underline{5} \\ \underline{5} \end{vmatrix}$. . \$ \$ \$ \$ \$ \$	
.B. Flat Bar LAV. .D. Floor Drain LT. DN. Foundation MAX.	Laminate REQ. Required Lavatory RESIL. Resilient Light RM. Room Maximum R.O. Rough Openir Mechanical R.W.L. Rain Water L	VER VES gW	West	<u>6.</u> <u>7.</u>					\$ \$ \$ \$	SHEET DESCRIPTION COVER SHEET
I.E.Fire ExtinguisherMDA.IN.FinishMECH.IN.FloorMEMB.IL.FloorMET.ILASH.FlashingMFR.ILUOR.FluorescentMIN.I.O.C.Face of ConcreteMISC.	Membrane S. South Metal S.C. Solid Care Manufacturer SCHED. Schedule Minimum SECT. Section	eader W.C WD. W/(WP. WSC	2. Water Closet Wood D Without Waterproof CT. Wainscot	8. 9. Tot	al Upgrade E				\$ \$ \$ \$ \$ \$	AO.O
.O.F. Face of Finish MISC.	Miscellaneous SHR. Shower	WT.	Weight		Must approxime	ately equal to Line B				

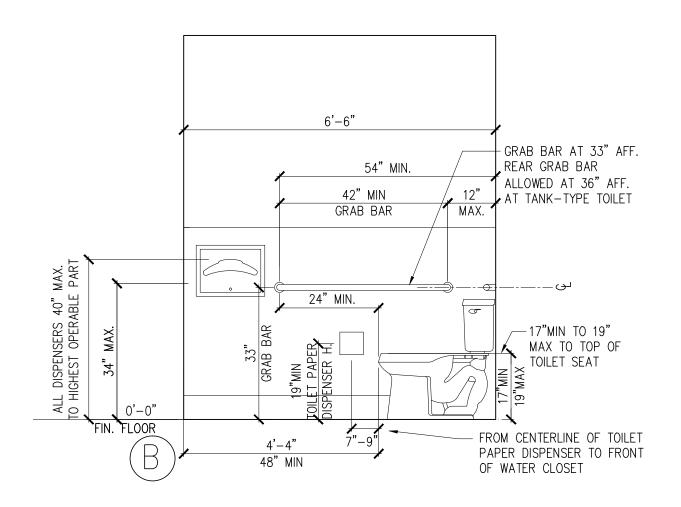


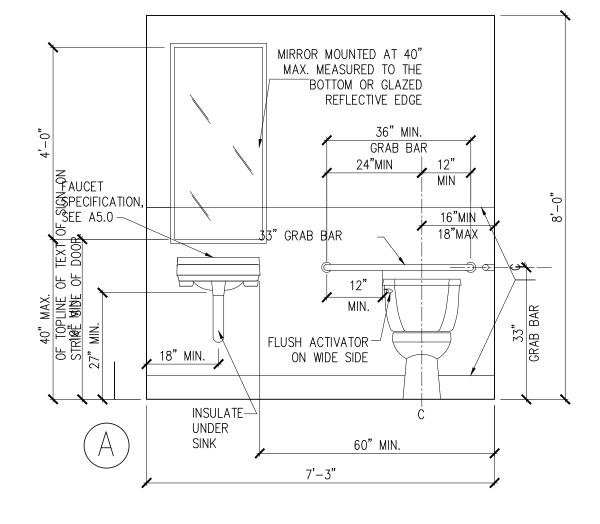







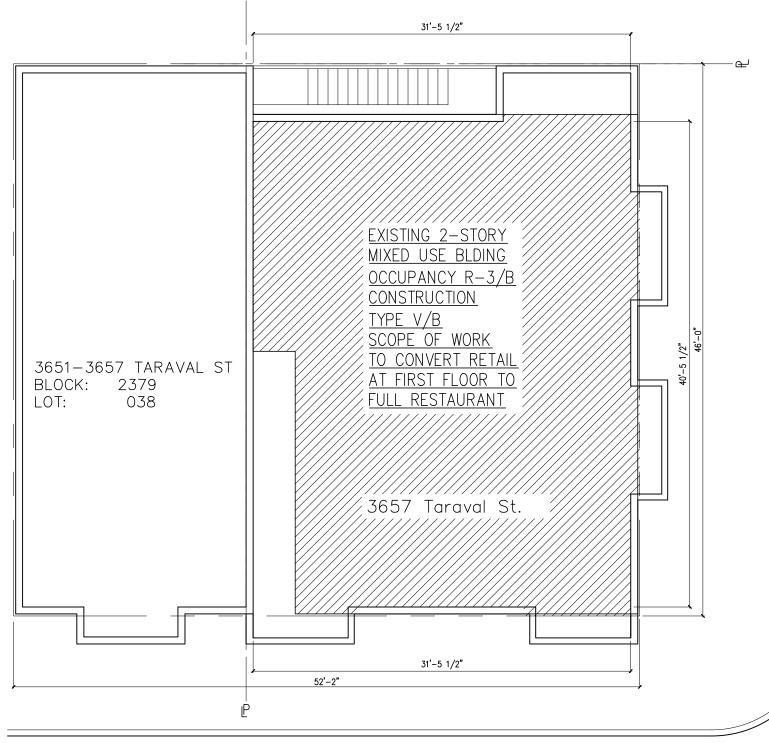






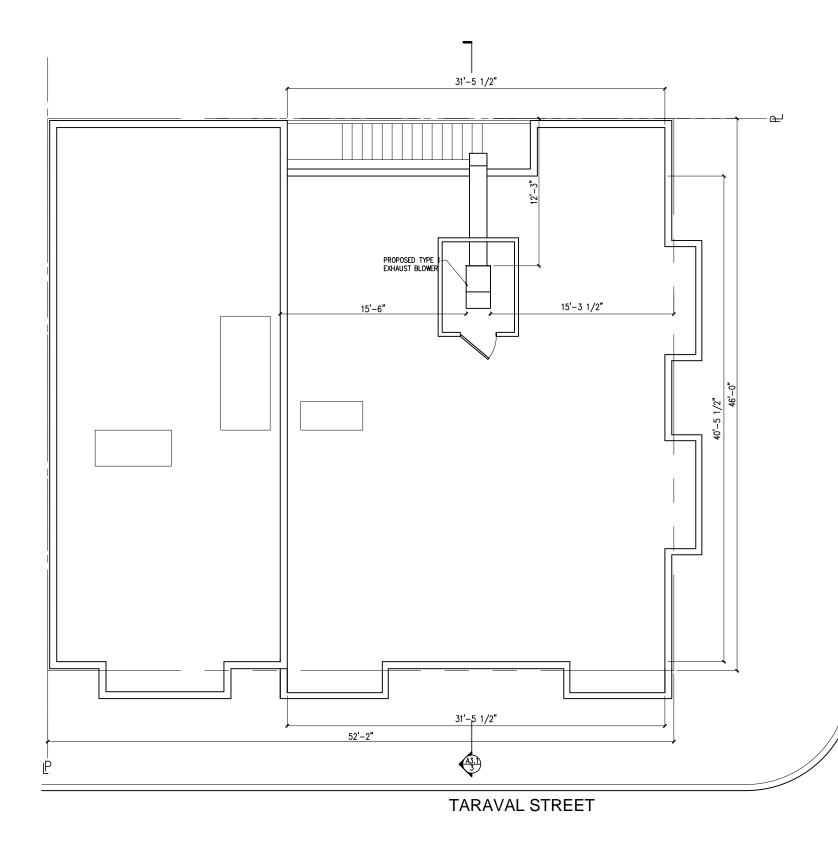
2 ENLARGE RESTROOM ELEVATIONS SCALE: 1/2" 41 0"





TARAVAL STREET







47TH AVENUE

Щ
Z
Ъ
⊲ ⊥
47TI

SHATARA ARCHITECTURE INC.

 \bigwedge^{N}

26 LAKEVIEW DR. DALY CITY CA 94015

TEL (415) 512-7566

DRAWINGS AND SPECIFICATIONS, AS INSTRUMENTS OF PROFESSIONAL SERVICE, ARE AND SHALL REMAIN THE PROPERTY OF THE ARCHITECT. THESE DOCUMENTS ARE NOT TO BE USED, IN WHOLE OR IN PART, FOR ANY PROJECTS OR PURPOSES WHATSOEVER, WITHOUT THE PRIOR SPECIFIC WRITTEN AUTHORIZATION OR OUTPEND. A DEWEMOTEDE ING.

OF SHATARA ARCHITECTURE INC.

TENANT I MPROVEMENT CHANGE OF USE

ADDRESS 3657 TARAVAL STREET SAN FRANCISCO, CA

BLOCK: 2379 LOT: 038

PROJECT DI RECTORY **ARCHITECT** SHATARA ARCHITECTURE INC.

26 LAKEVIEW DRIVE DALY CITY, CA 94015 TEL: 415-512-7566

CONTACT: MR. SUHEIL SHATARA

CONTACT ARCHITECT

BUILDING 07.27.2014

BUILDING 10.27.2014

DETAILS SHEET NOTES

1 wall types dwgs do not convey structural (shear) requirements. See struct. dwgs.

2 FLOOR CEILING ASSEMBLIES DO NOT CONVEY STRUCTURAL REQUIREMENTS. SEE STRUCT. DWGS.

SHEET NOTES

- 1. ALL PLAN DIMENSIONS TO FACE OF ROUGH FRAMING, FACE OF CONCRETE, OR CENTER LINE OF STEEL, U.O.N.
- 2. ALL SECTION AND ELEVATION DIMENSIONS TO FINISH FLOOR.
- 3. ALL WOOD FRAMED EXTERIOR WALLS TO BE FRAMED WITH 2X6 U.O.N. INTERIOR WALLS TO BE FRAMED WITH 2X4 U.O.N. REFER TO WALL TYPES TAGS FOR EXCEPTIONS.

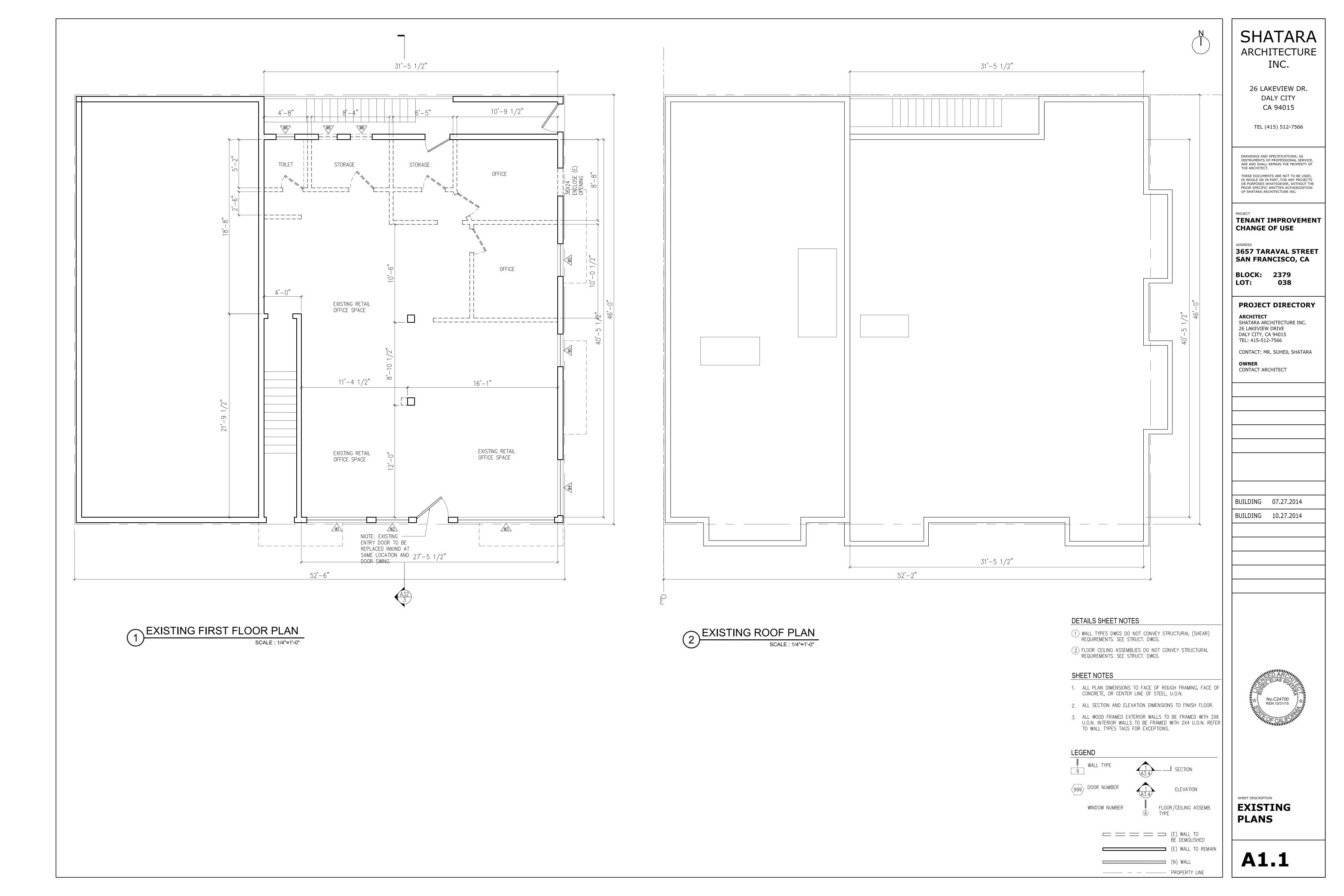
LEGEND

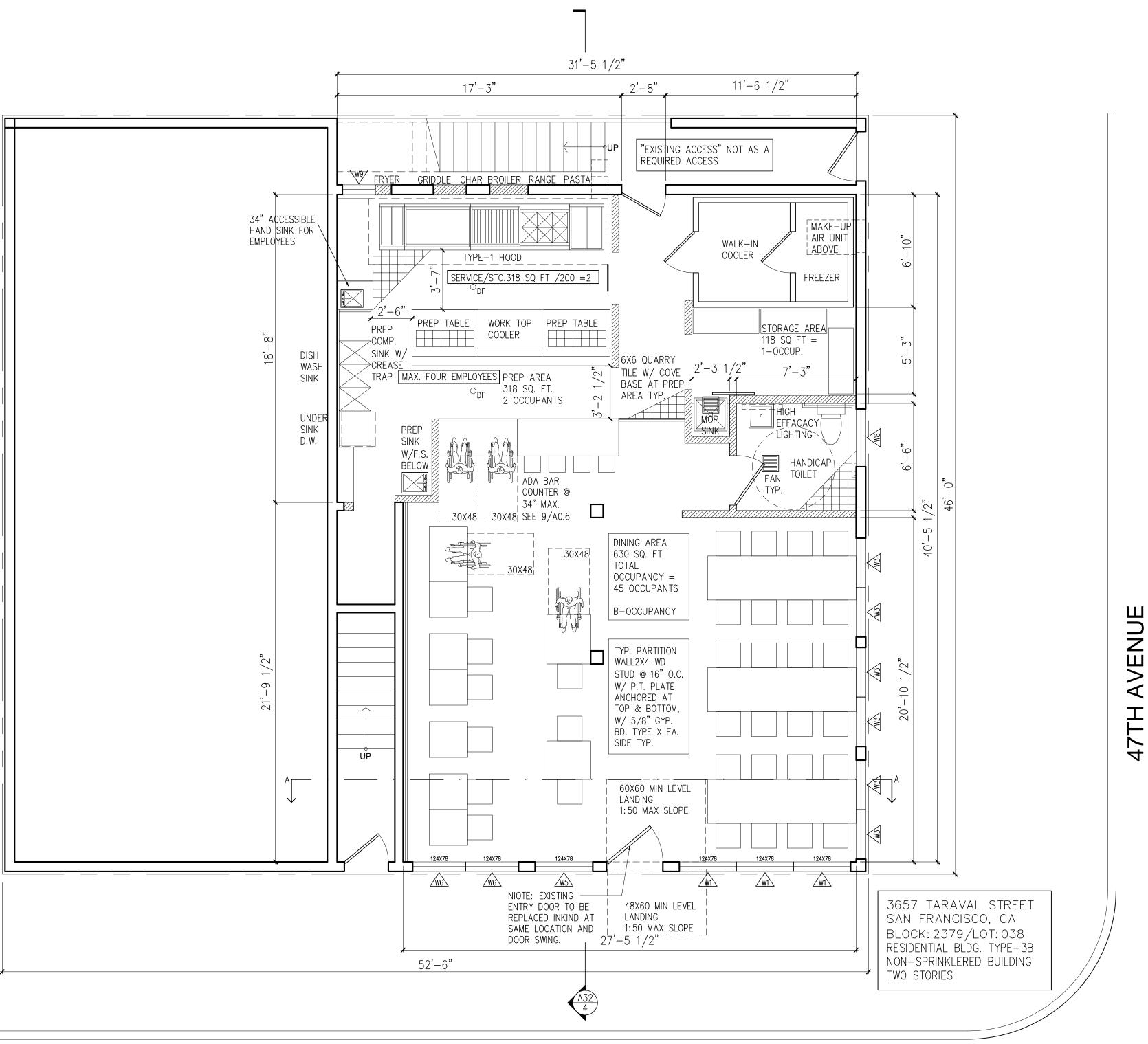
LLOL				
9	WALL TYPE	1 A3.4		SECTION
(999)	DOOR NUMBER	1 A3.4		ELEVATION
	WINDOW NUMBER	R A	FLOC TYPE	R/CEILING ASSEMB.
		= = =		(E) WALL TO BE DEMOLISHED (E) WALL TO REMAIN
				(N) WALL PROPERTY LINE



SHEET DESCRIPTION EXISTING / PROPOSED SITE PLANS

A1.0

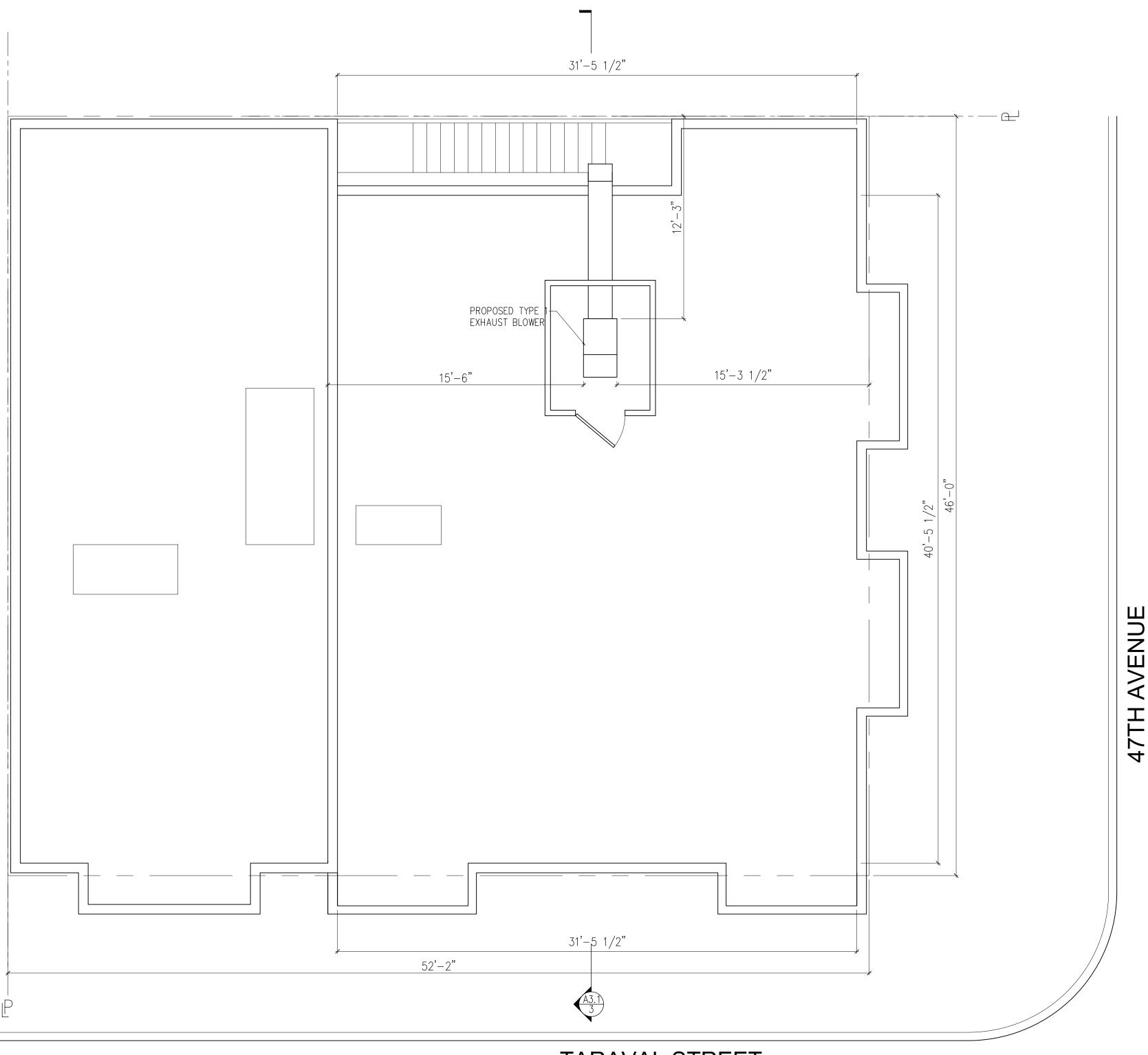






TARAVAL STREET

Ň	SHATARA ARCHITECTURE INC.
	26 LAKEVIEW DR. DALY CITY CA 94015 TEL (415) 512-7566
	DRAWINGS AND SPECIFICATIONS, AS INSTRUMENTS OF PROFESSIONAL SERVICE, ARE AND SHALL REMAIN THE PROPERTY OF THE ARCHITECT. THESE DOCUMENTS ARE NOT TO BE USED, IN WHOLE OR IN PART, FOR ANY PROJECTS OR PURPOSES WHATSOEVER, WITHOUT THE PRIOR SPECIFIC WRITTEN AUTHORIZATION OF SHATARA ARCHITECTURE INC,
	PROJECT TENANT IMPROVEMENT CHANGE OF USE ADDRESS 3657 TARAVAL STREET
	SAN FRANCISCO, CA BLOCK: 2379 LOT: 038
(N) 2X4 OR 2X6 WOOD STUD @ 16" O.C. 5/8" GYP. BD., TYPE "X" R-13 BATT INSULATION @ SHAFT WALLS ONLY 5/8" GYP. BD., TYPE "X"	PROJECT DI RECTORY ARCHITECT SHATARA ARCHITECTURE INC. 26 LAKEVIEW DRIVE DALY CITY, CA 94015 TEL: 415-512-7566 CONTACT: MR. SUHEIL SHATARA OWNER CONTACT ARCHITECT
2 PARTITION WALL DETAIL	
SCALE : 1-1/2"=1'-0"	
	BUILDING 07.27.2014 BUILDING 10.27.2014
DETAILS SHEET NOTES	
 WALL TYPES DWGS DO NOT CONVEY STRUCTURAL (SHEAR) REQUIREMENTS. SEE STRUCT. DWGS. FLOOR CEILING ASSEMBLIES DO NOT CONVEY STRUCTURAL REQUIREMENTS. SEE STRUCT. DWGS. 	
 SHEET NOTES ALL PLAN DIMENSIONS TO FACE OF ROUGH FRAMING, FACE OF CONCRETE, OR CENTER LINE OF STEEL, U.O.N. ALL SECTION AND ELEVATION DIMENSIONS TO FINISH FLOOR. ALL WOOD FRAMED EXTERIOR WALLS TO BE FRAMED WITH 2X6 	No.C24700 REN 10/31/15
U.O.N. INTERIOR WALLS TO BE FRAMED WITH 2X4 U.O.N. REFER TO WALL TYPES TAGS FOR EXCEPTIONS.	The Canton in the
WALL TYPE 1 9 WALL TYPE	
999 DOOR NUMBER WINDOW NUMBER A.3.4 ELEVATION FLOOR/CEILING ASSEMB. TYPE	
E E DEMOLISHED	PROPOSED PLANS
(E) WALL TO REMAIN (N) WALL PROPERTY LINE	A2.1











26 LAKEVIEW DR. DALY CITY CA 94015

TEL (415) 512-7566

DRAWINGS AND SPECIFICATIONS, AS INSTRUMENTS OF PROFESSIONAL SERVICE, ARE AND SHALL REMAIN THE PROPERTY OF THE ARCHITECT.

THESE DOCUMENTS ARE NOT TO BE USED, IN WHOLE OR IN PART, FOR ANY PROJECTS OR PURPOSES WHATSOEVER, WITHOUT THE PRIOR SPECIFIC WRITTEN AUTHORIZATION OF SHATARA ARCHITECTURE INC

PROJECT TENANT IMPROVEMENT CHANGE OF USE

ADDRESS 3657 TARAVAL STREET SAN FRANCISCO, CA

BLOCK: 2379 LOT:

038

PROJECT DIRECTORY

ARCHITECT SHATARA ARCHITECTURE INC. 26 LAKEVIEW DRIVE DALY CITY, CA 94015 TEL: 415-512-7566

CONTACT: MR. SUHEIL SHATARA

OWNER CONTACT ARCHITECT

BUILDING 07.27.2014

BUILDING 10.27.2014

DETAILS SHEET NOTES

(1) WALL TYPES DWGS DO NOT CONVEY STRUCTURAL (SHEAR) REQUIREMENTS. SEE STRUCT. DWGS.

(2) FLOOR CEILING ASSEMBLIES DO NOT CONVEY STRUCTURAL REQUIREMENTS. SEE STRUCT. DWGS.

SHEET NOTES

- 1. ALL PLAN DIMENSIONS TO FACE OF ROUGH FRAMING, FACE OF CONCRETE, OR CENTER LINE OF STEEL, U.O.N.
- 2. ALL SECTION AND ELEVATION DIMENSIONS TO FINISH FLOOR.
- ALL WOOD FRAMED EXTERIOR WALLS TO BE FRAMED WITH 2X6 U.O.N. INTERIOR WALLS TO BE FRAMED WITH 2X4 U.O.N. REFER TO WALL TYPES TAGS FOR EXCEPTIONS.

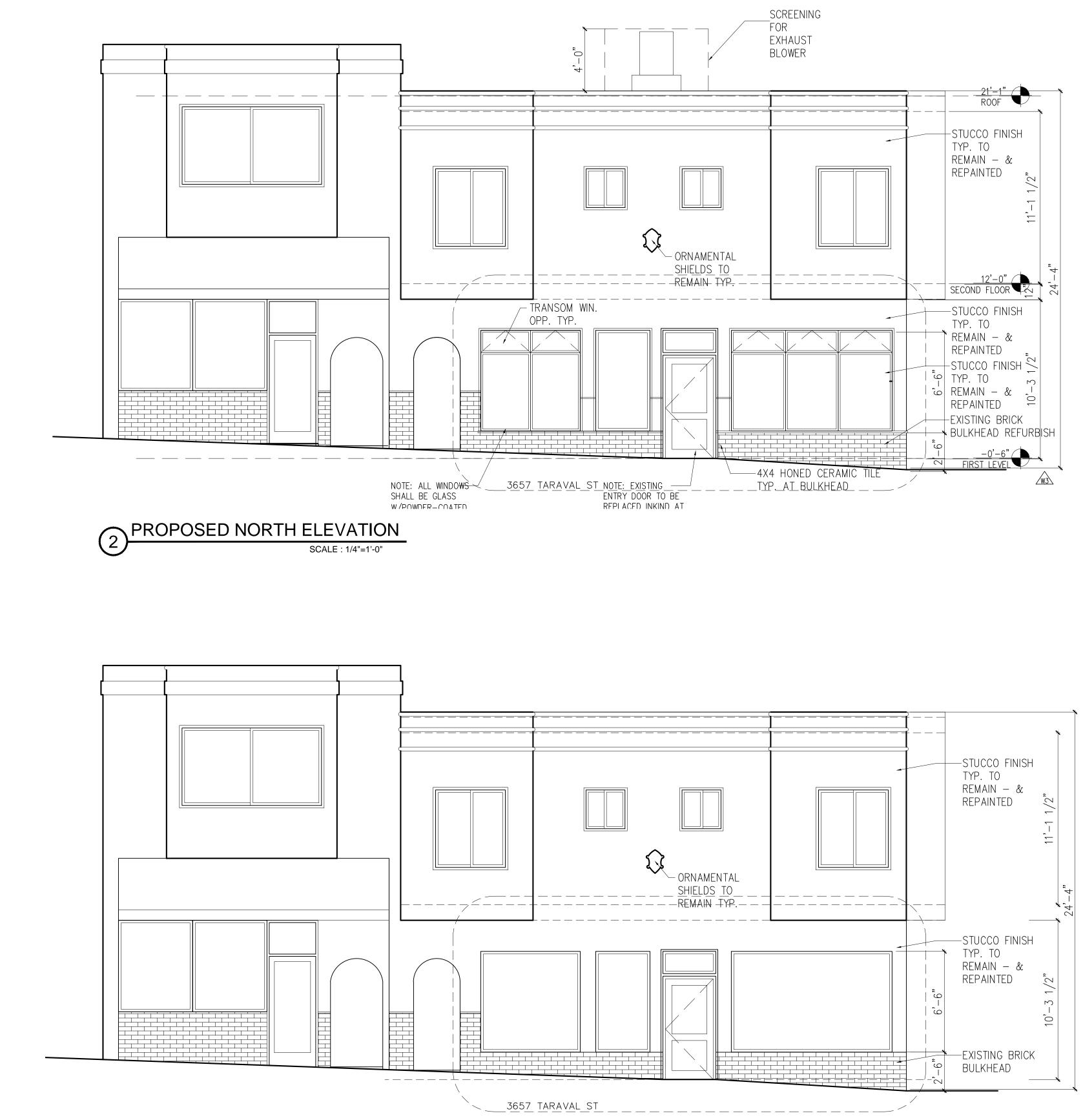
LEGEND

9	WALL TYPE	1		SECTION
(999)	DOOR NUMBER	1		ELEVATION
	WINDOW NUMBER	A	FLOO TYPE	R/CEILING ASSEMB.
				(E) WALL TO BE DEMOLISHED (E) WALL TO REMAIN
				(N) WALL PROPERTY LINE



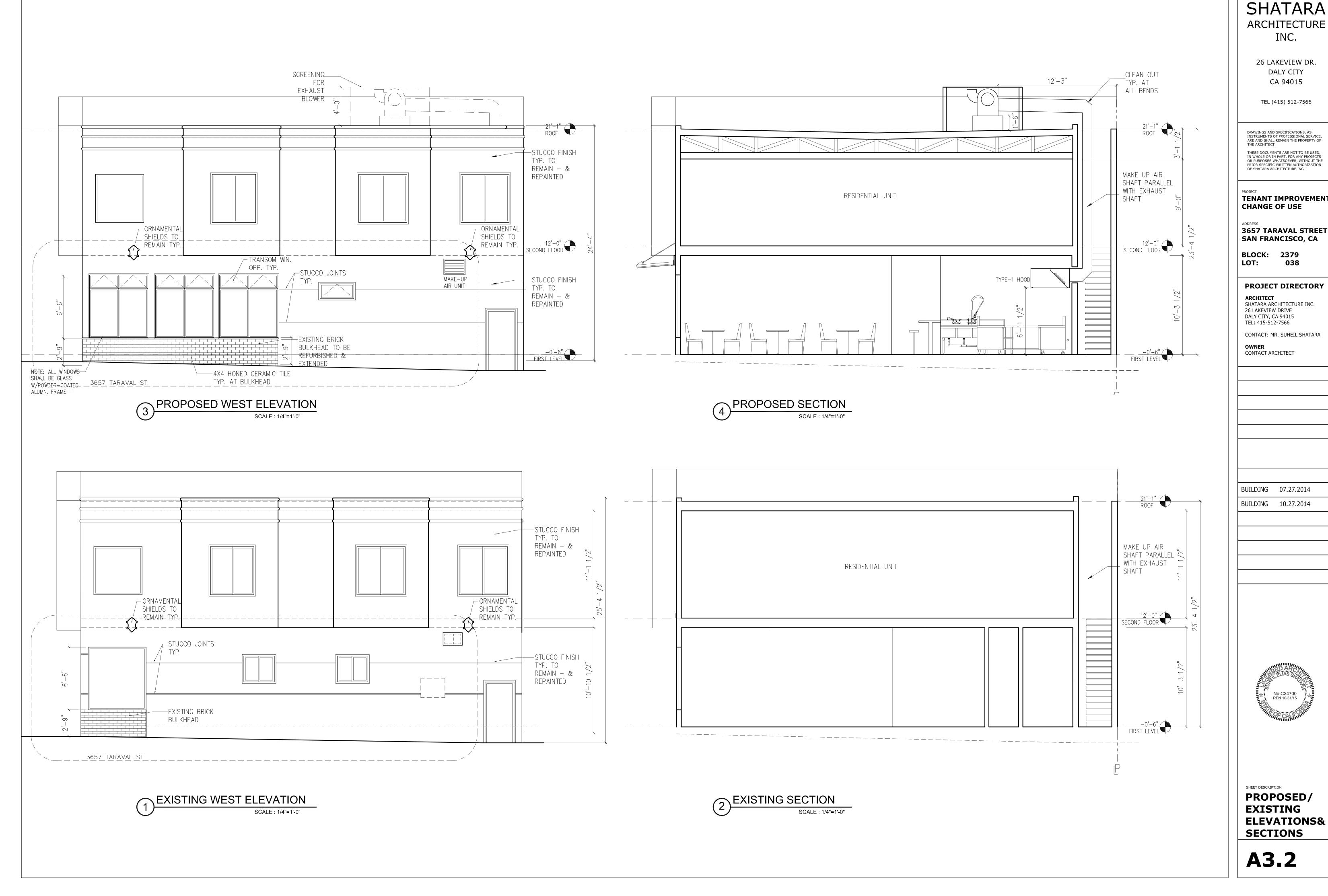


A2.2



EXISTING NORTH ELEVATION SCALE : 1/4"=1'-0"

SHATARA ARCHITECTURE INC.	
26 LAKEVIEW DR. DALY CITY CA 94015 TEL (415) 512-7566	
DRAWINGS AND SPECIFICATIONS, AS INSTRUMENTS OF PROFESSIONAL SERVICE, ARE AND SHALL REMAIN THE PROPERTY OF THE ARCHITECT. THESE DOCUMENTS ARE NOT TO BE USED, IN WHOLE OR IN PART, FOR ANY PROJECTS OR PURPOSES WHATSOEVER, WITHOUT THE PRIOR SPECIFIC WRITTEN AUTHORIZATION OF SHATARA ARCHITECTURE INC.	
PROJECT TENANT I MPROVEMENT CHANGE OF USE	
ADDRESS 3657 TARAVAL STREET SAN FRANCISCO, CA	
BLOCK: 2379 LOT: 038	
PROJECT DI RECTORY ARCHITECT SHATARA ARCHITECTURE INC. 26 LAKEVIEW DRIVE DALY CITY, CA 94015 TEL: 415-512-7566 CONTACT: MR. SUHEIL SHATARA	
OWNER CONTACT ARCHITECT	
	_
BUILDING 07.27.2014 BUILDING 10.27.2014	
BUILDING 10.27.2014	
No.C24700 REN 10/31/15	
SHEET DESCRIPTION PROPOSED/ EXISTING ELEVATIONS	
A3.1	



CA 94015 TEL (415) 512-7566 DRAWINGS AND SPECIFICATIONS, AS INSTRUMENTS OF PROFESSIONAL SERVICE, ARE AND SHALL REMAIN THE PROPERTY OF THE ARCHITECT. THESE DOCUMENTS ARE NOT TO BE USED, IN WHOLE OR IN PART, FOR ANY PROJECTS OR PURPOSES WHATSOEVER, WITHOUT THE PRIOR SPECIFIC WRITTEN AUTHORIZATION OF SHATARA ARCHITECTURE INC PROJECT **TENANT IMPROVEMENT** CHANGE OF USE ADDRESS 3657 TARAVAL STREET SAN FRANCISCO, CA BLOCK: 2379 LOT: 038 **PROJECT DIRECTORY** ARCHITECT SHATARA ARCHITECTURE INC. 26 LAKEVIEW DRIVE DALY CITY, CA 94015 TEL: 415-512-7566 CONTACT: MR. SUHEIL SHATARA OWNER CONTACT ARCHITECT BUILDING 07.27.2014 BUILDING 10.27.2014

ARCHITECTURE

INC.

26 LAKEVIEW DR. DALY CITY



SHEET DESCRIPTION PROPOSED/ EXISTING **ELEVATIONS&** SECTIONS

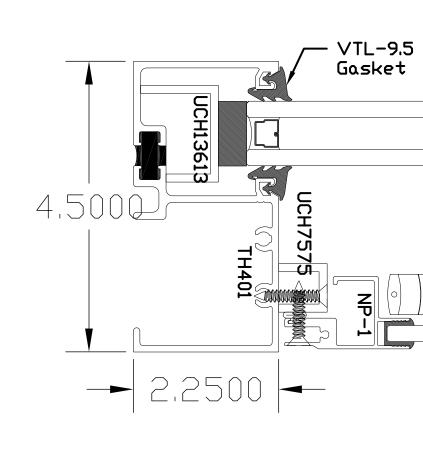
A3.2



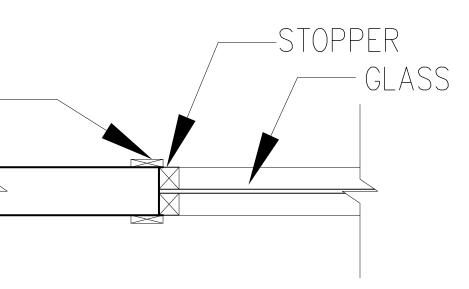
SHATARA ARCHITECTURE INC.
26 LAKEVIEW DR. DALY CITY CA 94015
TEL (415) 512-7566
DRAWINGS AND SPECIFICATIONS, AS INSTRUMENTS OF PROFESSIONAL SERVICE, ARE AND SHALL REMAIN THE PROPERTY OF THE ARCHITECT. THESE DOCUMENTS ARE NOT TO BE USED,
IN WHOLE OR IN PART, FOR ANY PROJECTS OR PURPOSES WHATSOEVER, WITHOUT THE PRIOR SPECIFIC WRITTEN AUTHORIZATION OF SHATARA ARCHITECTURE INC,
PROJECT TENANT IMPROVEMENT CHANGE OF USE
ADDRESS 3657 TARAVAL STREET SAN FRANCISCO, CA
BLOCK: 2379 LOT: 038
PROJECT DI RECTORY ARCHITECT SHATARA ARCHITECTURE INC. 26 LAKEVIEW DRIVE
DALY CITY, CA 94015 TEL: 415-512-7566 CONTACT: MR. SUHEIL SHATARA
OWNER CONTACT ARCHITECT
BUILDING 07.27.2014
BUILDING 10.27.2014
No.C24700 REN 10/31/15
SHEET DESCRIPTION PROPOSED/ EXISTING ELEVATIONS& SECTIONS
A3.3

WINDOW DETAIL SCHEDULE - EXISTING											
WINDOW #	AMOUNT	LEVEL	TYPE	WIDTH	HEIGHT	SILL HEIGHT (VARIES – SEE ELEVATIONS)	FIRE RATED	MATERIAL	COMMENTS		
W1	1	1	FIXED	77″	78″	30″		GLASS W/W.FRAME			
W2	1	1	FIXED	42″	78″	30″		GLASS W/W.FRAME			
₩3	1	1	FIXED	125″	78″	30″		GLASS W/W.FRAME			
W 4	1	1	FIXED	72″	78″	30″		GLASS W/W.FRAME			
W5	2	1	SLIDING	38″	32″	62″		GLASS W/W.FRAME			
W6	3	1	FIXED	24″	48″	36″		GLASS W/W.FRAME			
W7	1	1	FIXED	42″	18″	36″		GLASS W/W.FRAME	WINDOW ABOVE Main door		

WINDOW DETAIL SCHEDULE - PROPOSED											
WINDOW #	AMOUNT	LEVEL	TYPE	WIDTH	HEIGHT	SILL HEIGHT (VARIES – SEE ELEVATIONS)	FIRE RATED	MATERIAL	COMMENTS		
W1	5	1	FIXED	42″	60″	21″		GLASS W/ALUM FRAME			
W2	5	1	OPERABLE	42″	18″	82″		GLASS W/ALUM FRAME			
W3	6	1	FIXED	36″	60″	21″		GLASS W/ALUM FRAME			
W 4	6	1	OPERABLE	36″	18″	82″		GLASS W/ALUM FRAME			
W5	1	1	FIXED	42″	78″	21″		GLASS W/ALUM FRAME			
W6	2	1	FIXED	38″	60″	21″		GLASS W/ALUM FRAME			
W 7	2	1	OPERABLE	38″	18″	82″		GLASS W/ALUM FRAME			
W8	1	1	AWNING	42″	18″	70″		GLASS W/ALUM FRAME			
W9	1	1	CASEMENT	24″	48″	36″		GLASS W/ALUM FRAME			
W10	1	1	FIXED	42″	18″	36″		GLASS W/ALUM FRAME	EXISTING WINDOW Above main door		

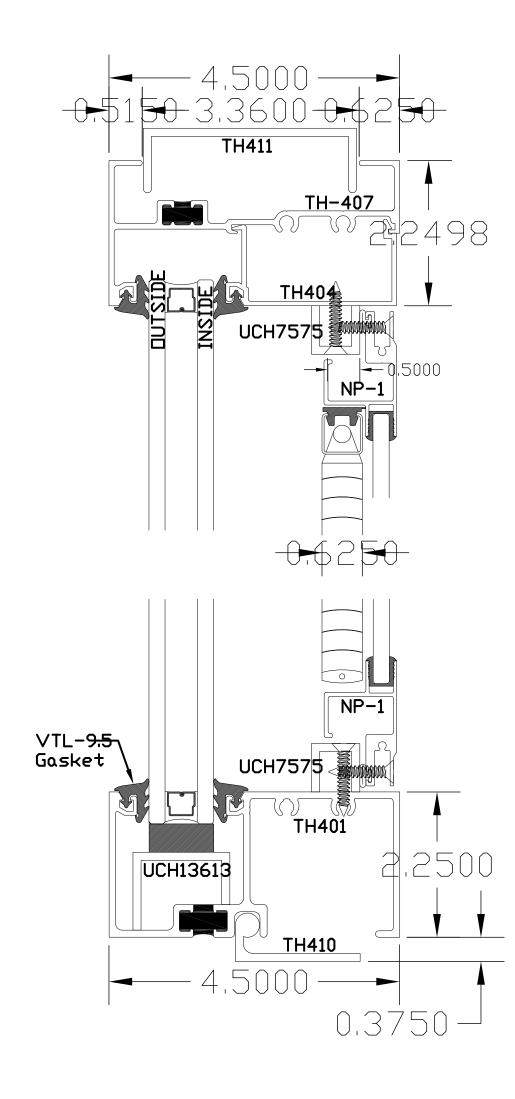


ARCADIA COMMERCIAL WINDOW DETAIL N.T.S.



TRIM

EXISTING WINDOW DETAIL



SHATARA ARCHITECTURE INC. 26 LAKEVIEW DR. DALY CITY CA 94015 TEL (415) 512-7566 DRAWINGS AND SPECIFICATIONS, AS INSTRUMENTS OF PROFESSIONAL SERVICE, ARE AND SHALL REMAIN THE PROPERTY OF THE ARCHITECT. THESE DOCUMENTS ARE NOT TO BE USED, IN WHOLE OR IN PART, FOR ANY PROJECTS OR PURPOSES WHATSOEVER, WITHOUT THE PRIOR SPECIFIC WRITTEN AUTHORIZATION OF SHATARA ARCHITECTURE INC

TENANT IMPROVEMENT CHANGE OF USE

ADDRESS 3657 TARAVAL STREET SAN FRANCISCO, CA

BLOCK: 2379 LOT:

PROJECT

038

PROJECT DIRECTORY

ARCHITECT SHATARA ARCHITECTURE INC. 26 LAKEVIEW DRIVE DALY CITY, CA 94015 TEL: 415-512-7566

CONTACT: MR. SUHEIL SHATARA

OWNER CONTACT ARCHITECT

BUILDING 07.27.2014 BUILDING 10.27.2014

No.C24700 REN 10/31/15

SHEET DESCRIPTION EXISTING/ PROPOSED WINDOW DETAILS

A4.1